

# MUSEUM OF NEW MEXICO

# OFFICE OF ARCHAEOLOGICAL STUDIES

# A Good Place to Hunt

Data Recovery and Site Stabilization at the La Vega Site (LA 9075), Cibola County, New Mexico

> BY STEPHEN C. LENTZ

WITH CONTRIBUTIONS BY GLENNA DEAN JOHN MONTGOMERY and KATHLEEN H. BOWMAN MOLLIE S. TOLL DOROTHY A. ZAMORA

> SUBMITTED BY YVONNE R. OAKES PRINCIPAL INVESTIGATOR

# ARCHAEOLOGY NOTES 304

SANTA FE

2004

NEW MEXICO

# ADMINISTRATIVE SUMMARY

Between July 10 and August 19, 2000, the Archaeological Site Stabilization and Preservation Project (ASSAPP), Office of Archaeological Studies (OAS), Museum of New Mexico, conducted a site-stabilization program at LA 9075 (the La Vega site), a large multicomponent site along NM 53 in Cibola County, New Mexico, on private lands and highway right-of-way.

Subsequent to shoulder construction and improvement by the NMSHTD along NM 53, additional cultural resources were exposed within the Museum's project area. The OAS/ASSAPP program identified five major areas within the highway right-of-way at LA 9075 where cultural resources were threatened by erosion. These areas were targeted for stabilization. In conjunction with the NMSHTD, District 6, the OAS conducted a data-recovery program on the affected areas before stabilizing the site.

NMSHTD Project No. TPE-7700 (14), CN 9163 MNM Project No. 41.596 (Archaeological Site Stabilization and Protection Project) CPRC Permit No. SE-159

Submitted in fulfillment of Joint Powers Agreement J0089-95 between the New Mexico State Highway and Transportation Department and the Office of Archaeological Studies, Museum of New Mexico.

# CONTENTS

Ad	Administrative Summary			
1.	Introduction	.1		
2.	Environment	.3		
3.	Previous Work			
4.	Cultural Overview         Paleoindian Period         Archaic Period         The Pueblo Period         The Historic Period	.7 .7 .8		
5.	Feature Descriptions	13		
6.	Ceramic Artifacts	37		
7.	Faunal Analysis	39		
8.	Lithic Analysis         Results         Discussion and Conclusions of Sullivan's 1987 Lithic Analysis         The Brown Collection         Comparison of Brown's and Sullivan's Lithic Data         OAS 2000 La Vega Project         The Speth Collection         Conclusions of the Lithic Analysis	41 51 51 51 52 56		
9.	La Vega Ground Stone by Dorothy A. Zamora Introduction Methods Artifact Descriptions Mano Size and Corn Dependency Conclusions	61 61 61 62		
10.	Test Results and Stabilization Program         Area 1         Area 2         Area 3         Area 4         Area 5         Erosion Control Measures	63 63 64 65 65		

<b>11. Summary and Conclusions</b>	
Settlement Patterns at La Vega: A Good Place to Hunt	
Conclusions	
References Cited	
Appendix 1. Flotation Analysis	
Appendix 2. X-Ray Fluorescence and Obsidian Analysis	
Appendix 3. Pollen Analysis	
Appendix 4. Artifact Illustrations	
Appendix 5. Radiocarbon Dates	

# FIGURES

1.	Project vicinity map	2
2.	LA 9075 site map	4, 15
3.	Overview of La Vega with view of Datum A, looking west from NM 53	16
4.	Location of Sullivans's 1987 features	17
5.	Plan of Feature 11	18
6.	Plan of Feature 16	19
7.	Plan of Feature 17	20
8.	Plan of Feature 18	21
9.	Plans and profiles of Features 19a1 (West Pit), 19a2 (East Pit), and 19a3	22
10.	Plan and profile of Feature 19b	23
	Plan and profile of Feature 19c	
12.	Plan of Features 19d1 and 19d2	24
13.	Plan and profile of Feature 19e	24
	Plans and profiles of Features 19f and 19g	
	Plan and profile of Feature 25	
16.	Plan of Feature 31; profile of pit in Feature 31	27
17.	Plan of Pueblo Dully	28
18.	View of Pueblo Dully, looking south	29
	Plan of Pueblo Zamora	
20.	Plan of Casa Estebaño	30
21.	View of Casa Estebaño, looking north	21
22.	Plan of Pueblo Félipé	22
	View of Pueblo Félipé, looking west	
	View of fieldhouse associated with Pueblo Félipé, looking west	
25.	Archaic base camp with hunting component	34
	Hearth or roasting pit in Archaic base camp	
	Blind 1 in Archaic base camp	
28.	Blind 2 in Archaic base camp	36
29.	Biface reduction area in Archaic base camp	36

30.	Bar graph of debitage edge angles	44
31.	Projectile point material types from Sullivan's excavation	50
32.	Projectile points from Sullivan's excavations	50
33.	Projectile point sequence from the La Vega site	52
34.	Projectile points from the Brown collection	53
	Channel flakes from the Brown collection	
36.	Folsom point broken in manufacture (from the Brown collection)	55
37.	Chronological distribution of projectile points by material type (Sullivan and Brown)	55
38.	View of San Andres chert quarry, looking northeast to Mt. Taylor	57
39.	Material types through time for all projectile points from La Vega.	57
	Profile of Excavation Unit 1	
	Profile of Excavation Unit 2	
	Profile of Excavation Unit 3	
	Profile of Excavation Unit 4	
	Profile of Excavation Unit 5	
	Profile of Excavation Unit 6	
	Profile of Excavation Unit 7	
47.	Profile of Excavation Unit 8	66
48.	Site stabilization at La Vega	67
49.	Structure of hunting system at La Vega	73
50.	View from quarry of plain past Datum A, looking northeast to Mt. Taylor	75
51.	Petroglyphs associated with Pueblo II occupation of La Vega	76

# TABLES

1.	The Cebolleta Mesa ceramic cultural sequence
2.	Significant dates in Pueblo-Spaniard relations
3.	Summary of Feature 19 data
4.	Ceramic types and proveniences from La Vega (Sullivan 1987)
5.	Ceramic types and proveniences from La Vega (OAS 2000)
6.	Summary of La Vega faunal analysis
7.	Lithic Artifacts for Sullivan Excavations, Speth's Collection, OAS Stabilization,
	and Brown Collection
8.	Distribution of facially retouched tools, cores, cobble tools, large angular debris
	by collection/test loci
9.	Type of edge damage to debitage
10.	Edge angles on informal tool flakes
11.	Summary of edge angles
12.	Cross-tabulation of cortex and debitage types
13.	Facially retouched artifacts recovered during Sullivan's project
14.	Projectile points from the Brown collection
15.	Projectile points from the Brown and Sullivan collections combined
16.	All lithic artifacts recovered during the OAS 200 project
17.	Ground stone artifacts from La Vega

## INTRODUCTION

The Environmental Section of the New Mexico State Highway and Transportation Department (NMSHTD) authorized the Archaeological Site Protection and Preservation Project (ASSAPP), Office of Archaeological Studies (OAS), Museum of New Mexico, to conduct a data-recovery and site-stabilization program at LA 9075 (the La Vega site) on NM 53 in Cibola County, NM, on private lands and NMSHTD easement (Fig. 1 and Appendix 6).

Work was performed in compliance with Section 106 of the National Historic Preservation Act (36 CFR 800), Executive Order 11593 (1972), and the National Environmental Policy Act of 1969 (91 Stat 852). LA 9075 is not listed on the *State Register of Cultural Properties* or the *National Register of Historic Places*, but may be eligible for inclusion in both of these lists on the basis of criterion D (34 CFR 60.4).

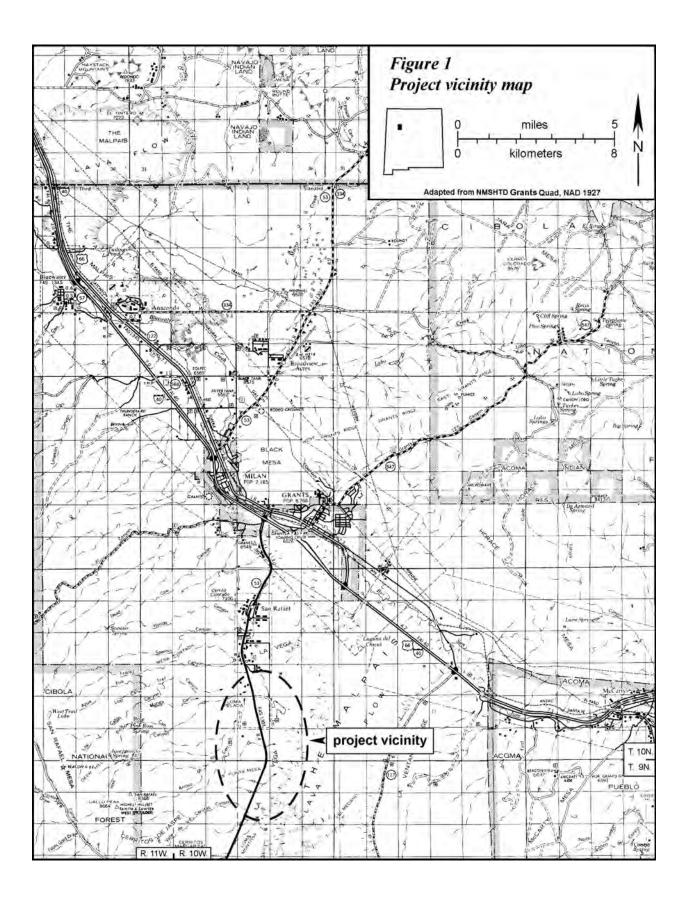
Funding for this project was provided through the Enhancement Program of the Intermodal Surface Transportation Efficiency Act of 1991 (NMSHTD Contract J00089; Project No. TPE-7700(14); MNM Project No. 41.596). Properties have been included in the ASSAPP based on recommendations from NMSHTD staff, land management agencies, and the public. Each property has been visited to determine if it qualifies for protection under applicable state or federal laws, and to determine whether any factors affecting preservation are within the control and responsibility of the NMSHTD. The ASSAPP is intended to deal with sites that pose ongoing problems and which are not part of planned construction or improvement projects. Treatment of cultural properties that are part of planned construction projects are coordinated through the normal NMSHTD environmental evaluation procedures.

LA 9075 underwent a program of data recovery in 1986 by the Research Section of the Laboratory of

Anthropology, Museum of New Mexico, under the direction of Richard B. Sullivan. Sullivan's work was performed under contract with the NMSHTD (Project No. SP-ETS-1301(202) F00490).

On July 7, 1996, Dean Wilson of the OAS reported abundant cultural materials remaining within the rightof-way. The site was revisited by Stephen Lentz and John Ware of the OAS/ASSAPP on September 9, 1997. On July 1, 1999, Dorothy Zamora and Stephen C. Lentz, under the State of New Mexico Blanket Permit (Annual Survey Permit No. 99-027), conducted 35 auger tests within the right-of-way to determine the extent of subsurface deposition (NMCRIS No. 55173). It was concluded that cultural deposition did in fact exist up to 1.5 m below ground surface. On July 15, 1999, the OAS returned to transit-map the site and identify sensitive areas that had not been investigated. On December 1, 1999, Yvonne Oakes (principal investigator) and Stephen Lentz (project director) identified specific areas within the right-of-way in which cultural materials were destabilized through erosion. This report presents the results of that data recovery plan, the stabilization measures taken, and synthesizes data from past projects at LA 9075.

The Endangered Sites data recovery and stabilization project took place between July 10 and August 19, 2000, and is documented in this report. The crew consisted of Phil Alldritt and Dorothy Zamora (to whom I am indebted for their help in deciphering, organizing and presenting the lithic artifact data), and Stephen Lentz. My thanks to Jeff Boyer and to Richard Sullivan for their impressions of a site that has long since faded from normal human memory. I would also like to extend my appreciation to Yvonne Oakes and Pete Brown for their trenchant editing, and to Rob Turner for his fine graphics. —*SCL* 



#### **CHAPTER 2**

## ENVIRONMENT

LA 9075 (the La Vega site) lies on a slightly sloping plain dominated by desert scrub. Lying to the north, east, and south of the project area is a sandstone/conglomerate outcrop rising 27 m (89 feet) above the road. Plant species found on this outcrop include one-seed juniper, some piñon, scrub oak, and various understory species. To the east is flat grassland known locally as La Vega (Spanish for pasture or meadow), which ranges from 1500 to 3700 m (5000 to 12,000 feet) wide in the site area, and is bordered to the east by malpais (recent vesicular basalt flow). Outside the right-of-way, west, southwest, and north of the site are limestone outcrops of the San Andres formation that contain nodules of Fingerprint chert. Numerous chert quarries in the outcrops indicate that this area is the primary source of the lithic raw material found at the site.

The project site is located in a physically and topographically diverse area called the Acoma culture province. As defined by Dittert (1959), the province is surrounded by Mt. Taylor to the north, the North Plains to the south, the Zuni Mountains to the west, and the Rio Puerco to the east. Cebolleta Mesa lies at the southeast boundary of the Colorado Plateau. The project area is characterized by two distinct geologic features: the McCarthy's lava flow to the west, and the Jurassic sandstone cliffs to the east. The McCarty's basalt is a relatively young flow (late Pleistocene). The source of this extrusion is a small lava cone 32 to 40 km (20 to 25 miles) southwest of Interstate 40; the lava flows northeast to the San Jose Valley, and eastward down a broad valley. The Malpais region was created by the lava flowing from this same source, southwestward for 9.7 km (6 miles) (Nichols 1946).

Cebolleta Mesa is more than 2,590 m (8,500 feet) above sea level and capped with a basaltic lava that extruded during the Ortiz geological period. Erosion has carved out this mesa from the original Ortiz surface, exposing strata that include the Mesaverde formation (just under the basalt cap) to the Mancos formation, Dakotas sandstone, Morrison formation, Todilto limestone, Wingate sandstone, and Chinle formation (Dittert 1959).

In general, the soils of the area can be classified in the Rockland-Travessilla association. These soils are widely distributed between the lava beds and the Rio Puerco. Both soil types occur on steep slopes on the sides of mesas or rolling upland areas and mesa tops. Rockland soils are shallow and rocky with small pockets of moderately deep to deep deposits on the escarpments in flatter areas (Maker et al. 1974). Travessilla soils are characterized by a fine sandy loam or stony fine sandy loam underlain by sandstone. The Penistaja, a deep, well-drained soil found in this association, occurs on the crests and side slopes of upland ridges and on alluvial fans. Small areas of unclassified alluvial soils also feature in the Rockland-Travessilla association. These deep alluvial soils occupy nearly level to gently sloping landscapes in narrow valley bottoms (Maker et al. 1974).

Soils in an area along the southern one-third of the McCarty's lava flow can be classified in the Lohmiller-San Mateo association. This association is located primarily in valley bottoms and on the floodplains and terraces along intermittent drainages. These gently sloping soils form in alluvium and derive from sedimentary formation. Today, plots of land in the Lohmiller-San Mateo association are under irrigation in the vicinity of Acoma, Laguna, and Cebolleta.

The project area characteristically falls within a semiarid climate; annual precipitation received in the general area is 12 to 17 inches (30 to 43 cm), but may be greater due to the orographic effect of Cebolleta Mesa, which lies in the path of major storms coming from the southwest or northeast (Beal 1976). Modern records for the area show a peak in moisture during July, August, and September. Nearly half of the average precipitation falls during this time as the result of brief thunderstorms. The rest of the annual precipitation falls from May to October, the warmer months of the year (Maker et al. 1974). The annual frost-free season for the project area fluctuates between 114 and 175 days, depending on the elevation and side of the mesa. Air temperature exhibits few extremes; afternoon solar radiation causes maximum temperatures to be higher on the west and south flanks of the mesa slopes (Tuan et al. 1973). The average temperature ranges between 33 degrees F (1 degree C) in January to 82 degrees F (28 degrees C) in July.

Vegetation in the project area is typical of the upper division of the Upper Sonoran Zone. The open valley bottom region (the lower division of the zone) is scattered with grasses, cacti, yucca, and low desert shrubs; vegetation in the upper division is piñon-juniper (Dittert 1959). The vegetation observed in the project area

includes juniper, piñon, cholla, saltbrush, snakeweed, chamisa, blue grama grass, Indian rice grass, and various composite grasses.

## PREVIOUS WORK

In 1882, A. F. Bandelier visited the study area. As part of his reconnaissance from McCarty to Zuni, in particular the Las Ventanas and Cebolleta canyons adjacent to the project area, he described large prehistoric sites along the edge of the Malpais. In 1913, Cebolleta Canyon was investigated by F. W. Hodge and J. L. Nusbaum, who conducted a small survey and performed minimal excavations. About the same time, N. C. Nelson was in the Los Pilares area, where he made a series of sherd collections used by Spier in his Zuni chronological studies. Between Nelson's visit in the early 1900s and 1948, when Dittert and Ruppé started their work in the Acoma and Cebolleta regions, archaeological work in the area was limited to surveys by Mera and Stubbs, and excavations of a few rooms by Simmons (Dittert 1959).

The first known investigation of LA 9075 was by Victor B. Brown, a local collector who reported the site to Stewart Peckham of the Museum of New Mexico. Peckham subsequently visited and recorded the site in 1969. Brown's collection (excluding the complete projectile points) was loaned to Peckham for analysis. The site was later tested by John Speth (Sullivan 1987:5) of the University of Michigan, who collected the surface assemblage from the Paleoindian component of the site and turned the collection over to the Museum of New Mexico in Santa Fe. Speth also reported that, in subsurface testing of the Paleoindian component, cultural remains were limited to 5 to 10 cm below the modern ground surface.

A site-file search at the Archeological Records Management Section (ARMS) revealed that extensive archaeological work has been conducted in and around the project area since the late 1970s. Large projects in the area have been conducted by Beal (1976), Broster (1982), Groody (1982, 1987), Clifton (1982, 1984), Amsden (1989), and Doleman (1990). The interested reader is referred to these reports for a more comprehensive discussion of the archaeology of the area.

The original State of New Mexico Archaeological Sites Inventory Form (1969) records the site size as 150 by 150 m. Multiple components were also recorded. Among the diagnostic artifacts recorded are Folsom points, Archaic Pinto-like points (Oshara Tradition, Bajada, and San Jose phases), Archaic Lobo points, Archaic Oshara Tradition points, Pueblo points, drills, gravers, microblades, bifaces, numerous flake tools, basin metates, and one-hand manos.

LA 9075 underwent a program of data recovery in 1986 by the Research Section, Laboratory of Anthropology, Museum of New Mexico, under the direction of Richard B. Sullivan. The results of that project are included in this report. On July 7, 1996, Dean Wilson of the OAS reported that abundant cultural materials were still present within the right-of-way. The site was revisited by Stephen Lentz and John Ware of the OAS/ASSAPP on September 9, 1997. On July 1, 1999, Dorothy Zamora and Stephen C. Lentz conducted 35 auger tests within the right-of-way to determine the extent of subsurface deposition (NMCRIS No. 55173). It was concluded that cultural deposition did in fact exist up to 1.5 m below ground surface. On December 1, 1999, Yvonne Oakes (principal investigator) and Stephen Lentz (project director) identified specific areas within the right-of-way in which cultural materials had been destabilized by erosion. On July 15, 1999, the OAS returned to transit-map the site and identify sensitive areas that had not been investigated.

#### TRADITIONAL CULTURAL PROPERTIES CONSULTATION

On June 17, 1999, revised regulations (36 CFR 800) governing Section 106 were implemented. The revisions call for expanded requirements for tribal consultations and participation. The NMSHTD currently operates according to a substitution agreement between the Advisory Council on Historic Preservation and the New Mexico State Historic Preservation Officer under 36 CFR 800.7.

The OAS/ASSAPP project area is on private land and NMSHTD right-of-way; it is not on land managed by the Bureau of Indian Affairs or any Indian tribe, nation, or pueblo. In the capacity of "interested party," the OAS/ASSAPP contacted five Native American groups to determine if there were any TCP concerns: Acoma, Laguna, Hopi, and Zuni Pueblos, and the Navajo Nation. No concerns were expressed by any of these Native American groups, and the project was fielded on July 10, 2000.

## CULTURAL OVERVIEW

LA 9075 is a large multicomponent site dating between the Paleoindian period (9000 B.C.) and turn-of-the-century Euroamerican times.

#### PALEOINDIAN PERIOD

As reported by Peckham and Speth (Sullivan 1987:7), a large Folsom component was present at LA 9075. Most of the Folsom period surface assemblage remaining after Brown's collection was recovered during Speth's field testing and given to the Museum of New Mexico for curation. Peckham also received a large collection of fragmentary Folsom points and associated artifacts from a local collector. Paleoindian materials were also recovered within the NMSHTD right-of-way during Sullivan's (1987) project.

Three major subdivisions of Paleoindian adaptation have been proposed, based primarily on the presence of diagnostic projectile point types: Clovis (10,000 to 9000 B.C.), Folsom (9000 to 8000 B.C.), and the terminal Paleoindian phase, which incorporates a number of distinctive technological traditions, including the Agate Basin (8300 to 8000 B.C.) and the Cody Complexes (6600 to 6000 B.C.) (Irwin-Williams and Haynes 1970; Judge 1973).

The recovery of Paleoindian artifacts in association with extinct forms of post-Pleistocene megafauna initially led to the conclusion that Paleoindian groups subsisted primarily on big-game hunting. In the study area, Folsom period occupations occurred during a time of decreased relative moisture; consequently, sites are close to major water resources. Irwin-Williams and Haynes (1970) suggest that, from Folsom times onward, late Paleoindian adaptive strategies centered on bison ecology, which involved bands of hunters following small, seasonally migrating herds.

While it is true that Clovis and Folsom materials have been found in association with extinct species of mammoth and bison, it is also believed that wild plants and small game animals formed an important component of the resource base. Few of these items, however, have been documented in the archaeological record. This has led to the hypothesis that there may have been a return to a more generalized hunting strategy during post-Folsom and terminal Paleoindian times, as evidenced by the use of less specialized projectile points (Tainter and Gillio 1980; Cordell 1984; Judge 1973, 1974, 1979).

#### ARCHAIC PERIOD

The extent of the Archaic component at LA 9075 is not known, but at least a portion of the original Archaic cultural material is extant. During Sullivan's (1987) project, Archaic materials (including projectile points) were found in association with features within the NMSHTD right-of-way.

The Archaic component at LA 9075 consists of artifacts associated with the northern Oshara Tradition, specifically the Jay, Bajada, San Jose, and Armijo phases (Irwin-Williams 1973). The Oshara tradition was defined on the basis of excavation and survey carried out in the Arroyo Cuervo area of north-central New Mexico. Many sites of this tradition are found in areas of northwest and north-central New Mexico, south-central Colorado, and southeast Utah. The following is a brief summary of Archaic phases believed to be represented within the right-of-way, as derived from Irwin-Williams (1973) and Tainter and Gillio (1980).

#### Jay Phase

The Jay phase (5500 to 4800 B.C.) corresponds with a period of decreased effective moisture occurring at the end of the Pleistocene. Sites typically consist of small base camps and isolated quarrying and hunting locales. The majority of the sites of this phase are situated in sheet sand deposits on cliff tops, in canyon head complexes, near playas, and on low sloping mesas. Excluding the Arroyo Cuervo region, two types of Jay phase sites have been found: hunting camps, and quarry-workshops near basalt outcrops. The Jay phase tool kit includes relatively large projectile points with small shoulders, usually made from basalt, and well-made bifacial knives and side scrapers. Milling equipment is absent.

#### Bajada Phase

The Bajada phase (4800 to 3000 B.C.) saw decreased effective moisture, and a slightly higher population. Settlement patterns are similar to the preceding Jay phase: sites occur in sheet sand atop cliffs, in canyon head complexes, on low sloping mesas, and near ephemeral ponds. Site types include base camps, foraging camps (usually within 8 km, or 5 miles, of a base camp), quarries, and isolated hunting sites. The Bajada tool kit includes projectile points that are slightly shouldered, and basally thinned with basal indentations. The kit also includes rare bifacial knives, large chopping tools, and flaked side scrapers.

#### San Jose Phase

The San Jose phase (3000 to 1800 B.C.) saw increased effective moisture, and is characterized by a settlement pattern similar to that of the Bajada phase: an increase in the number of sites, temporary structures, and large earth ovens filled with fire-cracked rock. Site types include base camps (more extensive than in the Bajada phase), specialized hunting sites, foraging sites, and quarries. The San Jose tool kit includes projectile points similar to those of the Bajada period but with marked serration. Shallow basin grinding slabs and simple cobble manos indicate an increase in the utilization of seeds and nuts (possibly related to a population increase). Also included in the tool kit are side scrapers, heavy choppers, and an occasional biface.

#### Armijo Phase

The Armijo phase (1800 to 800 B.C.) is characterized by a settlement pattern similar to those of preceding phases. There is also evidence of seasonal patterns of population aggregation, and of limited cultivation of maize near canyon head springs. Effective moisture fluctuates during this period; the overall amount is generally less than in the San Jose phase. Site types generally follow those of the preceding phases. The tool kit includes projectile points similar to the serrated San Jose style, but with the addition of short expanding stems (early variety) or side notching, with concave or straight bases. Other artifacts include small bifaces, flake scrapers, drills, and choppers.

#### En Medio Phase

The En Medio phase (800 B.C. to A.D. 400) marks the end of the Archaic sequence, and is usually viewed as a

local manifestation of Basketmaker II. It is characterized by a full range of residential aggregations, shallow pit structures and above-ground structures, extended base camps, and logistical and special use sites. An increased reliance on cultigens appears to characterize the final stages. A distinctive, palmate shaped, cornernotched projectile point occurs as isolated occurrences and on sites.

#### THE PUEBLO PERIOD

The first important chronological framework for the Pueblo sequence of the Southwest was developed by Alfred V. Kidder (1927). It was expected to be useful for the entire Southwest as it was then understood archaeologically, but eventually it was agreed that it was applicable only to the Anasazi culture, particularly as it occurred along the San Juan drainage. The Pecos Classification was a simple division of the total span of the Anasazi culture into temporal units based primarily on architecture and pottery, since tree-ring dating had not yet been developed.

The following time periods were defined by Kidder (1927): Basketmaker II (A.D. 1 to 500) was agricultural, aceramic, and atlatl-using. Basketmaker III (A.D. 500 to 700) was characterized by pit-structure construction, pottery making (plain and decorated), and the introduction of the bow and arrow in the later stages. Pueblo I (A.D. 700 to 900) was marked by vessel neck corrugation, cranial deformation, and above-ground rectilinear masonry pueblos. In Pueblo II (A.D. 900 to 1100) there was widespread geographical population dispersal into small villages, and wide use of corrugated pottery. Pueblo III (A.D. 1100 to 1300) saw the development and elaboration of material culture, intensive local specialization, and the growth of large communities. During Pueblo IV (A.D. 1300 to 1400), there was a general contraction of occupied areas, and the gradual disappearance of corrugated wares. Finally, during Pueblo V (A.D. 1400 to 1600) the entire prehistoric system was irrevocably altered by the arrival of Spanish colonizers.

In the late 1940s and early 1950s, Alfred Dittert and Reynold Ruppé established a local prehistoric cultural and temporal sequence for the Cebolleta Mesa region. The project area is on the western fringe of this area, paralleling the McCarty's Lava flow, which makes up the northwestern boundary of the region. For heuristic purposes, LA 9075 is included in this cultural classification rather than in the Cibolan tradition, although the site may lay on the boundary of both culture groups, and, therefore, belong to a "frontier" area. It is likely that more research is needed before LA 9075 can be classified with certainty as belonging in either of these temporal schemes. The site does, however, fall within the geographical boundaries of the Acoma Area as defined by Dittert (1959). Moreover, at least two of the Pueblo structures at LA 9075 fall within Dittert and Ruppé's classification of Red Mesa phase sites; that is, a linear masonry roomblock situated on a low bench at the side of a canyon with Socorro Black-on-white pottery.

To summarize, Dittert (1959) and Ruppé (1953) developed a framework of eight ceramic groups and corresponding phases. Table 1 shows the Cebolleta Mesa ceramic cultural sequence and its relationship to Kidder's Pueblo Classification.

#### White Mound Phase (A.D. 700 to 800)

White Mound phase sites are found in all topographic situations, but primarily on low benches that border drainages in the upper ends of canyons, on the south-west-facing slopes of large mesas, and in higher sand hills (Dittert 1959:523). Architecturally, this phase was characterized by pithouses accompanied by small surface structures. White Mound Black-on-white and Lino Gray are the dominant local ceramic types.

#### Kiatuthlanna Phase (A.D. 800 to 870)

Sites of the Kiatuthlanna phase are on secondary benches, mesa tops, and on the sandy slopes of tributary drainages. Some shelters were built against low cliffs in these tributaries. Pithouses were the dominant architectural form in the earlier period. Later, jacal surface structures came to be used more frequently, with crescentic structures built in a crescentic plan. Coursed masonry sandstone was used as foundations. Kiatuthlanna Black-on-white is the dominant pottery type, with Kana'a Gray and intrusive brown wares.

#### Red Mesa Phase (A.D. 870 to 950)

During the red Mesa phase, site locations concentrate on points above where the main canyons constrict. The typical settlement pattern is for sites to be situated on a low knoll or bench along the eastern or southern sides of a canyon. Other small units continue to be built against low cliffs in small, tributary canyons.

Dwellings were built of jacal walls with sandstone slab facings, or of other temporary materials. Later in the period, full-height walls of masonry blocks were built. Village form ranged from straight rows of rooms, sometimes two tiers deep, to L-shaped, to crescentic.

Table 1. The Cebolleta Mesa ceramic cultural sequence.

Cultural Phase	Dates (A.D.)	Pecos Classification
White Mound	700-800	Basketmaker III
Kiatuthlanna	800-870	Pueblo I
Red Mesa	870-950	early Pueblo II
Cebolleta	950-1100	Pueblo II
Pilares	1100-1200	Pueblo III
Kowina	1200-1400	Pueblo III to Pueblo IV
Cubero	1400-1600	late Pueblo IV
Acoma	1600-present	Pueblo V
Acoma	1600-present	Pueblo V

Source: Dittert 1959; Ruppé 1953.

Ruppé (1953:117) sees this architectural variability as evidence of site unit intrusion, probably from immigrant Mogollon groups.

The dominant pottery type for this period is Red Mesa Black-on-white, Socorro Black-on-white, Kana'a Gray, and Exuberant Corrugated.

#### Cebolleta Phase (A.D. 950 to 1100)

This period saw settlement of upland mountain meadows, flat-topped mesas, and canyon mouths. Architecturally, many sites consist of blocks of contiguous rooms with consistent north-south alignment. Plazas and kivas are generally on the east side. D-shaped rows of rooms are oriented to the north or east. Jacal structures are still used. Ruppé (1953: 120-126) believes that the Cebolleta phase witnessed considerable Mogollon intrusion, based on the occurrence of brown wares. Cebolleta Black-on-white is the dominant pottery type, with some Socorro Black-on-white and intrusive Mogollon and Cibolan wares.

#### Pilares Phase (A.D. 1100 to 1200)

During the Pilares phase, sites tend to shift from higher topographic situations to the mouths of canyons or to the eastern edge of the Northern Plains, with access to arable land. Towards the end of the phase, there was a settlement shift to flat-topped mesas. There is a marked decrease in the number of intrusive ceramic types, which suggests a de-emphasis on external trade relations, or demographic saturation.

Cebolleta Black-on-white, Tularosa Black-onwhite, Socorro Black-on-white, St. Johns Polychrome, Pilares Banded, and Los Lunas Smudged characterize the ceramic assemblage from this period.

Table 2. Significant dates in Pueblo-Spaniard relations.

1535	Cabeza de Vaca learns of Rio Grande pueblos.		
1540-1542	Coronado expedition into New Mexico.		
1581	Chamuscado-Rodríguez expedition.		
1582	Espejo expedition.		
1598 Oñate's colony of San Gabriel founded at S Juan Pueblo.			
1600	Siege of Acoma.		
1610	Pedro de Peralta moves capital to Santa Fe.		
1630	Father Benavides reports on conditions among the Pueblos.		
1680	Pueblo Revolt.		
1681-1682	Otermín's attempted reconquest; burns all pueblos south of Cochiti.		
1692	Vargas's Reconquest.		
1696	Second revolt of the Pueblos.		

#### Kowina Phase (A.D. 1200-1400)

The Kowina phase was a period of major cultural change, as indicated by the increase of large sites situated on flat-topped mesas and in upper wooded areas. The lowlands appear to have been exploited only seasonally. The beginning of the Kowina phase is marked by population aggregation into large villages of up to 300 rooms. Great kivas are present during this period. Except for the seasonal sites, the Cebolleta Mesa appears to have been abandoned at this time. Concomitantly, the areas around Acoma and the Rio San Jose show sudden increases in population. Populations from the San Juan Basin, indicated by the presence of Mesa Verde Black-on-white pottery, may have also entered the area.

The dominant pottery types for the Kowina phase are Acoma and Tularosa varieties of Tularosa Black-onwhite, Kowina Black-on-white, Kowina Indented, St. John's Polychrome, North Plains Black-on-red, North Plains Polychrome, Kowina Black-on-red and Polychrome, Pilares types, Pinnawa and Wallace polychromes, and a host of types form the western Mogollon highlands.

#### Cubero Phase (A.D. 1400 to 1600)

The major settlement at this time was Acoma Pueblo. Small shelters were built against the low cliffs along the Rio San Jose. Some small settlements dating to this period have also been found overlooking confluences between the Rio San Jose and its tributaries.

The major pottery types for the Cubero phase were Pinnawa Glaze-on-white and Glaze-Polychrome, Kwakina Glaze-Polychrome, Acoma glaze wares, Northern Gray Corrugated, Kowina indented, indented brown wares, intrusive Matsaki Polychrome, and early Rio Grande glaze wares.

#### Acoma Phase (A.D. 1600 to Present)

Settlement during this phase continued at Acoma Pueblo, with the maintenance of agricultural centers along the Rio San Jose. The dominant ceramic types for the Acoma phase were Hawikuh Glaze-on-red and Glaze Polychrome, Ashiwi Polychrome, and modern Acoma Polychromes. Zuni, Tewa, Laguna and Dinetah types show up as intrusives.

Sites of on the *National Register of Historic Places* in the vicinity of NM 53 include Kowina phase Cienega Ruins (LA 425, LA 426), Cebolleta Ruin (LA 424; late Pilares-Kowina), Pueblo de los Muertos (LA 5536, PII-PIV), and Gigantes Ruin (LA 1551; PIII-PIV).

#### THE HISTORIC PERIOD

Native groups underwent numerous changes in lifestyle, social organization, and religion after the Spanish settlement of New Mexico (Table 2). The introduction of new crops and livestock contributed to major changes in subsistence, as did mission programs, which taught new industries (Simmons 1979:181). Incursions by Plains groups caused the abandonment of many pueblos, and constricted the region they occupied (Chavez 1979; Schroeder 1979). During the centuries following Spanish colonization, several factors contributed to a significant decrease in pueblo populations (Dozier 1970; Eggan 1979): new diseases against which Pueblo people had no natural defenses, intermarriage, conflict arising from the Pueblo Revolt of A.D. 1680-1692, and the abandonment of traditional lifestyles.

With the goals of missionization, territorial expansion, and mineral wealth, the colonizing expedition of Don Juan de Oñate arrived at San Juan Pueblo (Oke Owinge) on July 11, 1598, and proclaimed it the capital of the province. Soon, New Mexico was divided into seven missionary districts.

The earliest record of European contact with local Pueblo groups in the area is in the early 1580s (Brugge 1983:491). In January 1599, in retaliation for the death of Juan de Zaldivar (one of Oñate's two nephews), 70 of Oñate's men attacked Acoma Pueblo. After a three-day battle, the Spanish troops prevailed. In retribution, 500 Acoma prisoners over the age of 25 had one foot severed and were sentenced to twenty years of hard labor in the mines of Zacatecas, Mexico. The Acoma women were forced into prostitution, and the remaining population over 12 years of age was enslaved (Spicer 1962:157). It was during that time that Oñate inscribed his name on Inscription Rock at El Morro.

In 1676, a series of events began that ultimately led to the Pueblo Revolt of 1680. Santa Fe was besieged by an alliance of Pueblo forces, and on August 21, 1680, Governor Otermín was forced to surrender and evacuate the city (Hackett 1942:56-57). The Pueblos held firm to their independence for 12 years. Taking advantage of inter-Pueblo factionalism, the definitive reconquest was initiated in 1692 by Don Diego de Vargas (Dozier 1970:61; Simmons 1979:186).

With the signing of the Treaty of Cordova on August 24, 1821, Mexico secured its independence from Spain, and New Mexico became part of the Mexican nation. That year brought the opening of the Santa Fe Trail, and expanded trade networks brought new settlers and goods for industrial manufacture. By the Treaty of Cordova, all Indians residing in New Mexico were granted full Mexican citizenship (Jenkins and Schroeder 1974:34-37).

Following the short-lived Mexican period, General Stephen Kearny accepted the surrender of Acting Governor Juan Bautista Vigil y Alaríd. The U.S. flag was run up over the Palace of the Governors in Santa Fe on August 18, 1846. By the Treaty of Guadalupe Hidalgo, which ended the Mexican War, United States dominion was established in New Mexico. In 1850, New Mexico was officially made a territory of the United States. During the Territorial period, under United States laws, Pueblo Indians were tacitly afforded the same rights as all U.S. citizens.

It is possible that some of the historic features recorded at LA 9075 are historic Navajo in origin. There is no consensus as to the date of arrival of the early Athapaskans. However, it is likely that early Navajo groups were north of the Navajo Reservoir District as early as A.D. 1400, and became visible by the 1480s (Ron Towner, pers. comm., 2002). Opinions vary as to when the Navajos entered the study area, but the first mention of groups who were apparently Navajo indicates the assignment of missionaries to the region "with indigenous peoples." Following the destruction of Acoma in 1599, old captives from Acoma were placed with the Navajo (Brugge 1983). In 1748, attempts to relocate Navajos who had settled at the base of Mt. Taylor at a mission in Cebolleta were unsuccessful due to the failure of the church to deliver promised supplies (Tainter and Gillio 1980:131). The Navajos farmed and herded sheep in the project area both before and after the Bosque Redondo phase (1868 to 1880), although there were many conflicts between the Lagunas and the U.S. military forces. After the 1930s stock reductions, substantial numbers of Navajos settled in Grants, and they now rely on the Euroamerican economy for subsistence.

Historic foundations were recorded within the project limits. This rancho may have its origins in the turnof-the-century Hispanic pastoralist adaptations of the area. Since the introduction of sheep by Oñate's colonizing expedition, sheepherding has played an important role in the economy of the Hispanic people. In an effort to manage large herds, rich landowners (ricos) developed the partidario system, whereby sheep were lent to individual sheepherders, who undertook to return to the landowner an agreed number of lambs. Although this system potentially allowed individual sheepherders to start their own flocks and become independent, it usually led to perpetual debt and promoted an inequitable class system. After the reconquest (between 1692 and 1821), the Spanish government granted free title tracts of land to colonists to encourage resettlement of the New Mexico province. By 1696 northern New Mexico was reoccupied, and the Hispanic colonists lived on approximately 140 land grants. The pueblos were granted their own "Pueblo Leagues," but these were frequently encroached upon by the Spanish colonists, and later, Anglo-American settlers. Beginning in 1768, the Baca land grant was the primary Hispanic land grant in the area, although it was well known that the Baca family had encroached on land assigned to Laguna Pueblo. These lands were claimed by the Bacas until 1939 (Tainter and Gillio 1980:131).

The military post of Fort Cebolleta was established in 1850 and abandoned a year later, largely due to the desertion of its commanding officer. The first Fort Wingate was established in 1862 and abandoned in 1868. It was rebuilt at its current location as a munitions depot and a school. It is currently reverting from the Department of Defense to the Navajo Nation. The land on which LA 9075 is located is currently owned by the Mirabal family.

#### **CHAPTER 5**

# FEATURE DESCRIPTIONS

Most information on features excavated during the La Vega 1986 season is incomplete. OAS staff have tried, largely unsuccessfully, to reconstruct missing data files (apparently misplaced by previous investigators). For this reason, this report includes only the data that could be extrapolated from the field notes, which provided in most cases only fractional descriptions. An attempt has been made, however, to include as much as could be resurrected, along with some *ex post facto* interpretations. In the feature descriptions, words or sentences in brackets [thus] are taken verbatim from notes compiled by Sullivan or his field crew.

Features were originally called "loci." After close examination, these appear indistinguishable from what are commonly defined as archaeological features. These features were also located according to a north-south grid system.

Although specific areas are illustrated on the site map (Fig. 2; in addition, a site overview is shown in Fig. 3), the grid system could not be reconstructed with the available information. Although grid coordinates are given in the field notes as locational information, they are omitted because they could not be referenced back to the map. Figure 4 shows Sullivan's (1987) distribution of Features 1 through 34 within the NMSHTD right-of-way at LA 9075.

**Feature 1** (2 m by 7 m) consists of an area of firecracked ground stone, fire-cracked rock, lithic artifacts, and historic purple glass. Apparently, some excavations were performed, but no record exists.

**Feature 2** (0.5 m by 0.5 m) has fragmentary ground stone and fire-cracked rock; it was outside of the right-of-way and was not tested.

**Feature 3** consists of a small concentration of firecracked ground stone (1.0 m by 0.5 m) and lithic artifacts. An area measuring approximately 20 square meters was surface stripped (Level 1), and yielded approximately 50 flakes. Level 2 (no depth given) had [30-40 flakes].

**Feature 4** is an area of fire-cracked rock, lithics and historic trash measuring 2 m by 4 m. Level 1 had approximately 20 flakes per square meter, and Level 2 (no depth given) had [30-40 flakes per square meter].

Feature 5 is a concentration of fire-cracked rock and lithic artifacts in a 1-by-1-m area. There was an unspecified amount of flakes recovered from the surface (Level 1).

**Feature 6** is a mechanically disturbed charcoal-stained area about 50 cm in diameter. A [half-dozen flakes] were recovered from Level 1, and 10 or 12 flakes from Level 2 (no depths recorded). Apparently, this feature became a posthole of unknown temporal affiliation.

Features 7, 8 and 9 were combined (possibly after excavation); each consisted of areas of what seem like fire-cracked rock and some lithic artifacts contained within a 5-m radius. Seven levels were excavated. Data are scanty and no depths are reported. According to Sullivan's field notes, Level 1 contained [sandstone and limestone rocks, and some lithic artifacts], Level 2 [some flakes], Level 3 [gravel lenses with angular chert and calcified chert cores], and Levels 4-7 [lithics mixed with gravels].

Feature 10, consisting of a scatter of fire-cracked rock and lithic artifacts, was excavated in two levels. No dimensions are available. In the first level, there was some fire-cracked rock, abundant lithic debris, ground stone, and a possible hearth composed of three or four large cobbles and a piece of ground stone. At Level 2, it was discovered that the "possible" hearth was not a feature at all. The rocks had disappeared, as had the charcoal and artifacts. There were still [many lithic artifacts].

**Feature 11** is a concentration of obsidian flakes in a 3by-6 m area (Fig. 5). The artifact density is highest in the northern grids, and decreases towards the southern grids. It was excavated in three levels. A large metate was found at the base of Level 2 in the southern part of the feature. Several tools were present, including three Archaic points (one undetermined Archaic, one Bajada, one San Jose), a scraper, a graver, and a notched tool.

**Feature 12** consists of several pieces of fire-cracked rock in a 1-by-1-m area. Lithic artifacts are present. Two levels were excavated, and it was determined that the feature was surficial.

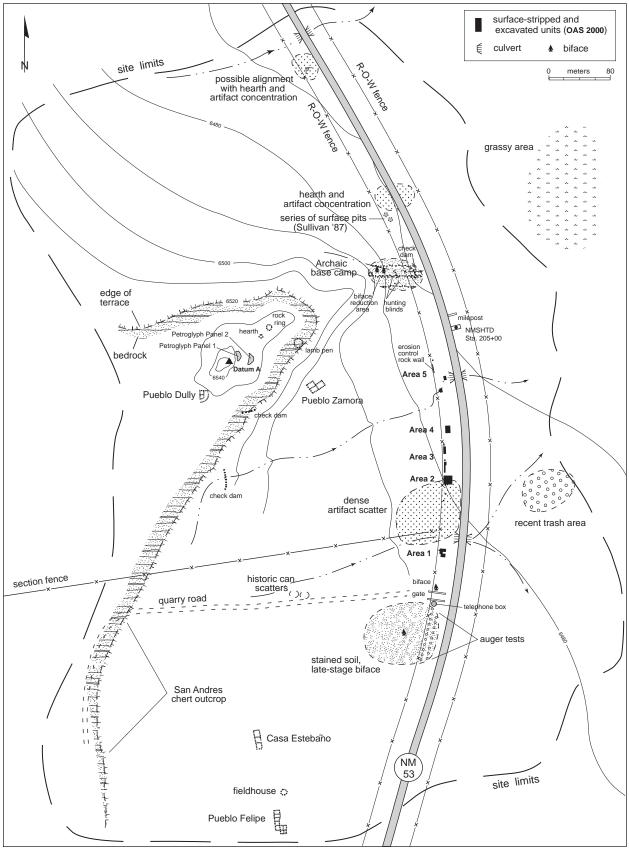


Figure 2a. LA 9075 site map.

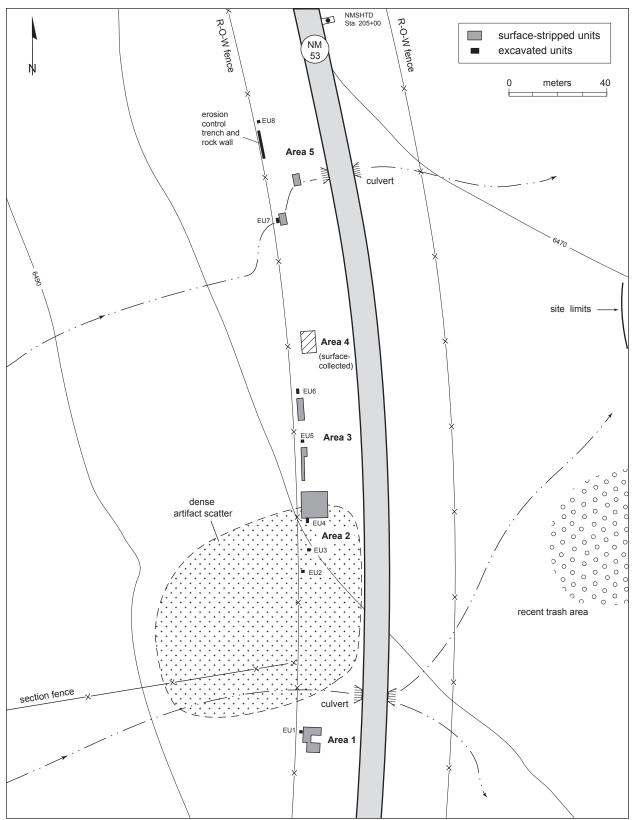


Figure 2b. LA 9075 site map (detail).



Figure 3. Overview of La Vega with a view of Datum A, looking west from NM 53.

**Feature 13** is a concentration of fire-cracked rock, firecracked ground stone, and lithic artifacts in an area of 10 square meters. Three levels were excavated, and yielded [one or two lithics] per level.

**Features 14 and 15** were apparently combined after excavation. They are described as two scatters of firecracked rock and lithic artifacts. Area 1 measures 1 m by 2 m, and Area 2 measures 3m by 3 m; they are separated by a distance of approximately 5 m. At some point, the rocks were interpreted as belonging to a [tipi ring], and there was [considerable charcoal staining]. After excavating one level, however, it was determined that the feature was not a tipi ring. A few lithic artifacts, ground stone, and a sherd were recovered.

**Feature 16** contains historic and prehistoric components in a 4-by-6-m area (Fig. 6). A possible rock alignment was uncovered along the western side of the excavated area at the bottom of Level 1. Also exposed in the north-central portion of the area was a possible burned posthole. Two additional (possible) burned postholes and a possible burned post were found at approximately 20 cmbd in grid 10N/11E. A thin, discontinuous ash stain was present throughout the northern two-thirds of the area, as were small areas of thin, packed soil (surface?). A possible exterior activity area might have been

present in this feature. It was speculated that the posts, cobbles and surface/activity might have represented a structure. However, the architectural data were so ephemeral that the exact composition of this structure eluded definition. The recovery of a fragment of sheep shear suggests a historic function for this feature—either Navajo or Hispanic herding. However, other artifacts (a fragmentary mano, five metate fragments, a drill and a Jay phase Archaic projectile point) also suggest a prehistoric component.

**Feature 17** was originally interpreted as a concentration of fire-cracked rock in a 1-by-1-m area (Fig. 7), but when investigated was found to be a surficial collection of ten ground stone fragments from a single slab metate. The adjacent southern grid contained two mano fragments and a single white ware sherd, and a small proportion of lithic artifacts. It is remotely possible that this area may have once served as an activity area (milling) with a thermal feature.

**Feature 18** was originally described as a concentration of ground stone and lithic artifacts in a 1.5-by-2.5-m area (Fig. 8). Excavation exposed four additional ground stone fragments, one San Pedro projectile point, a core, lithic debitage and a shallow pit. The pit, which extended from the base of Level 2 into Level 3, was 65

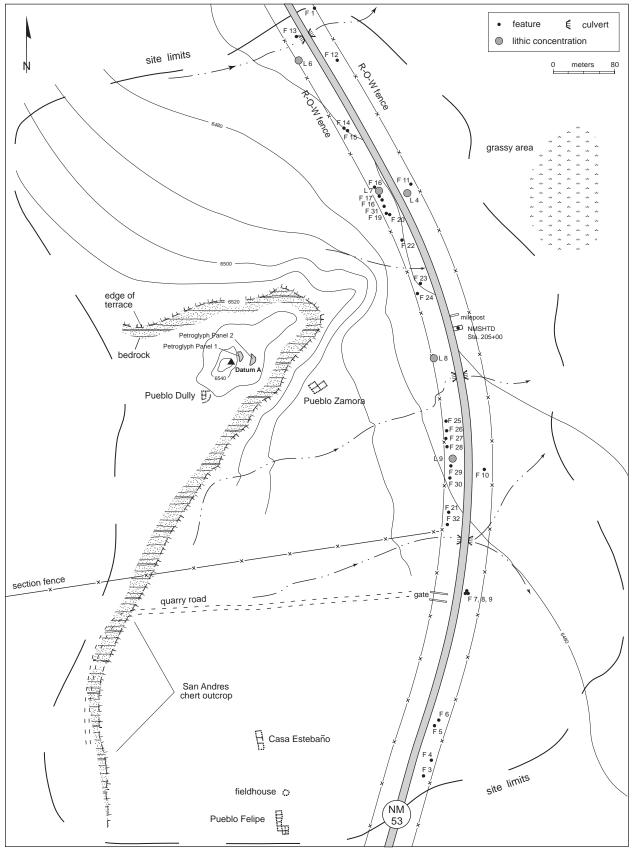


Figure 4. Location of Sullivans's 1987 features.

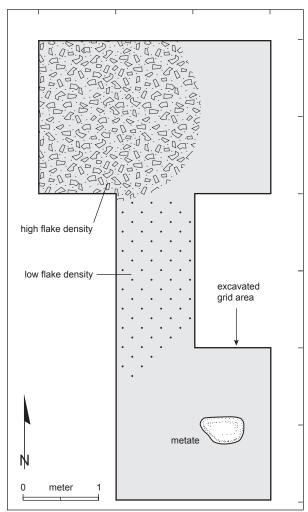


Figure 5. Plan of Feature 11.

cm by 50 cm by 15 cm deep. It was recorded as a fire pit, although, lacking oxidation, its actual function is unknown. The feature contained some (possibly) ashy fill. No associated activity area was present.

**Feature 19** consists of a series of 10 associated pit features (Features 19a1, 19a2, 19a3, 19b, 19c, 19d1, 19d2, 19e, 19f, and 19g). The little information available on Feature 19 is summarized in Table 3 and in Figs. 9 through 14. A synthesis of Feature 19 suggests that it is a series of possible fire and storage pits. Features 19a1 and 19a2 yielded a radiocarbon date (by accelerated mass spectrometry; AMS) of  $4665 \pm 60$  B.C. (Appendix 5). One mid-Archaic (3200 to 1800 B.C.) projectile point was recovered from this feature. Given the context, the extreme antiquity suggested by the results of the carbon-14 dating is highly unlikely, especially in view of the diagnostic artifact.

**Feature 25** was defined as a lithic concentration of possible fire-cracked rock in a 1-by-2-m area (Fig. 15) When excavated, it was concluded that this feature was essentially surficial, with artifacts restricted to Level 1 (surface strip). However, where the feature extended into grid 12N/10E, it was excavated to Level 5 (96 to 98 cmbd). In this grid, there was an increase in artifacts from Level 2 to Level 3, and a high proportion of artifacts in Level 4. Artifacts decreased in Level 5. Levels 3 and 4 consisted of a dark reddish-brown sandy loam with a high density of (apparently) water-born gravels and artifacts (Level 5). The soil comprising Levels 3 and 4 may represent secondary alluvial deposition.

**Feature 26** is a 1-by-1-m area of fire-cracked rock with associated lithic artifacts; [Level 1=lithics].

**Feature 27**, although small (0.5 by 0.5 m), yielded a large collection of lithic debitage, primarily recovered during the surface collection. Apparently, the artifacts were restricted to the surface and Level 1 (surface strip), although some artifacts came from Levels 2 and 3. The soil in Levels 2 and 3 was gravelly, clayey sand, which may have represented secondary alluvial deposition, similar to that suggested for Feature 25.

**Feature 28** is a [2-by-2-m scatter of fire-cracked rock and associated lithics]. A [few lithics were recovered from Level 1, 2 and 3].

**Feature 29** consists of a 1-by-1-m concentration of firecracked rock and associated lithic artifacts. Level 1 exposed a [flat semi-circle of stones]. Lithic artifacts were present, some described as angular debris, or perhaps natural. At Level 2, the [circular sandstone has a beveled bottom, and lithics]. Levels 3 and 4 [had some lithics].

**Feature 30** is described as a 1-by-3-m scatter of firecracked rock, fire-cracked ground stone, and associated lithic artifacts. At level 1, there were [secondary and tertiary chert flakes, fence wire staples, baling wire, WCF and .44 gauge cartridges]. (*WCF probably stands for Winchester Center Fire—ed.*)

**Feature 31** was initially defined as a concentration of fire-cracked rock and debitage associated with three charcoal stains in an area of 5.5 m by 6 m (Fig. 16). Excavations exposed a pit of unknown function, another possible pit, fire-cracked rock, and several ground stone fragments. Two fragmentary manos, two metate fragments, and an unidentifiable ground stone fragment were collected from the surface and the surface strip-

ping. Eight mano fragments and three metate fragments were obtained from Level 1 in the grids adjacent to the pit feature. The pit in Feature 31 is roughly oval, approximately 1.06 m north-south by 66 cm east-west by 60 to 90 cm deep, defined in Level 3. The pit was apparently clay-lined, with a dark loamy fill that contrasted with the surrounding sandy soil. The fill includ-

ed small pieces of charcoal. No artifacts were encountered in the first 20 cm below Level 3, after which the fill included many chert and obsidian microflakes. A rodent hole was present in the southwest corner of the pit, apparently coinciding with the location of an earlier auger test hole. The presence of fire-cracked rock on the surface and in Level 2 suggests that the feature was a

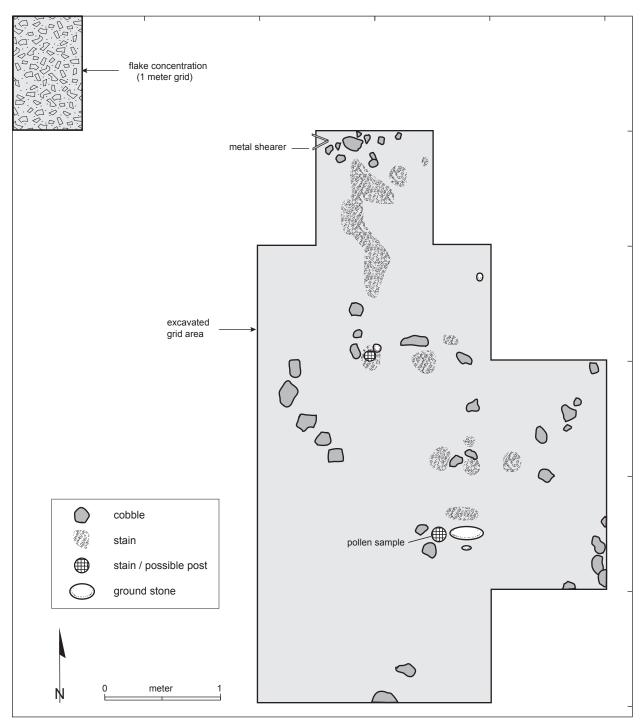


Figure 6. Plan of Feature 16.

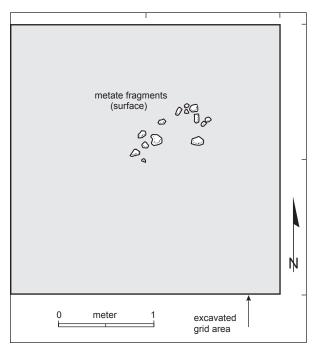


Figure 7. Plan of Feature 17.

roasting pit (although the field notes do not indicate that the clay lining was burned). Alternatively, a storage function may be ascribed to the pit based on the presence of the ground stone. Another possible pit was identified immediately southwest of the roasting or storage pit. A charcoal stain was found about 27 cmbd. The stain was sectioned and the east half excavated to 33 cmbd. No artifacts were found and the feature remained undefined. A radiocarbon sample was recovered, which dated to (AMS) 8830  $\pm$  70 B.P. Given the context, this very early date seems highly unrealistic.

**Feature 32** consisted of a concentration of fire-cracked rock and associated lithic artifacts. There were some lithic artifacts in Level 1. In the field notes, the excavator speculates whether these are angular debris or natural gravels. A burned area was exposed which appeared to be a late historic campfire with burned plastic and glass.

Feature 33 is [a possible semicircular rock alignment, apparently natural]. There were fewer than five lithic

Feature Number	Description	Dimensions (cm)	Comments
19a1	bell-shaped, partly clay-lined (Fig. 7)	45 EW, 58 NS, 68 deep	19a1 and 19a2 are contiguous; associated with possible mealing area
19a2	clay-lined at base, bell-shaped pit (Fig. 7)	46 EW, 46 NS, 76 deep	19a1 and 19a2 are contiguous; associated with possible mealing area
19a3	bell-shaped pit: no further information; profile not available	80 NW, 46 SW, depth unknown	associated with possible mealing area and 19a1-19a2
19B	pit (storage?) (Fig. 7)	72 EW, 74 NS, 92 deep	rodent and insect disturbed
19C	pit (storage?) (Fig. 7)	88 NE, 70 EW, 54 deep	cryoturbation
19D1	pit (Fig. 7)	50 NS, 80 EW, depth unknown	fill mottled with caliche
19D2	pit (Fig. 7)	33 NS, 27 wide, depth unknown	
19D3	shallow pit (Fig. 7)	23 NS, 19 wide, depth unknown	feature status problematical
19E	pit (Fig. 7)	irregular shape: 43 NS, 61 EW, 57 deep	portions may be clay-lined; rodent disturbed
19F	pit	basin-shaped: 100 diameter, 18 deep	associated with 19G
19G	possible thermal feature	110 NS, 155 EW, 43 deep	burned soil at edges and in top fill

#### Table 3. Summary of Feature 19 data.

artifacts per square meter. In Level 2, [there were very few lithics].

**Feature 34** was not described beyond: [Level 1 had few lithics, two ground stone fragments].

The above feature descriptions are summarized from Sullivan's 1986 field notes. Feature 19 seems to have the most complete information. Below, the OAS 2000 ASSAPP project provides descriptions of several pueblos and Archaic features inside and outside of the right-of-way at LA 9075.

#### Pueblo Dully

This pueblo roomblock consisted of a rubble mound and was located 210 degrees and 40 m southwest of Datum A (see Figs. 2 and 3). Two contiguous rooms of approximately 3 m by 3 m are partly enclosed by masonry, a portion of which may be historic (Figs. 17 and 18). The north room has a pothole at its center. The total architectural component measures 8 m by 10 m. A very light scatter of ceramic and lithic artifacts extends to the northeast beyond the wall. Within the wall, there may have been a kiva or plaza area. The size of the rocks on

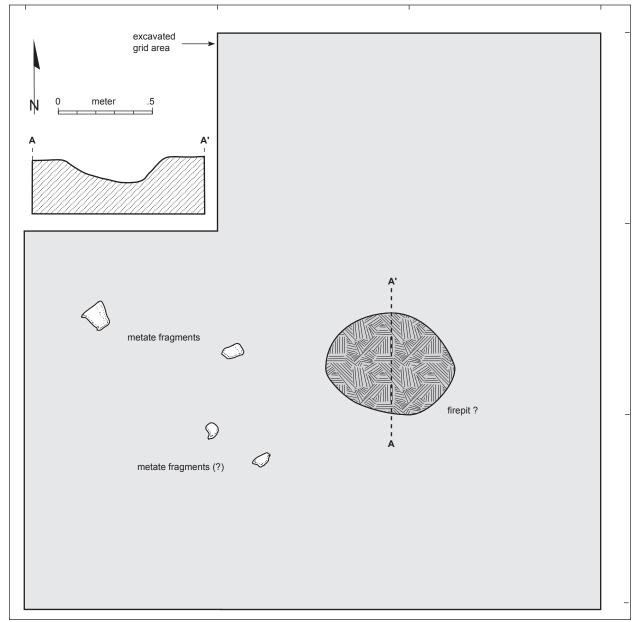


Figure 8. Plan of Feature 18.

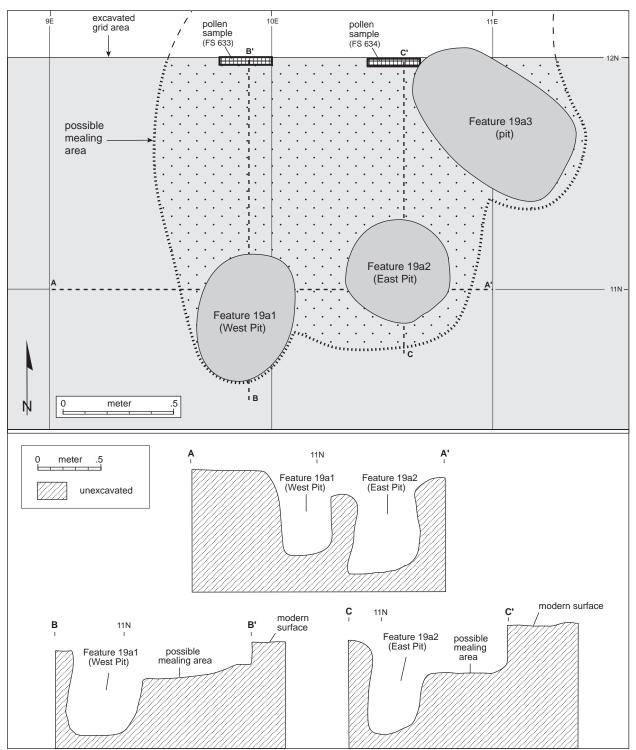


Figure 9. Plans and profiles of Features 19a1 (West Pit), 19a2 (East Pit), and 19a3.

the east side suggests some modification using heavy equipment. A nearby check dam, also manufactured from massive elements, would support this conjecture perhaps sheepherders occupying Casa Estebaño (see below) altered the pueblo for a corral or some other feature. Associated ceramic artifacts indicate late to middle Pueblo II (see Tables 4 and 5).

#### Pueblo Zamora

This small three-room pueblo is located almost due east of Datum A (see Figs. 2 and 3). The outline of the rooms is very ephemeral, and the site could have been stonerobbed. It measures 10 m by 6 m (Fig. 19). Artifacts are sparse, and consist primarily of ceramic artifacts that would place it in the late Pueblo II or possibly transitional PII-PIII period (see Tables 4 and 5).

#### Casa Estebaño

This structure consists of three contiguous masonry rooms (Figs. 20 and 21). The rooms are bigger than typically expected in Anasazi architecture, so the structure has been assigned to the historic period. There are a few lithic artifacts in the vicinity, and no diagnostic historic trash other than modern green glass. It is possible that this is a remodeled pueblo roomblock. It has been argued that Hispanics also used lithic artifacts, but substantive differences between prehistoric and historic chipped stone are difficult to discern (except the obvious-a gunflint, for example). The structure is 17 m north-south and 2.5 m east-west. It could be related to Feature 16 (historic, see above) and various other historic features around the site (check dam, component at Pueblo Dully, sheepherding features), with the probable exception of the can scatters, which are from the 1950s.

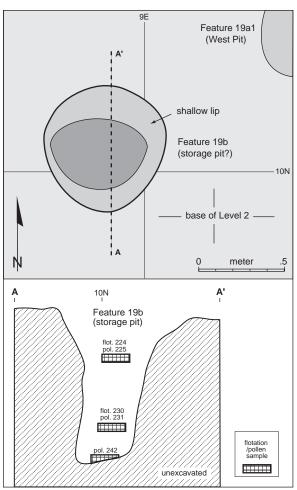


Figure 10. Plan and profile of Feature 19b.

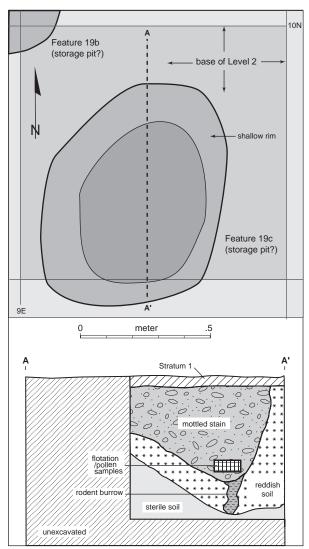


Figure 11. Plan and profile of Feature 19c.

#### Pueblo Félipé

This structure is the largest of the pueblos at LA 9075 (Figs. 22 and 23), consisting of nine contiguous masonry rooms and an associated fieldhouse (Fig. 24). Its long axis is 18 m north-south, with a possible plaza or activity area facing east. A short distance to the north-northeast is an oblong rubble mound, interpreted as being a fieldhouse approximately 2 m in diameter. As this structure was curiously placed at the debouchment of a drainage, there were no visible artifacts. However, this drainage may have developed postoccupationally. The association between the pueblo and the fieldhouse is presumptive, but there is little reason to doubt that they are contemporaneous. As with other prehistoric structures at the site, this one also reflects a Pueblo II affiliation, based on Puerco, Escavada and Gallup ceramic types (see Table 4 in Chapter 6).

#### Archaic Base Camp

A San Jose/En Medio phase base camp is located near the toe of the formation at LA 9075, in a flat vega between outcrops. Its dimensions are 57 m north-south by 90 m east-west (Fig. 25). The camp's main features are two rock alignments (probably hunting blinds), a large rock ring (probably a hearth or roasting pit; Fig. 26), two dense concentrations of lithic artifacts, and a check dam. Two whole San Jose projectile points and an En Medio projectile point are located within the site boundaries. Both hunting blinds afford a good overlook of the drainage and are well situated for spotting herd movements. Blind 1 (Fig. 27) is oriented northeastsouthwest, and is constructed of large dry-laid unmodified clasts of igneous and limestone materials. It resembles a subrectangular room, with a bedrock outcrop forming the northwest wall. The size of some of the ele-

excavated area

Feature 19e (storage pit)

.5

Α'

A

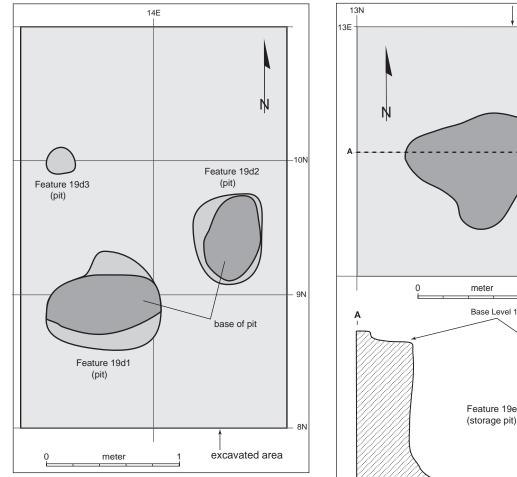


Figure 12. Plan of Features 19d1 and 19d2.

Figure 13. Plan and profile of Feature 19e.

unexcavated

meter

Base Level 1

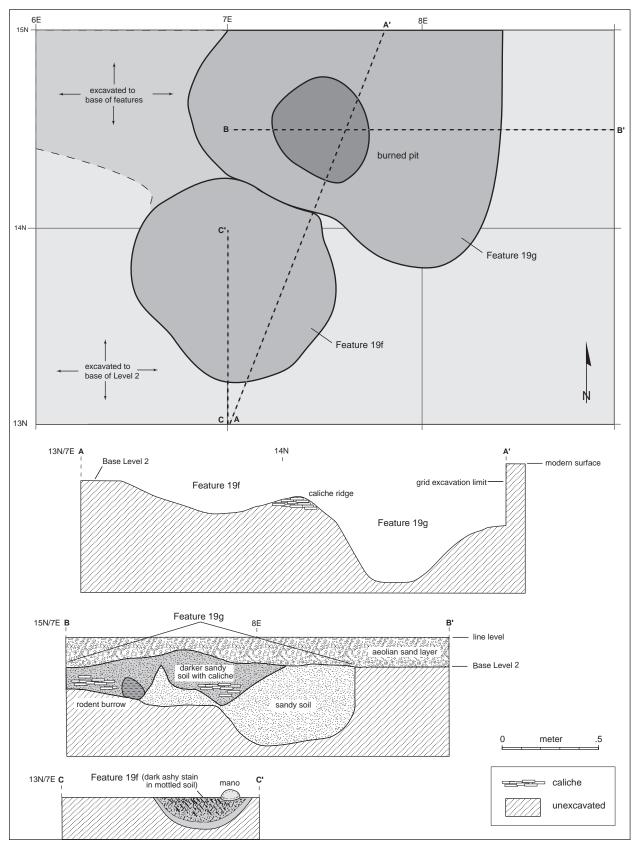


Figure 14. Plans and profiles of Features 19f and 19g.

ments comprising the walls suggests some historic remodeling, and this feature may have been reused as a sheep or lamb pen. Its situation, however, suggests that it originally functioned as a hunting blind. Blind 2 (Fig. 28) is simply a 2-m-long rock alignment oriented northsouth. Other than shielding the hunter from view, this feature could have also served as a windbreak. Its construction is similar to Blind 1 with the exception of the construction of the masonry, which is smaller. An En Medio projectile point was cached in an interstitial space midway along the wall.

Two concentrations (Scatter A and Scatter B) of chipped stone were also recorded by the OAS. A sample of Scatter A included a Washington Pass/Narbona chert biface flake, two Grants obsidian core flakes, a Jemez obsidian biface flake, an opalized chert biface flake, an opalized chert biface fragment, a tan chert biface flake, a red chert biface flake, two San Andres biface flakes, a San Andres biface fragment, and a San Andres expended core.

The in-field analysis clearly suggests that Scatter A represents a biface reduction area (Fig. 29), with all

stages of reduction present. It is not difficult to imagine a flintknapper sitting on a bedrock outcrop and manufacturing or resharpening tools and projectile points. Another dense area of chipped stone is associated with the thermal feature. This hearth or roasting pit is a circular construction of large oxidized cobbles 1.5 m in diameter. To the east of this feature extends a dense scatter of chipped stone artifacts (Scatter B). Time constraints precluded documenting a sample, but the material types observed were similar to those present at Scatter A, with less obvious biface reduction. Biface fragments were also present, including a San Jose projectile point. This activity area was eroding to the east along a small rill and some spatial integrity may have been compromised. This is a familiar pattern in Archaic sites, where lithic reduction is occurring in the vicinity of a thermal feature. Combining the functional and intraspatial aspects of the features at this site suggests a hunting focus. Game may have been scouted from the blinds, procured, and returned to this locale for processing (see Chapter 11 for the model of a proposed hunting system at LA 9075).

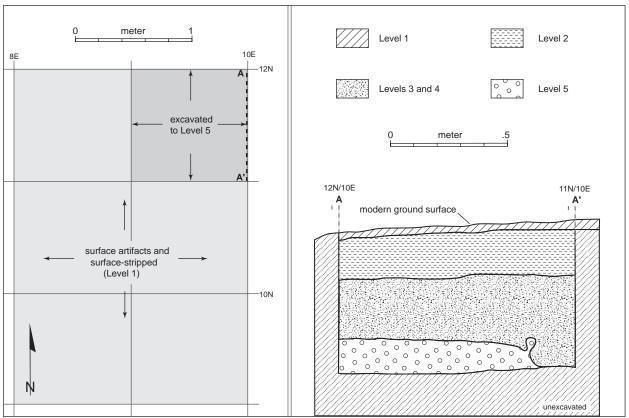


Figure 15. Plan and profile of Feature 25.

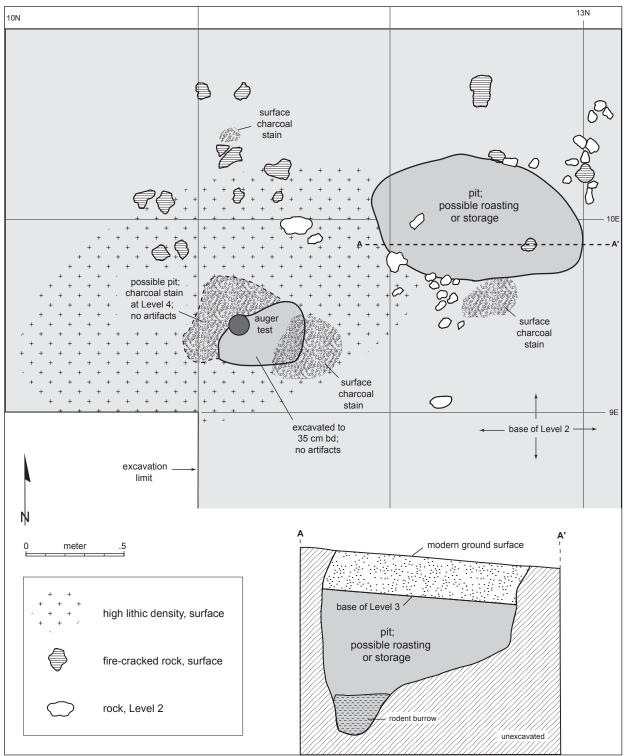


Figure 16. Plan of Feature 31; profile of pit in Feature 31.

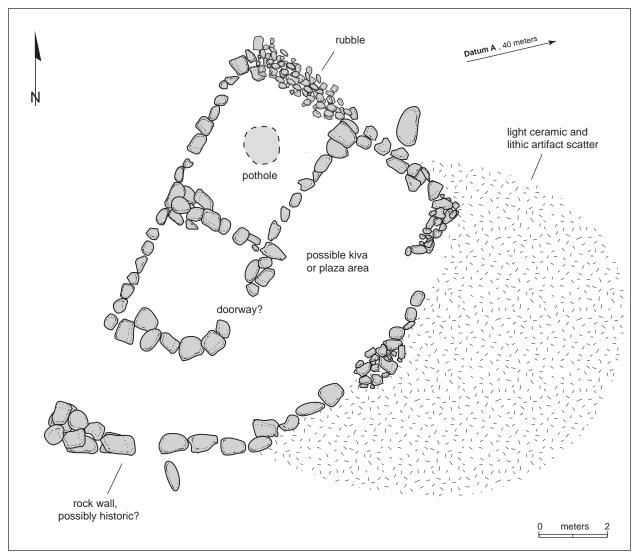


Figure 17. Plan of Pueblo Dully.



Figure 18. View of Pueblo Dully, looking south.

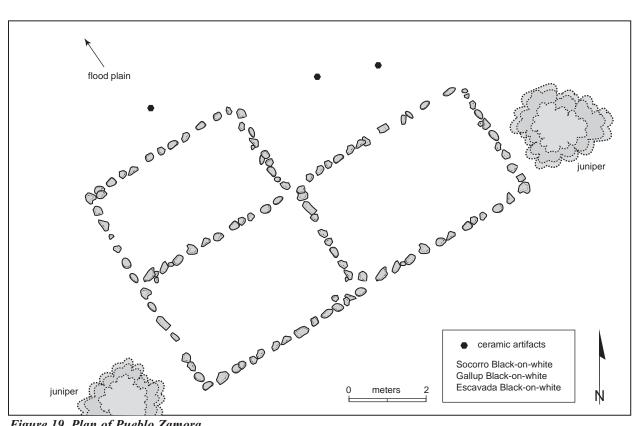


Figure 19. Plan of Pueblo Zamora.

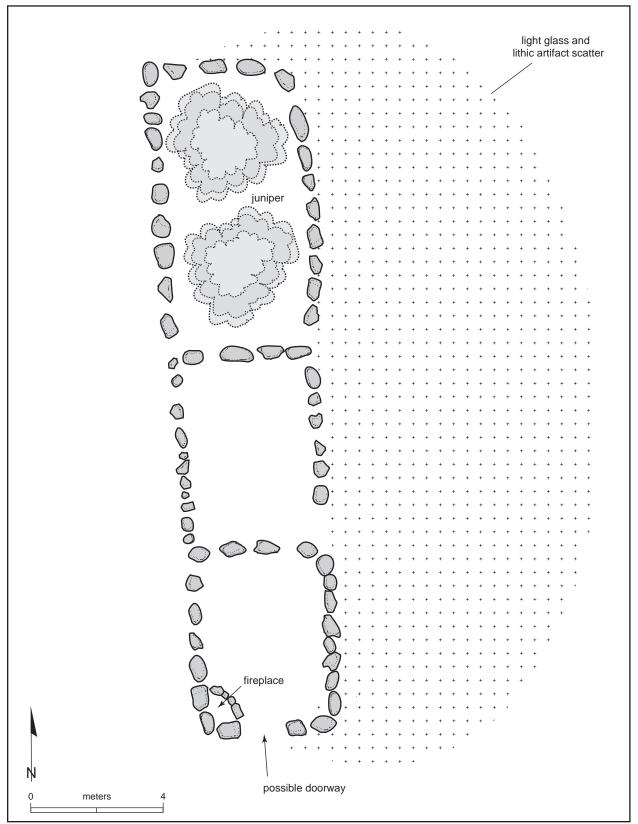


Figure 20. Plan of Casa Estebaño.



Figure 21. View of Casa Estebaño, looking north.

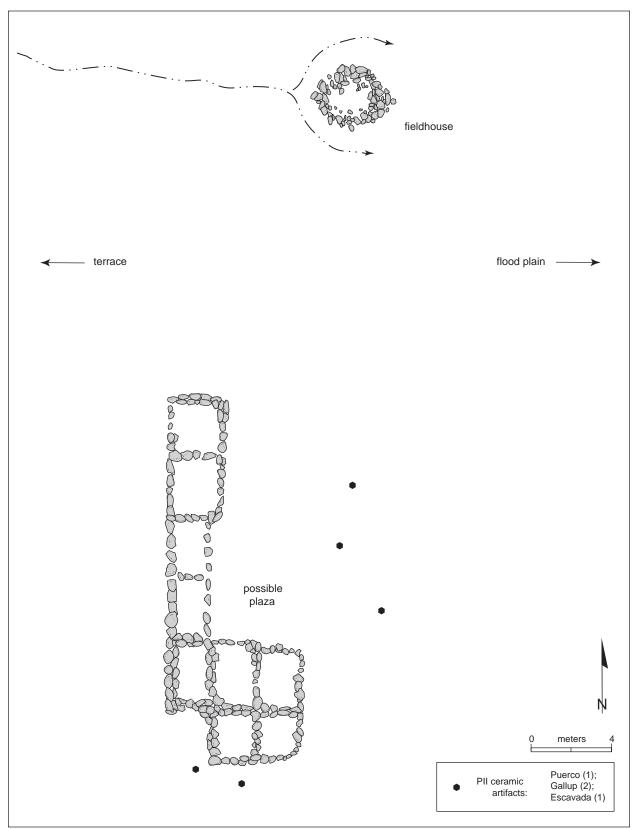


Figure 22. Plan of Pueblo Félipé.



Figure 23. View of Pueblo Félipé, looking west.



Figure 24. View of fieldhouse associated with Pueblo Félipé, looking west.

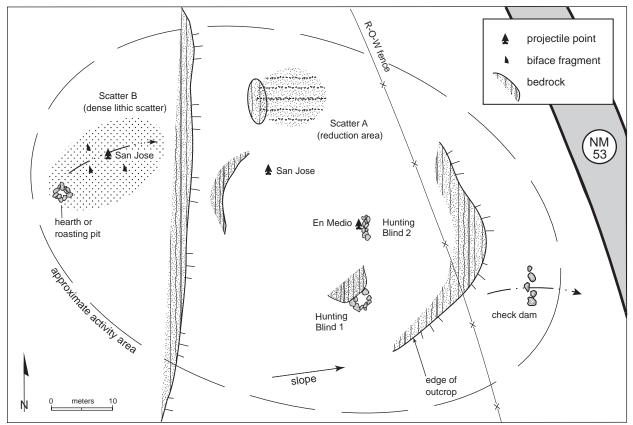


Figure 25. Archaic base camp with hunting component.



Figure 26. Hearth or roasting pit in Archaic base camp.



Figure 27. Blind 1 in Archaic base camp.



Figure 28. Blind 2 in Archaic base camp.



Figure 29. Biface reduction area in Archaic base camp.

# **CHAPTER 6**

# **CERAMIC ARTIFACTS**

Ceramic artifacts were collected during Brown and Sullivan's projects (Table 4). During the OAS 2000 project, the landowner requested that no artifacts be removed from his property. For this reason, ceramic artifacts were monitored in the field. Several unrecorded types from Pueblo Dully are documented in Table 5. Although Sullivan recorded several Lino Gray sherds, we would still argue that La Vega is a Pueblo II site.

The small sample of ceramic artifacts recorded in the field during the Sullivan (1987) and OAS (2000) projects both show a preponderance of Pueblo II ceram-

			Prove	nience		
Туре	Vessel	Brown Collection <sup>1</sup>	Sullivan Collection <sup>2</sup>	Sullivan Excavation	Pueblo Dully	Total
Lino Gray	Jar	-	1	-	-	1
	Bowl	1	-	-	-	1
	Indeterminate	1	-	4 Locus 19-1 Locus 24-1 Locus 33-2	1	6
Gray ware	Jar	1	-	-	-	1
	Indeterminate	-	-	1	-	1
Corrugated	Jar	1	-	-	-	1
0	Indeterminate	-	-	-	1	1
White ware	Jar	5	1	2	-	8
				Locus 33		
	Indeterminate	-	-	1	1	2
Red Mesa Black-on-white	Jar	2	-	-	-	2
	Bowl	-	1	-	-	1
			Locus 16			
Socorro Black-on-white	Jar	1	-	-	-	1
Red ware	Jar	-	1	-	-	1
Gallup Black-on-white	Jar	1	-	-	2	3
Escavada/Puerco Black-on-white	Indeterminate	-	-	-	4	4
P II-P III Corrugated	Indeterminate	-	-	-	3	3
Wide Neckbanded	Jar	-	-	-	1	1
Total		13	4	8	13	38

#### Table 4. Ceramic types and proveniences from the La Vega site (Sullivan 1987).

<sup>1</sup>Not provenienced.

<sup>2</sup>Surface; not provenienced except as noted.

ics. The earliest ceramic type is Basketmaker III period Lino Gray; and the latest are the transitional Pueblo II-III types. However, many ceramic artifacts have been removed from the site. It might legitimately be surmised that the site was occupied during the time when Chaco Canyon and other large Anasazi aggregations flourished, and a general Pueblo II expansion was seen throughout much of the Southwest.

			Provenience		
Туре	Vessel	Pueblo Félipé	Pueblo Zamora	Pueblo Dully	Total
Escavada Black-on-white	bowl	1	1	-	2
Gallup Black-on-white	bowl	2	1	-	3
Puerco Black-on-white	bowl	1	-	4	5
White ware (unidentified)	bowl	-	-	1	1
Black-on-white (unidentified)	bowl	-	-	1	1
Socorro Black-on-white	bowl	-	1	-	1
Red Mesa Black-on-white	jar	-	-	1	1
P II Corrugated	jar	-	-	1	1
Chupadero Black-on-white	jar	-	-	1	1
Total		4	3	9	16

Table 5. Ceramic types and proveniences from the La Vega site (OAS 2000).

# **CHAPTER 7**

# FAUNAL ANALYSIS

No bone was present in the Speth, Brown or OAS 2000 collections. During Sullivan's 1986 project, 59 individual items from 30 discrete proveniences were tallied (Table 6). Three of these items were animal teeth. Fourteen items (24%) of the total assemblage were, for varying reasons (preservation, size), unidentifiable. The majority of the fauna (n=39; 66%) was from medium to large mammals, and was recovered from Feature 19, a large pit that probably functioned as

a storage facility. Whether these items were stored in this feature or introduced later is not known. It is highly probable that some of the bones were the result of rodent activity; i.e., rodents burrowing into the organic feature fill and dying there. Also, as the feature was accumulating deposition, it may have entrained extraneous bone from the surface. Whatever their origin, it is not likely that many faunal items were deliberately stored in the feature. Although some bones were prob-

Provenience <sup>1</sup>	$FS^1$	ltem(s)	Species	Comments
F3, 10N/10E, S	458	long bone	rodent	unidentified
F11, 6N/10E, S	532	bone fragment	medium mammal	-
F14, 11N/10E, S	7	long-bone shaft fragment	rodent	unidentified
F16, 10N/11E, Level 3	153	bone fragment	medium to large mammal	-
F17, 11N/9E, S	19	3 bone fragments	-	unidentified
F17, Level 4	66	bone fragment	-	unidentified
F18, 12N/10E, S	48	bone fragment	-	unidentified
F18, 10N/10E, Level 1	18	(a) 3 skull fragments (b) 2 long-bone fragments	(a) large mammal (b) rodent	- unidentified
F18, 11N/9E, S	3	bone fragment	-	unidentified
F19, 11N/9E and 11N/10E, Level 3	45	3 small bone fragments	-	unidentified
F19, 14N/6E, Level 6	761	long-bone fragment	rodent	unidentified
F19, 12N/11E, S	113	bone fragment	medium to large mammal	unidentified
F19, East pit, full cut	210	(a) proximal end and shaft (b) partial mandible	(a) prairie dog (b) kangaroo rat	-
F19, 15N/11E	733	bone fragment	medium to large mammal	-
F19, 11N/10E, S	73	canine tooth	dog-size	-
F19a, 13N to14N, full cut	708	tooth fragments	artiodactyl	one appears partly fossilized
F19a, 12-13N/11-12E, full cut	673	(a) proximal end of ulna (b) 6 large skull fragments	(a) prairie dog (b) large mammal	- unidentified
F19, 9N/11E, Level 5	757	4 fragments of long-bone shaft	small mammal (rabbit?)	-
F19, 9N/11E, Level 5	744	bone fragment	-	unidentified
F19d, 10N/13-14E, upper fill	695	6 long-bone fragments	medium mammal	-
F19, full cut	207	2 bone fragments	mammal	unidentified
F19h, general fill	750	5 skull fragments	large mammal	unidentified
F19b, 11N/9-10E, full cut, east half	223	proximal end of femur	prairie dog	-
F19, 12N/11E, Level 2	150	bone fragment	-	unidentified, burned
F19F, 15N/7E, Level 2	688	bone fragment	probably coyote	-
F19, 1N/6E, Level 1	666	long-bone fragment	medium to large mammal	-
F25, 12N/10E, Level 4	371	tooth fragment	artiodactyl	sheep-size
F31, 12N/11E, Level 4 fill	217	bone fragment	medium or large mammal, probably longhorn	burned
F31, 13N/11E, Level 4	241	(a) bone fragment (b) long-bone fragment	small mammal	burned -
F32, 13N/11E, S	91	scapula fragment	rodent (rabbit?)	burned

#### Table 6. Summary of La Vega faunal analysis.

<sup>1</sup>F = feature number; FS = field sample number; S = surface.

ably the result of natural rodent activity, others were burned (n=3, 5%; one in Feature 19). Such cultural modification is probably not accidental, and suggests on-site food processing. Because of a number of variables (location, character of lithic assemblage, etc.), it has been suggested that hunting was an important function at the site, and that LA 9075 served as a logistical base camp for hunters.

# LITHIC ANALYSIS

Four lithic artifact assemblages from the La Vega site (LA 9075) are summarized and compared; 10,831 chipped stone artifacts were classified. Analysis was hampered by incomplete data sets. Sullivan's 1986 lithic artifact section was never completed; Speth's 1988 surface collection was unprovenienced; and Brown, a pothunter, focused entirely on tools and projectile points (of these, only the incomplete projectile points remain, the rest having disappeared, along with Brown, somewhere in Oklahoma). For this reason, only three debitage data sets will be examined, although facially retouched tools are represented to varying degrees in all four assemblages. In this chapter an attempt is made to remodel and account for the missing data, and to draw some tentative conclusions from these disparate collections. All chipped stone tools are identified in Table 7 (see also Appendix 4). The ground stone artifacts are analyzed and discussed in Chapter 9.

#### RESULTS

The following section was written in 2001-2002; Sullivan's field project was conducted in 1986, followed shortly thereafter by the analysis. In the intervening years, many key personnel have moved on, and much of the interpretation has had to be extrapolated from either the raw data or from field notes. Hence, the lithic artifact synthesis is organized primarily on an assemblage basis, except for those data that could be associated with Features 19 and 31. Moreover, there are some important differences between the analytical techniques used in 1987 and the current methods used: Standard Lithic Artifact Analysis: Attributes And Variable Code Lists (OAS 1994b). Vierra and Anschuetz's (1985:55-68) methods include categories no longer used under the current OAS standard analysis. For example, the material type "chalcedony" is now subsumed under "chert." During the time of the analysis, however, the category "chalcedony" was still in use, and it is referred to in the text. Lithic materials from all collections total 11020 (Table 7). The following sections examine the data sets individually; they are then discussed collectively.

# Sullivan's Data

A total of 8720 chipped stone artifacts were analyzed during Sullivan's project (see Table 7). These included debitage (n=8620), cores (n=20,) projectile points (n=23), and formal tools (n=51).

**Debitage.** The debitage category included core flakes, biface flakes, flakes from tools, and undifferentiated flakes. These totaled 8620 individual items, and are identified in Table 7. A total of 4234 core flakes were analyzed. Sullivan's interpretation of the core flake category followed Vierra and Anschuetz's definition (1985:55): flakes exhibiting a striking platform, a dorsal and ventral surface, a bulb of percussion, an éraillure, lines of force, and proximal and distal ends. Angular debris was defined as pieces of material incidentally broken off during core reduction. They do not exhibit flake morphology. Large angular debris was defined as more than 40 g (see also Chapman and Schutt 1977).

Material selection and lithic artifact type. The dominant material type used in lithic production was San Andres chert (n=7970, 91.4% of the total) (Table 7). This was followed by Grants obsidian (n=263, 3.0%) and chalcedony (n=252, 2.9%). Nonlocal categories include Jemez obsidian (n=57, 0.7%), Washington Pass/Narbona chert (n=28, 0.3%) and Chinle Chert (n=5, 0.1%).

A total of 8620 items of debitage were analyzed (Table 7). Core flakes are the dominant artifact type (n=4234, 49.2%), followed by undifferentiated flakes (those that could not be confidently assigned to the core-flake or flake-detached-from-a-tool category; see Vierra and Anschuetz 1985:57) (n=3993, 46.3%), then by undetermined tool flakes (n=186 or 2.2%), and biface flakes (n=113, 1.3%). The frequency of small angular debris (n=51, 0.6%) supports these values, since angular debris is often the by-product of core reduction and core-flake production.

**Biface flakes.** At the La Vega site, biface flakes account for 3.0 percent of the overall assemblage (Table 7). In view of the presumed emphasis on quarrying, this is an appreciable amount. Biface flakes are generally interpreted as suggesting manufacture and production of

SULTIVA IE CONVENSA           SULTIVA IE CONVENSA           SULTIVA IE CONVENSA           Contine line		CHT	TEC	MNC	SAC	CHC	BBC	DDC	OLC	SWD	CSW	ZWD	срү	OBN	OZſ	PVO	GSO	IGN	BAS R	RHY GI	GRA LIM	N SIL	L QTZ	z SSS	Bow Total
	JLLIVAN EXCAVATIONS																								
	ore flake		-	F	3894	-	2		-	4	9		128		16		105		23	-					
	ace flake	•		N	86		•	•					5		9		12				_				
	raper flake	•	•	-	90	-	-		,	,	,	,	0		4	,	2					'	'	•	
	determined tool flake			•	144		•			•			6		6		24					'	'	•	÷
	determined core/tool flake	•	,	-	36	-	•		•	•	,		ო				2	,				'	•	'	4
	oble uniface flake			,	-			•				•										'	'		
	lifferentiated flake	•	,	10	3706		2		,	N	4		66		16	,	108		23		ω				ŝ
	al debitage	0		25	7906	4	£	0	-	9	10	0	246	0	51	0	253	-	46	-	-			•	8
	ge angular debris	∾ .	•	•		•		•		•	·	•									•	•	•	'	
	com point				0	•	•	•							-						•	'	•	'	
	ly Complex	•	•	•		•	,	•		•	,	•	,	,	-						•	•	'	'	
	point	•		•		•	•	•		•					-						,	'	'	'	
	ada point	•	•	•	•	•	•	•		•	•	•					-		-			'	•	'	
$e$ 1 $\cdot$	ustin	•	•	•		•										•	-					'	'	'	
	Jose	-		•	•	•			•	-						•	e	,	,			'	•	'	
	ijo	•	•	•	-	•	•	•				•				•	,					'	'	•	
	Pedro	•	•	•	•	•	•		•	•	•		,	•	-			,		,		'	'	•	
	Medio	•		,	-	•			,			•										'	•	•	
	terminate Paleoindian	-	,	,		•	•		•						•	,						'	•	•	
initial protectile point $\cdot$ $\cdot$ $1$ $\cdot$ <td>terminate Archaic</td> <td>•</td> <td>•</td> <td>•</td> <td></td> <td></td> <td>•</td> <td>•</td> <td></td> <td></td> <td></td> <td></td> <td>•</td> <td></td> <td></td> <td></td> <td>-</td> <td>,</td> <td></td> <td></td> <td></td> <td>'</td> <td>'</td> <td>•</td> <td></td>	terminate Archaic	•	•	•			•	•					•				-	,				'	'	•	
	terminate projectile point	•		•		•	•	•		•			e									'	'	'	
	ce	•	•		15	•	•	•	•				-		-		-				•	'	-	'	Cu.
	ace			•	2	•	•	•		•	•		2		-		,				•	'	'	'	-
	aper	•	•		ę,		•	•	•		•				ı		2		,	,		'	<b>****</b>	'	-
N       23       1       23       2       1			•	- ,	- 0	•	•		•	•	•		•									'	•	•	
5       1       28       7370       5       5       0       1       7       10       0       252       0       57       0       263       1       48       1       1       17       0       29         59       -       41       5       -		• •	•		° °	•	•	•						•										•	
5       1       28       7370       5       5       0       1       7       10       0       25       0       1       1       1       1       1       1       1       1       1       1       1       1       1       1       1       0       25         662       5       5       0       1       7       10       0       252       0       53       1       48       1	d				1 6												-					•	•	•	
682       52       27         593       4       5         593       4       5         74       0       74         724       0       7         23       4       5         23       4       5         23       4       5         23       4       5         23       4       5         23       4       5         23       4       5         23       4       5         23       4       5         23       4       5         23       4       5         23       4       5         23       4       5         24       0       0       0         25       10       10       10         26       10       10       10         27       10       10       10         28       10       10       10         29       10       10       10         10       10       10       10         11       10       10       10         11 <td>umn total</td> <td>5</td> <td>-</td> <td>28</td> <td>7970</td> <td>5</td> <td>2</td> <td>0</td> <td>-</td> <td>7</td> <td>10</td> <td>0</td> <td>252</td> <td>0</td> <td>57</td> <td>0</td> <td>263</td> <td>-</td> <td>48</td> <td>-</td> <td>-</td> <td></td> <td></td> <td></td> <td>8720</td>	umn total	5	-	28	7970	5	2	0	-	7	10	0	252	0	57	0	263	-	48	-	-				8720
662       52       27       5         599       7       4       10       97       22         23       4       4       10       97       23       13         23       5       1       10       1       10       13         24       0       97       32       0       0       1       10         23       1																									
	ETH COLLECTION																								
	ular debris	662	,	52	27		,			,			,				13		2	4			4	•	7
Ifake         3 $\cdot$ 4 $\cdot$	e flake	59		41	5		•		•		•			,	-	,	10		-	-	•	*	'		-
Inteal $724$ $0$ $37$ $32$ $0$ $0$ $1$ <th< td=""><td>tce flake</td><td>з</td><td></td><td>4</td><td></td><td>•</td><td>•</td><td>,</td><td>,</td><td>,</td><td></td><td></td><td>•</td><td></td><td></td><td></td><td>0</td><td></td><td>,</td><td></td><td></td><td>'</td><td>'</td><td></td><td>6</td></th<>	tce flake	з		4		•	•	,	,	,			•				0		,			'	'		6
Intell         724         0         97         32         0         0         0         0         1         0         26         0         3         5         0         2         1         4           IN COLLECTION         In Collection	_	•		•	•		•		•		•	•	·			,									
In CollEction         23         4         2         -         -         -         1         -         1         -         -         1	umn total	724	0	97	32	0	0	0	0	0	0	0	0	0	-	0	26	0	e						80
andebris       23       4       2       -       -       -       -       -       -       -       -       -       1       -       -       1       -       -       1       -       -       1       -       -       1       -       -       1       -       -       1       -       1       -       -       1       -       -       1       -       -       1       -       -       1       -       -       1       -       -       1       -       -       1       -       -       1       -       -       1       -       -       1       -       -       1       -       -       1       -       -       1       -       -       1       -       -       -       1       -       -       1       -       -       -       -       -       -       -       -       -       1       -	OWN COLLECTION																								
ar debris       23       4       2       -       -       -       -       -       -       -       1       -       -       1       -       -       1       -       -       1       -       -       1       -       -       1       -       -       1       -       -       1       -       -       1       -       -       1       -       -       1       -       -       1       -       -       1       -       -       1       -       -       1       -       -       1       -       -       1       -       -       -       1       -       -       1       -       -       -       1       -       -       -       -       1       -																									
angular debris       2       -	jular debris	53		4	0					•							-						•		31
Indice       22       1       3       - </td <td>ized anguiar ueoris e flake</td> <td>105</td> <td></td> <td>- ¢</td> <td>· cc</td> <td></td> <td></td> <td></td> <td></td> <td></td> <td></td> <td></td> <td></td> <td></td> <td>- 4</td> <td></td> <td>. 5</td> <td></td> <td>• •</td> <td>, ,</td> <td></td> <td></td> <td>• •</td> <td>• •</td> <td>-</td>	ized anguiar ueoris e flake	105		- ¢	· cc										- 4		. 5		• •	, ,			• •	• •	-
Difface flake       6       ·       <	c nanc ized flake	8		2 -										•	r 1		2 4		<b>،</b> 1					• •	
2       -       -       2       -       2       -	ized biface flake	9		• •	, (				,		,	,	,		,		r •	,	,	. ,				•	
13       .	lde	2	,	,	0	,		,	,		,		,									•		'	
	annel flake	13		•	-					,		-										•		•	•
	lized channel flake	4		•	•																				

Side scraper End/side scraper Thumbnail scraper Drill Chopper Graver Scraper/graver Undentified projectile point Multidirectional core	200740-48		<del></del> 4 .	ω-υ-···-α	<del>.</del> .									σ N <del>-</del> · · · · · · ·	<del>.</del>	4の32~3~8~									27 23 23 21 23 8 8 8 28 10
Utilized uniface flake Uniface Biface Folsom base Folsom point Merserve point		<del>.</del>	. 0 0	~ . ∞ ~	<del>.</del>									<del>.</del>		4									- 14 18 - 0
Plainview point Cody Complex Archaic point Jay/Bajada Bajada point Bajada/San Jose				0 10												· · · <del>-</del> · o <del>-</del>							0		- 0 - 7 0 6 0
San Jose point San Jose/Armijo Armijo Chiricahua En Medio/San Jose San Augustin point Basketmaker III Anasazi Column total	355	<del>.</del>	60 N	11 - 11 10 99		0		0	0	0	· · · · · · · · · · =	<u>+</u>	0	- · 0 · 6 7 7 9 9 9 9 9 9 9 9 9 9 9 9 9 9 9 9 9	· · · · · · · · · · -	20 125 125	0		0	0	· · · · · · · · · · · <del>·</del>			-	41 24 33 30 889
<b>OAS STABILIZATION</b> Angular debris Core flake Bifrace flake Bidrectional core Multidirectional core Multidirectional core Find scraper Unidentified projectile point Plainview-like projectile point San Jose projectile point Column total	54 19 19 19 19 19 19 19 19 19 19 19 19 19	0	<b>ω</b> 4 · · · · · · · · ν	83 · · · + + · · · 58 43 · · · + + · · · · 58	0	0	0	0	0	0	0	0		· · · · · · · · · <del></del>	0	0	0		τ	0	0	0	5 5		5887 1114 716 716 716
Grand total Key to ground stone abbreviations	1726 CHT TEC WNC SAC CHC BBC		2 161 81 Chert Tecolote chert Washington Pass/N San Andres chert Chinle chert Brushy Basin chert	2 161 8144 8 Chert Tecolote chert Washington Pass/Narbona chert San Andres chert Chinle chert Brushy Basin chert	8 Sona che	ert 2	-	1 DDC SWD CSW CSW CDY CDY	7 10 dendritic chert oolitic chert silicified wood chalcedonic sil Zuni wood chalcedony	10 to chert hert wood onic silic ony	7 10 1 21 dendritic chert oolific chert solific chert solific dhert solific dhert chalcedonic silicified wood chalcedony chalcedony	566 od 266	N	8 07600à	1 1 2 2 2 2 2 2 2 2 2 2 2 2 2 2 2 2 2 2	419 1 6 obsidian Jemez obsidian Grants obsidian Grants obsidian igneous basalt	1 (	œ	0	~	20 2 RHY GRA GRA SIL SSS		37 22 11 rhyolite grante limestone listsone quartite quartite silicified sandstone	dstone	11020 Je

facially retouched tools. According to Sullivan's notes from the lithic analysis (Sullivan n.d.), tertiary debitage occurs subsurface in the vicinity of Feature 19 in significant numbers (n=31). Level 1 of Feature 19 also yielded five bifaces, one uniface, four scrapers, three bifaces, two projectile points, and a drill. Level 2 of Feature 19 contained three bifaces, one uniface, and three scrapers.

Table 8 presents the distribution of facially retouched chipped stone according to Sullivan's feature areas (loci). Analysis of Sullivan's raw data shows that 70% of all biface flakes come from this area, which is the northern, or Sullivan's "non-contaminated-by-quarrying," area; 181 artifacts were associated with this area.

Scraper/uniface flakes. These are defined by Vierra and Anschuetz (1985:57) as "retouch flakes that have been detached from a unifacially retouched artifact." Marginal retouch is defined as retouch that extends over less than one-third of the surface of an artifact (Chapman and Schutt 1977). According to Sullivan's analysis, scraper flakes have the same characteristics as biface flakes, with the exception that retouch flakes from scrapers exhibit a unidirectionally retouched platform, and a platform angle of 60 to 90 degrees. As noted, these are certainly similar to "rejuvenation" flakes in other typologies (see Chapman and Schutt 1977). This artifact category accounts for 0.6% (n=50) of the assemblage overall. It can be adduced from Sullivan's lithic notes (Sullivan n.d.) that six artifacts of this type occur in or in the vicinity of Feature 19. Moreover, other flakes of this general category (undetermined tool flake, undetermined core/tool flakes) combine for an additional 229 artifacts (a total of 279 tool-derived artifacts). This is a fairly robust figure, and suggests activities other than quarrying. Based on these data, it might be legitimately surmised that a good deal of biface curation, tool production, and possibly resource processing occurred in the vicinity of the cluster of 11 pits that comprise Feature 19.

**Edge damage**. Table 9 lists type of edge damage recorded on debitage form Sullivan's project. These types of artifacts are typically referred to as "informal tools." A total of 780 edges were examined. Of 8227 debitage pieces evaluated, 726 (8.8%) displayed some form of edge damage. Sixty of the examined edges showed no edge damage ("absent"). The predominant type of damage was unidirectional scarring (n=366, 50.4%) followed by bidirectional scarring (n=281, 38.7%). San Andres chert was the dominant material type. It was not possible to determine the distribution of these artifacts over the site. However, retouched and/or utilized debitage accounts for 9% of the total assemblage, which is a relatively significant value.

Edge angles on informal tools. The angle of all modified edges—that is, utilized and/or retouched deb-

itage, or "informal tools"-was recorded to the nearest five degrees (Table 10). Whole core flakes had a mean edge angle of 50.5 degrees (n=259), proximal core flake fragments had a mean edge angle of 49.4 degrees, (n=207), and other core flakes 49.3 degrees (Table 11). These data strongly suggest that core flakes were being selected for use as expedient tools. Contemporary flintknappers affirm that the edge of a freshly detached flake is far sharper than a bifacial tool. Moreover, the edge angles for core flakes cluster around 50 degrees, the edge angle most frequently associated with cutting. However, the overall edge-angle increment for all flakes is slightly higher, as illustrated in Fig. 30, where the 55 degree category was the most frequently recorded, followed by 40 degrees and 35 degrees. Gould et al. (1971) note that sharp-edged tools, with angles of 19 to 59 degrees, are associated with cutting activities, and that steep-edged tools, with angles of 40 to 89 degrees, are associated with scraping activities. Vierra (1980) found a similar bimodal distribution of edge angles selected for use, with 20 to 50 degrees for the first group (sharp; cutting) and 60 to 90 degrees for the second group (steep; scraping). In the combined collections, edge angles range from 20 to 90 degrees. The range of 35 to 45 degrees is typically associated with cutting soft materials; 50 to 55 degrees with cutting hard materials; and 60 to 70 degrees with scraping (Hayden 1979; Wilmsen 1968). Since these categories are well represented in the assemblages, it is reasonable to postulate the occurrence of activities involving cutting and scraping. If the distribution of these flakes had been plotted with greater accuracy, inferences could have been made concerning

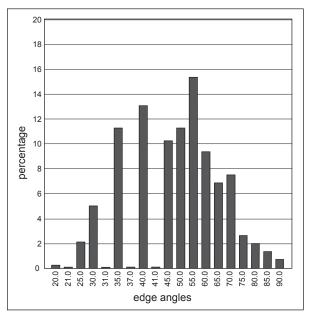


Figure 30. Bar graph of debitage edge angles.

			Facially	Retouch	ned				
			Tools	F	Projectile Points		Large Angular		
Locus <sup>1</sup>	Level	n	Туре	n	Туре	Core	Debris	Unidentified	Total
3	0			1	Folsom	1			2
4 5	0 0	1	ooropor	1	indeterminate			1	1 2
5 7	1	1	scraper graver	1	Indeterminate				2
	7	1	scraper						1
8	0					1			1
10	0							1	1
	1						1		2
11-F	0	1 1	scraper graver						1 1
	1		graver	1	indeterminate			1	2
				1	Bajada			4	5
				1	San Jose				1
		1	notched tool						1
12 13	0 1							1 1	1 1
15	0	1	uniface					I.	1
16-F	1	1	drill	1	Jay			1	3
								3	3
								1	1
	2							2	1
17-F	0							10 1	10 1
18-F	1 0							1	1
	1			1	San Pedro	1		2	4
19-F	0							1	1
								4	4
	1	5	biface	1	indeterminate	6	1	1	14
		1 4	uniface scraper	1	San Jose			2 12	4 16
		4	drill					12	2
	2	3	biface			3		6	12
	-	1	uniface			-		1	2
		3	scraper						3
22	0							1	1
	1 2	1	uniface	1	A				1 1
23	0			1	Armijo San Jose			1	2
24	0	1	biface	1	Jay			1	2
- ·	1	1	biface	1	En Medio				2
	2			1	indeterminate				1
27	1	1	scraper			_			1
29	0	2	biface			2		4	4
30	1 0					1		1	1 1
50	1					1	1		1
31-F	0	1	biface					1	2
								2	2
								1	1
	1					4		1	1
	1					1		8 2	9 2
								2	1
	2					1			1
	4	1	uniface						1
33	0	1	uniface						1
	1	1	notched tool			1			1 1
34	0			1	Folsom	I			1
	1				1 0100111			1	1
35	0			1	Augustine				1
36	0			1	Bajada				1
37	0			1	indeterminate				1
20	0	1	notched tool	1	Foloom				1
38	0	3 1	biface uniface	1	Folsom indeterminate				4 2
39	0	1	biface		musiciminale				1
	÷	1	notched tool						1
40	0	1	drill						1
41	0			1	San Jose				1
42	0	1	biface						1
43	0	1	biface			1			2
44	0	2	scraper	1	San Jose			1	2 2
44 45	0			1	San JUSE			1	2
46	0							1	1
47	ŏ	1	biface					1	2
	0	1	uniface						1
		1	biface			1		1	3
53 54	0								
	0 0	'		1	Cody Complex				1

# Table 9. Type of edge damage to debitage.

Material		Material		Material	
Flake portion		Flake portion		Flake portion	
Flake source		Flake source		Flake source	
damage	Total	damage	Total	damage	Tota
San Andres chert		San Andres chert (continued)		Chalcedony (continued)	
Whole flake				Other flake (continued)	
Core		Whole blade			
absent	26	Core		Biface	
unidirectional scarring	113	unidirectional scarring	3	unidirectional scarring	1
bidirectional scarring	79	Small angular debris	Ū	Small angular debris	•
unidirectional rounding	4	Undifferentiated		Undifferentiated	
bidirectional rounding	7	absent	5	unidirectional scarring	1
bidirectional scarring and rounding	2	unidirectional scarring	26	Basalt	
8 8		0			
unidirectional scarring and rounding	2	bidirectional scarring	22	Other flake	
Scraper/uniface		unidirectional rounding	1	Undifferentiated	
unidirectional scarring	1	bidirectional rounding	1	bidirectional scarring	1
bidirectional scarring	2	bidirectional scarring and rounding	3	Obsidian	
bidirectional scarring and rounding	2	unidirectional scarring and rounding	1	Medial flake	
Undetermined tool		Drill		Biface	
unidirectional scarring	5	bidirectional scarring	3	battering	1
bidirectional scarring	5	bidirectional scarring and rounding	3	Grants obsidian	
unidirectional scarring and rounding	1	Graver	-	Whole flake	
bidirectional rounding	1	unidirectional rounding	1	Core	
bidirectional scarring and rounding	3	Chert			4
5 S				absent	1
unidirectional scarring and rounding	2	Whole flake		unidirectional scarring	6
Drill		Biface		bidirectional scarring	6
absent	1	battered	1	Biface	
Graver		Proximal fragment		unidirectional scarring	2
bidirectional scarring	2	Biface		unidirectional scarring and rounding	1
Proximal fragment		battered	1	Undetermined tool	
Core		Washington Pass/Narbona Pass chert		unidirectional scarring	1
absent	12	Whole flake		Proximal fragment	
unidirectional scarring	86	Core		Core	
bidirectional scarring	75	absent	1	unidirectional scarring	8
bidirectional rounding	4	unidirectional rounding	1	bidirectional scarring	7
0				5	'
bidirectional scarring and rounding	2	unidirectional scarring and rounding	1	Undetermined tool	
Biface		Scraper/uniface		unidirectional scarring	1
bidirectional scarring	1	unidirectional scarring	1	Graver	
Undetermined tool		Graver		bidirectional scarring	1
unidirectional scarring	3	absent	1	Other flake	
bidirectional scarring	6	Proximal fragment		Undifferentiated	
bidirectional rounding	1	Core		unidirectional scarring	3
Drill		unidirectional scarring	1	bidirectional scarring	1
unidirectional rounding	1	Silicified wood		Undetermined tool	
Graver	•	Small angular debris		bidirectional scarring	3
absent	1	Undifferentiated		Small angular debris	0
	1		1	-	
unidirectional scarring	1	unidirectional scarring	1	Undifferentiated	~
Other flake		Chalcedonic silicified wood		unidirectional scarring	2
Undifferentiated		Whole flake		bidirectional scarring	1
absent	15	Core		Jemez obsidian	
unidirectional scarring	87	unidirectional scarring	1	Proximal fragment	
bidirectional scarring	53	Proximal fragment		Core	
unidirectional rounding	3	Core		bidirectional scarring	1
bidirectional rounding	5	bidirectional scarring	1	Scraper/uniface	
bidirectional scarring and rounding	2	Chalcedony		bidirectional scarring	2
unidirectional scarring and rounding		Whole flake		Undetermined tool	-
Scraper/uniface	•	Core		bidirectional scarring	1
	1		1	Other flake	
bidirectional scarring	1	unidirectional scarring	3	Undifferentiated	
Undetermined core/tool	4	bidirectional scarring	3		
absent	1	Proximal fragment		unidirectional scarring	1
Undetermined tool	_	Core	_	bidirectional scarring	1
unidirectional scarring	2	unidirectional scarring	2	Silicified sandstone	
unidirectional rounding	1	Biface		Whole flake	
bidirectional rounding	2	unidirectional scarring	1	Core	
bidirectional scarring and rounding	4	Undetermined tool		bidirectional rounding	1
Undetermined core/tool		absent	1		
absent	1	unidirectional scarring	2		
Graver	•	Other flake	-		
absent	1	Undifferentiated			
	-		2		
unidirectional scarring	1	unidirectional scarring	2	T-4-1	700
bidirectional scarring	1	bidirectional scarring	1	Total	780

# Table 10. Edge angles on informal tool flakes.

Material Flake portion			Material Flake portion			Material Flake portion			Material Flake portion		
Flake sourc angle (°)	e projection	Total	Flake sourc angle (°)	e projection	Total	Flake sourc angle (°)	e projection	Total	Flake sourc angle (°)	e projection	Tota
an Andres ch	ərt		San Andres ch			Washington Pa			Grants obsidia	n	
Whole flake			Proximal fragi			Pass chert (co			Whole flake		
Core				ed tool (conti		Whole flake (	continued)		Core		
20	absent	1	35	absent	2	Graver			30	absent	1
25	absent	5	40	absent	4	60	graver	1	35	absent	1
30	absent	10	55	absent	1	Scraper/uni	face		40	absent	5
35	absent	25	Other flake			40	absent	1	55	absent	1
40	absent	30	Undifferenti	ated		Proximal frag	ment		60	absent	1
45	absent	26	25	absent	5	Core			65	absent	2
50	absent	34	30	absent	7	40	absent	1	70	absent	2
55	absent	45	35	absent	18	Biface			Biface		
60	absent	19	40	absent	16	40	absent	1	35	absent	1
65	absent	13	45	absent	23	Chert	aboont	•	55	absent	1
70	absent	13	40 50	absent	22	Proximal frag	mont		Undetermin		'
70					22		nem				4
	absent	4	55	absent		Core			35	absent	1
80	absent	5	60	absent	12	40	absent	1	Proximal frag	ment	
85	absent	2	65	absent	14	Biface			Core		
90	absent	2	70	absent	13	30	absent	1	30	absent	1
Graver			75	absent	6	Whole flake			35	absent	3
45	graver	1	80	absent	3	Biface			40	absent	4
55	graver	1	85	absent	4	20	absent	1	50	absent	2
60	graver	1	90	absent	1	Silicified wood			55	absent	2
65	graver	1	Scraper/uni	face		Small angular	debris		60	absent	2
75	graver	1	50	absent	1	Undifferenti			75	absent	1
Scraper/uni			Undetermin			60	absent	1	Undetermin		
55	absent	1	30	absent	2	Chalcedonic si			30	absent	1
60	absent	1	35	absent	1	Whole flake	inclined wood	•	Graver	absent	'
65	absent	1	45	absent	1	Core			65	arovor	1
					-		abaant	4		graver	
70	absent	2	50	absent	1	35	absent	1	Other flake		
Drill			60	absent	4	Proximal frag	ment		Undifferenti		
55	drill	1	Undetermin			Core			25	absent	2
70	drill	1	35	absent	1	35	absent	1	65	absent	1
Undetermin	ed tool		Graver			Chalcedony			70	absent	1
25	absent	1	50	graver	2	Whole flake			Undetermin	ed tool	
30	absent	1	60	graver	1	Core			40	absent	1
35	absent	3	Whole blade			40	absent	1	45	absent	1
40	absent	1	Core			50	absent	1	50	absent	1
45	absent	2	40	absent	1	55	absent	2	Small angular	debris	
50	absent	3	65	absent	2	Proximal frag			Undifferenti		
55	absent	2	Small angular		-	Core			55	absent	1
60	absent	1	Drill	000110		30	absent	1	60	absent	1
65		2		التعلم	1	70			65		1
	absent		60	drill	-		absent	1		absent	
75 Dravinaal franci	absent	1	65	drill	1	Biface	abaa-t	4	Jemez obsidia		
Proximal frag	nent		70	drill	3	60	absent	1	Proximal frag	ment	
Core			85	drill	1	Undetermin	ed tool		Core		
25	absent	4	Graver			35	absent	2	35	absent	1
30	absent	12	60	graver	1	40	absent	1	Scraper/uni	face	
35	absent	26	Undifferenti	ated		Other flake			35	absent	1
40	absent	27	40	absent	6	Undifferenti	ated		40	absent	1
45	absent	21	45	absent	2	30	absent	2	Undetermin	ed tool	
50	absent	18	50	absent	2	50	absent	1	40	absent	1
55	absent	24	55	absent	13	Biface			Other flake		•
60	absent	14	60	absent	11	45	absent	1	Undifferenti	ated	
		14			4				45		2
65 70	absent		65 70	absent		Small angular				absent	2
70	absent	11	70	absent	11	Undifferenti			Silicified sands	stone	
75	absent	4	75	absent	4	50	absent	1	Whole flake		
80	absent	7	80	absent	1	Basalt			Core		
85	absent	1	85	absent	3	Other flake			55	absent	1
90	absent	1	Washington Pa	ss/Narbona	Pass chert	Undifferenti	ated				
Biface			Whole flake			55	absent	1			
40	absent	1	Core			Obsidian					
Undetermin			55	absent	1	Medial flake					
20	absent	1	60	absent	1	Biface					
30	absent	2	70	absent	1	35	absent	1	Total		782
	abseilt	4	70	auseill	1	35	absent		i Utai		102

Flake type	Number	Minimum	Maximum	Mean	Std. Dev.
Whole core flakes	259	20	90	50.5	12.97
Whole biface flakes	2	35	55	45.0	14.14
Whole scraper/uniface flakes	3	40	70	58.3	16.07
Whole undetermined tool flakes	14	25	75	47.1	13.69
Proximal core fragments	207	25	90	49.4	14.24
Proximal biface fragments	4	31	60	43.0	12.19
Proximal scraper/uniface fragments	2	35	40	37.5	3.54
Proximal undetermined tool fragments	12	20	55	35.8	8.48
Other core flakes	138	25	85	49.3	13.65
Other biface flakes	1	45	45	45.0	-
Other scraper/uniface flakes	1	50	50	50.0	-
Other undetermined tool flakes	8	30	60	47.5	12.82
Other undetermined core/tool flake	1	35	35	35.0	-
Small angular debris	1	40	40	40.0	-

Table 11. Summary of edge angles.

site structure. However, there is sufficient evidence from the edge-angle data to adduce that specialized activities, characterized by activity areas, were probably occurring in the north area of the site. Given the assumption that there seems to be a strong hunting focus, it might also be speculated that large- and medium-bodied mammals were being processed in at least one component of the site.

Cortex. Continuous cortex data were monitored on a sample of 4620 lithic artifacts (53% of total debitage count). Cross-tabulating debitage type with cortex data (Table 12) showed that a total of 857 pieces out of 4620 exhibited some cortical increment; artifacts were noncortical. The highest frequency of cortex was found on the platforms of proximal flakes (n=232), followed by partial cortex on whole flakes (n=192), and cortex on platforms (n=132). The table indicates one instance of cortex located on the platform and dorsal portion of angular debris. This is undoubtedly a coding mistake since angular debris, by definition, does not display flake attributes. As data files were lacking, corrections could not be made. Presumably, high degrees of cortex are associated with quarry sites, where it is expected that testing for material suitability and primary decortication occurs. This appears to not be the case with Sullivan's La Vega lithic data. Approximately half (49.1%) of the items were noncortical, and only small amounts of dorsal cortex were recorded (n=25, 11%).

**Facially retouched lithic artifacts.** Table 13 identifies the facially retouched artifacts recovered during Sullivan's project; 77 (mostly fragmentary) items were evaluated, including projectile points (n=23, 29.9%). A wide range of temporal intervals is represented by the diagnostic types. The earliest type is Folsom (9000 to 8000 B.C.) (Fig. 31). These were from San Andres chert, and, considering the channel flake data below, were probably manufactured locally. A Cody Complex (6400 to 4999 B.C.) Eden-style projectile point base (made from Jemez obsidian) was also recovered during the project. Another possible Paleoindian fragmentary projectile point was analyzed. This was also made from San Andres chert, although whether from the local source or elsewhere was not determined. Dominating the assemblage, however, were projectile point types from the Archaic period, including Jay, Bajada, San Jose, Armijo and En Medio phases of the Oshara tradition. These range from approximately 5000 B.C. to A.D. 400 (Table 13). Among the lithic tools were 21 bifaces, followed by 14 scrapers, and 10 unifaces. San Andres chert accounted for 70% of the raw materials used to produce tools. Figure 32 illustrates the use of material types associated with projectile points through time. Although a small sample (n=23), it is possible to discern certain trends over a long period of time. For example, the use of basalt and other materials is restricted to the Early Archaic. The greatest use of basalt and Grants obsidian is in the Early Archaic, after which the use of both materials declines considerably. Also, a few unidentified Archaic points are manufactured from Grants obsidian. The presence of Jemez obsidian is consistent from Paleoindian times through to the Late Archaic, after which it disappears. Projectile points made from local San Andres chert peak

			Debita	де Туре		
Cortex	Whole	Proximal	Other	Whole Blade	Small Angular Debris	Total Row Percent Column Percent
Absent	1855	1721	145	2	41	3764
	49.3%	45.7%	3.9%	0.1%	1.1%	100.0%
	81.7%	80.0%	94.2%	100.0%	97.6%	81.5%
Platform only	132	232	2	-	-	366
	36.1%	63.4%	0.5%	-	-	100.0%
	5.8%	10.8%	1.3%	-	-	7.9%
100% dorsal	16	9	-	-	-	25
	64.0%	36.0%	-	-	-	100.0%
	0.7%	0.4%	-	-	-	0.5%
Platform and partial dorsal	66	45	2	-	1	114
	57.9%	39.5%	1.8%	-	0.9%	100.0%
	2.9%	2.1%	1.3%	-	2.4%	2.5%
Platform and 100% dorsal	10 62.5% 0.4%	6 37.5% 0.3%	- - -	- -	- -	16 100.0% 0.3%
Partial dorsal	192	138	5	-	-	335
	57.3%	41.2%	1.5%	-	-	100.0%
	8.5%	6.4%	3.2%	-	-	7.3%
Total	2271	2151	154	2	42	4620
Row percent	49.2%	46.6%	3.3%	0.04%	0.9%	100.0%
Column percent	100.0%	100.0%	100.0%	100.0%	100.0%	100.0%

# Table 12. Cortex by debitage.

# Table 13. Facially retouched artifacts recovered during Sullivan's project.

							Material Ty	ре					
Artifact type		GSO	JZO	SAC	CDY	BAS	CHT	WNC	CHC	QZT	SWD	QUZ	Tota
Folsom		-	-	2	-	-	1	-	-	-	-	-	3
Cody Complex		-	1	-	-	-	-	-	-	-	-	-	1
Jay		-	1	1	-	-	-	-	-	-	-	-	2
Bajada		1	-	-	-	1	-	-	-	-	-	-	2
Augustine		1	-	-	-	-	-	-	-	-	-	-	1
San Jose		3	-	-	-	-	1	-	-	-	1	-	5
Armijo		-	-	1	-	-	-	-	-	-	-	-	1
San Pedro		-	1	-	-	-	-	-	-	-	-	-	1
En Medio		-	-	1	-	-	-	-	-	-	-	-	1
Indeterminate Paleoin	dian	-	-	-	-	-	1	-	-	-	-	-	1
Indeterminate Archaic		1	-	-	-	-	-	-	-	-	-	-	1
Indeterminate projecti	le point	-	-	1	3	-	-	-	-	-	-	-	4
Biface		1	1	15	1	1	-	-	1	-	-	1	21
Uniface		-	1	7	2	-	-	-	-	-	-	-	10
Scraper		2	-	10	-	-	-	1	-	1	-	-	14
Graver		-	-	1	-	-	-	1	-	-	-	-	2
Notched tool		-	-	3	-	-	-	1	-	-	-	-	4
Drill		1	-	2	-	-	-	-	-	-	-	-	3
Total		10	5	44	6	2	3	3	1	1	1	1	77
Key to material type abbreviations	GSO JZO SAC	Grants of Jemez of San Andr	osidian			BAS CHT WNC	basalt Chert Washing	ton Pass/			CHC QZT SWD	Chinle ch quartzite silicified	

SAC CDY San Andres chert chalcedony

Chert Washington Pass/ Narbona chert

quartzite silicified wood QZT SWD QUZ quartz

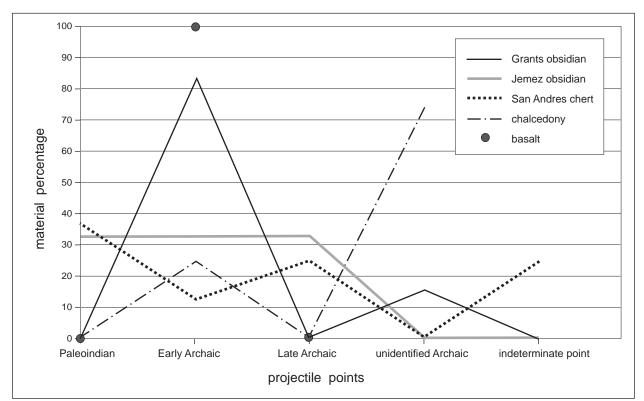


Figure 31. Projectile point material types from Sullivan's excavation.

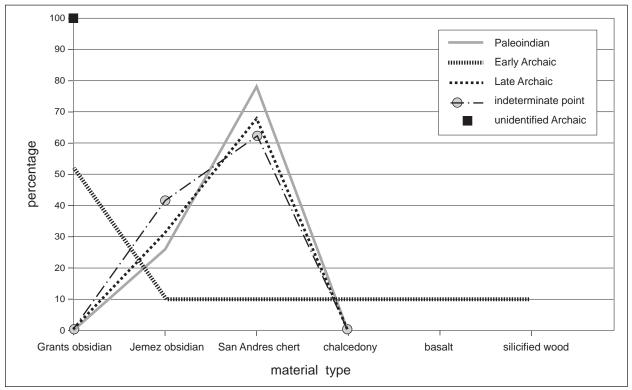


Figure 32. Projectile points from Sullivan's excavations.

during the Paleoindian period, followed by Late Archaic and points from the indeterminate period. Chalcedony appears to experience the highest usage for indeterminate point types, followed by a small peak during the Early Archaic. A comparison between the indeterminate point types with the Brown collection suggests that this category probably corresponds to either Late Archaic or Pueblo point types. The pattern for Paleoindian points is similar, with greater use of local chert over Jemez obsidian.

# DISCUSSION AND CONCLUSIONS OF SULLIVAN'S 1987 LITHIC ANALYSIS

Evidence of quarrying of lithic raw materials for lithic artifact manufacture is prominent in Sullivan's collection, and is certainly due to the presence on-site of a San Andres chert outcrop. Local raw material procurement is not as pronounced, however, as would be expected from a site that was exclusively reserved for quarrying. Lower frequencies of noncortical debris, biface flakes, and formal and informal tool production indicate activities other than simple quarrying. Apart from some fragmentary information from Features 19 and 31, most locational data were unavailable from the earlier La Vega excavations. The initial expectation that the south side of the site would be dominated by quarrying, and that the north side would reflect a greater array of activities is, however, borne out by Sullivan's lithic artifact data. These data afford a glimpse of what might have been occurring at this site, bearing in mind that both before and after Sullivan's project, substantial impacts were made to the surface distribution of lithic artifacts. In the following section, the remaining lithic artifact assemblages will be discussed, starting with Victor Brown's collection.

# THE BROWN COLLECTION

Brown's collection consisted exclusively of facially retouched lithic artifacts (projectile points, tools, and the like), which made it impossible to compare debitage categories. However, the fragmentary projectile point and tool collection (Fig. 33; whole points remained with Brown) was analyzed during both Sullivan's 1986-1987 project, and during the OAS 2000 project.

# Projectile Points

Projectile points from Brown's collection are identified in Table 14, and compared chronologically and by material type. A total of 211 fragmentary projectile points were classified according to standard OAS morphological characteristics (Table 14). Only the temporally diagnostic points were classified. There were 28 unidentified projectile points in Brown's collection. Temporally, there are some readily identifiable patterns that originate in the Early Archaic and continue through the Basketmaker and Pueblo periods. This trend is marked by a decreasing use of Grants obsidian in earlier times and an increased use of Jemez obsidian and local San Andres chert in later times. Anasazi points are mostly manufactured from nonlocal or "exotic" materials. The Paleoindian projectile points resemble Basketmaker points in their considerably greater use of local chert and Jemez obsidian (Table 14, Fig. 34). It is useful to compare Brown's and Sullivan's projectile points because, in the absence of Brown's debitage set, diagnostic projectile point types provide the only information-bearing data available.

# Channel Flakes

Of great theoretical and practical value are the channel flakes that were present in the collection. A channel flake is a flake removed during the basal thinning of a fluted point, which is considered to be the penultimate stage in manufacture; the final stage is retouching the finished point (Callahan 1979:155). Channel flakeslarge biface flakes, basically-are long in relation to their width, and thin with slight or no ventral curvature. Platforms (when present) are heavily modified, and dorsal flake scars are essentially perpendicular to the long axis of the flake except at the platform. Fifteen flakes of this variety were identified in Brown's collection by Dan Amick in 1991. After examining the entire collection, he noted (pers. comm., 1991; see also Amick 1997:1-3): "While Victor Brown may have gotten the 'keepers', these artifacts indicate a lot of point production from the local material." Some of these channel flakes are shown in Figure 35. He also identified several Paleoindian points broken in manufacture, which might be interpreted at first sight as evidence of point production. Figure 36 shows a Folsom point broken in manufacture (Art. No. 00-0-58; overshot during the first fluting attempt).

# COMPARISON OF BROWN'S AND SULLIVAN'S LITHIC DATA

Brown collected 183 diagnostic projectile points and 28 undetermined types (n=211). Sullivan collected 23 including three of the indeterminate variety for a combined total of 234. Figure 37 shows the chronological

distribution of projectile points by material type from both Sullivan's 1987 analysis, and from the Brown collection. According to this graph, early Paleoindian projectile points are manufactured exclusively from San Andres chert and chalcedony. Middle to late Paleoindian sees increased use of Jemez obsidian and chalcedony, which may have been introduced to the site from elsewhere. The Early Archaic witnesses the highest use of basalt, peaking in Bajada times. This is followed by nonlocal "other" materials, which reach their height in the San Jose period. The use of different types of obsidian or local chert is lower and occurs in almost equal proportions. The Middle Archaic sees the highest use of Grants obsidian and other nonlocal materials. San Andres chert reaches its maximum usage during Armijo times, when there is an increased use of local chert; but the lowest use of Grants obsidian of all Archaic periods. The Late Archaic appears to be a period of high lithic

resource diversity, with the greatest use of local chert and Jemez obsidian, and the second highest use of chalcedony, basalt, and Grants obsidian. During Basketmaker III, local chert and Jemez obsidian predominate. There appears to be a general preference for projectile points made from chalcedony and Jemez obsidian during Pueblo times (Table 15).

## OAS 2000 LA VEGA PROJECT

Lithic materials from the OAS 2000 project were analyzed according to the methods developed in *Standard Lithic Artifact Analysis: Attributes And Variable Code Lists* (OAS 1994b). Analysis and data entry were performed by Phillip Alldritt. A caveat should be added to the data recovery plan: as explained in the introduction to this report, the intent of the OAS 2000 excavations




Figure 33. Projectile point sequence from the La Vega site.

Table 14. P	rojectile p	oints fro	om the Bro	wn collection.
-------------	-------------	-----------	------------	----------------

		Material Type											
Artifact function		GSO	JZO	SAC	CHC	CDY	BAS	SSS	OTH	Tota			
Folsom		-	-	8	-	-	-	-	1	9			
Merserve		-	-	1	-	-	-	-	-	1			
Plainview		-	-	1	-	-	-	-	-	1			
Cody Complex		-	-	-	-	2	-	-	-	2			
Archaic		-	-	-	-	-	-	-	1	1			
Jay		1	-	2	-	-	1	2	1	7			
Jay/Bajada		-	-	-	-	-	1	1	-	2			
Bajada		9	2	-	-	-	1	-	1	13			
Bajada/San Jose		1	-	6	-	-	1	-	1	9			
San Jose		20	1	17	-	1	1	-	1	41			
San Augustin		1	-	4	-	-	-	-	1	6			
San Jose/Armijo		1	-	-	-	-	-	-	-	1			
Armijo		9	2	13	-	-	-	-	-	24			
Chiricahua		1	-	-	-	-	-	-	-	1			
En Medio		3	3	10	-	5	2	-	2	25			
En Medio/San Jose		3	4	-	-	-	-	-	-	7			
Basketmaker III		1	2	-	-	-	-	-	-	3			
Anasazi		8	7	10	-	5	-	-	-	30			
Unidentified projectile point		8	-	1	1	-			18	28			
Total		66	21	73	1	13	7	3	27	211			
Key to material	GSO	Grants obs				CDY	chalcedon	ý					
type abbreviations	JZO	Jemez obs				BAS	basalt	ndatana					
	SAC	San Andre				SSS	silicified sandstone						

San Andres chert CHC Chinle chert

OTH

silicified sandstone other material

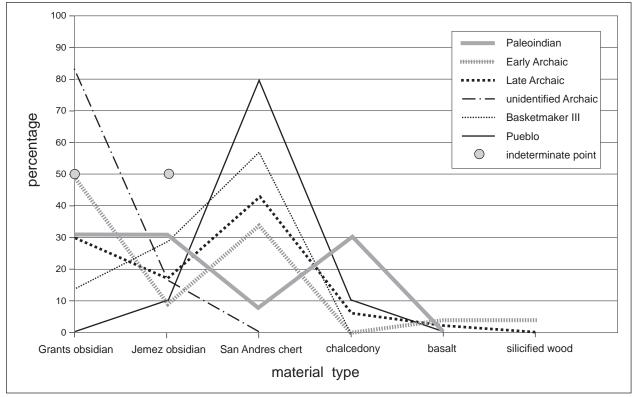


Figure 34. Projectile points from the Brown collection.




Figure 35. Channel flakes from the Brown collection.

	Material Type											
Projectile point type		GSO	JZO	SAC	CHC	CDY	BAS	ОТН	Tota			
Folsom		-	-	10	-	-	-	1	11			
Plainview		-	-	1	-	-	-	-	1			
Merserve		-	-	1	-	-	-	-	1			
Cody Complex		-	1	-	-	2	-	-	3			
Archaic		-	-	-	-	-	1	1	2			
Jay		1	1	3	-	-	1	3	9			
Jay/Bajada		-	-	-	-	-	1	1	2			
Bajada		10	2	-	-	-	2	1	15			
Bajada/San Jose		1	-	6	-	-	1	1	9			
San Jose		23	1	17	-	1	1	3	46			
San Augustin		2	-	4	-	-	-	1	7			
San Jose/Armijo		1	-	-	-	-	-	-	1			
Armijo		9	2	14	-	-	-	-	25			
Chiricahua		1	-	-	-	-	-	-	1			
En Medio		3	3	11	-	5	2	2	26			
San Pedro		-	1	-	-	-	-					
En Medio/San Jose		3	4	-	-	-	-	-	7			
Basketmaker III		1	2	-	-	-	-	-	3			
Anasazi		8	7	10	-	5	-	-	30			
Unidentified projectile point		8	-	1	1	-	-	18	28			
Indeterminate projectile point		-	-	1	-	3	-	-	4			
Indeterminate Archaic point		1	-	-	-	-	-	-	1			
Indeterminate Pueblo point		-	-	1	-	-	-	-	1			
Total		72	24	80	1	16	9	32	233			
Key to material type abbreviations	GSO JZO	Grants obsid Jemez obsid	lian			CDY BAS	chalcedony basalt					

# Table 15. Projectile points from the Brown and Sullivan collections combined.

# Key to material type abbreviations

SAC CHC

Chinle chert

San Andres chert

other material

OTH

was not to perform data recovery with the goal of augmenting preexisting data, but to ensure that no cultural remains were destabilized during the Endangered Sites (ASSAPP) remediation program. Only eroded areas that were to be stabilized were excavated, therefore, instead of identifying areas that would add to scientific information from previous projects.

A total of 720 lithic artifacts were recovered from the OAS 2000 excavations. They are classified by material type and artifact type in Table 16.

# Material Type

Chert is the dominant material type (n=644, 89.4%), followed by San Andres chert (n=43, 6%) and rhyolite (n=14, 1.9%). The remaining material types occur in nominal quantities, the highest being Washington Pass chert (n=7, 1.0%). It is likely, given the presence of a quarry on the site (Fig. 38), that the undifferentiated chert probably contains San Andres chert, but was not coded as such. This may have been due to the broad variability within this material type, which does not always carry the distinctive whorl-like "fingerprint" pattern. Chert is the most selected for material type among the largest artifact categories: angular debris (n=541, 84.0%), and core flakes (n=94, 14.3%). The local San Andres chert also appears in both of these categories, in smaller amounts (n=28, 65.1% for angular debris; n=10, 23.3% for core flakes). Rhyolite is also represented (n=11, 78.6%; n=3, 21.4%). Other types (Washington Pass chert, obsidian, and quartzite) occur in only negligible quantities.



Figure 36. Folsom point broken in manufacture (from the Brown collection).

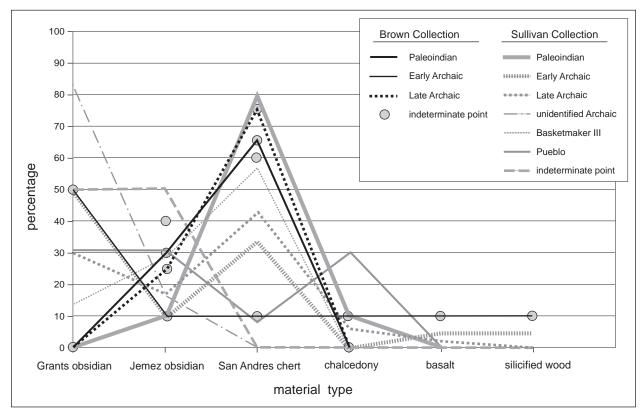


Figure 37. Chronological distribution of projectile points by material type (Sullivan and Brown).

## Artifact Type

The most dominant artifact type was unutilized angular debris (n=587, 81.5%) followed by unutilized core flakes (n=114, 15.8%). Other artifact types occur in much smaller amounts: six bidirectional cores, four bifaces, five projectile points (Table 16). The Paleoindian point, although listed as unidentified, appears to correspond closely to post-Clovis/Folsom types originating in the western plains, e.g., Plainview-type—Midland, Milnesand, Meserve, etc., which date to approximately 7000 to 4000 B.C. A San Jose (3000 to 1800 B.C.) projectile point, manufactured from Jemez obsidian, was also recovered. Several cores of San Andres chert indicate the procurement and reduction of local materials from the quarry location.

surveying the Southwest for some likely Paleoindian localities; they made some surface collections and cursory excavations. The testing, which consisted of two 1x-1-m test pits on each side of the outcrop, revealed an absence of significant stratigraphy. Because of the lack of information potential (at least partly the result of Brown's collections), Speth moved on, finally settling on the Garnsey site near Roswell (John Speth, pers. comm., 2001). In the collection from La Vega were two boxes simply labeled "Speth." Because there apparently was no analysis of these materials, and the proveniencing consisted of notations on the bags referring to "whole site," the OAS undertook to examine the artifacts. A sample was selected, equivalent to a little over 10% of the Sullivan (1987) assemblage (n=895; see Table 7).

#### THE SPETH COLLECTION

Dr. John Speth (University of Michigan) made a brief reconnaissance of the La Vega site in the summer of 1976, when he and some colleagues and students were

#### Material Type

The dominant material type was chert (n=724, 80.9%), distantly followed by Washington Pass chert (n=97, 10.8%), and San Andres chert (n=32, 3.6%). Also repre-

Table 16. All lithic artifacts recovered during OAS 2000 proj	ect.
---	------

	Artifact Morphology												
Material type	Angular Debris	Core Flake	Biface Flake	Bidirec- tional Core	Multi- directional Core	End Scraper	Biface	Early- Stage Biface	Unidentified Projectile Point	Unidentified Paleoindian Projectile Point	San Jose Point	Late- Stage Biface	Row Total Row Percent Column Percent
Chert	541	94	2	3	1	-	-	1	-	1	-	1	644
	84.0% 92.2%	14.6% 82.5%	0.3% 66.7%	0.5% 50.0%	0.2% 50.0%	-	-	0.2% 100.0%	-	0.2% 100.0%	-	0.2% 50.0%	100.0% 89.4%
Washington Pass chert	3	4	-	-	-	-	-	-	-	-	-	-	7
	42.9%	57.1%	-	-	-	-	-	-	-	-	-	-	100.0%
	0.5%	3.5%	-	-	-	-	-	-	-	-	-	-	1.0%
San Andres chert	28	10	-	3	1	1	-	-	-	-	-	-	43
	65.1%	23.3%	-	7.0%	2.3%	2.3%	-	-	-	-	-	-	100.0%
	4.8%	8.8%	-	50.0%	50.0%	100.0%	-	-	-	-	-	-	6.0%
Obsidian	-	2	1	-	-	-	-	-	-	-	-	-	3
	-	66.7%	33.3%	-	-	-	-	-	-	-	-	-	100.0%
	-	1.8%	33.3%	-	-	-	-	-	-	-	-	-	0.4%
Jemez obsidian	-	-	-	-	-	-	-	-	-	-	1	1	2
	-	-	-	-	-	-	-	-	-	-	50.0%	50.0%	100.0%
	-	-	-	-	-	-	-	-	-	-	100.0%	50.0%	0.3%
Grants obsidian	2	1	-	-	-	-	1	-	1	-	-	-	5
	40.0%	20.0%	-	-	-	-	20.0%	-	20.0%	-	-	-	100.0%
	0.3%	0.9%	-	-	-	-	100.0%	-	100.0%	-	-	-	0.7%
Rhyolite	11	3	-	-	-	-	-	-	-	-	-	-	14
•	78.6%	21.4%	-	-	-	-	-	-	-	-	-	-	100.0%
	1.9%	2.6%	-	-	-	-	-	-	-	-	-	-	1.9%
Quartzite	2	-	-	-	-	-	-	-	-	-	-	-	2
	100.0%	-	-	-	-	-	-	-	-	-	-	-	100.0%
	0.3%	-	-	-	-	-	-	-	-	-	-	-	0.3%
Column total	587	114	3	6	2	1	1	1	1	1	1	2	720
Row percent	81.5%	15.8%	0.4%	0.8%	0.3%	0.1%	0.1%	0.1%	0.1%	0.1%	0.1%	0.3%	100.0%
Column percent	100.0%	100.0%	100.0%	100.0%	100.0%	100.0%	100.0%	100.0%	100.0%	100.0%	100.0%	100.0%	100.0%



Figure 38. View of San Andres Chert quarry, looking northeast to Mt. Taylor

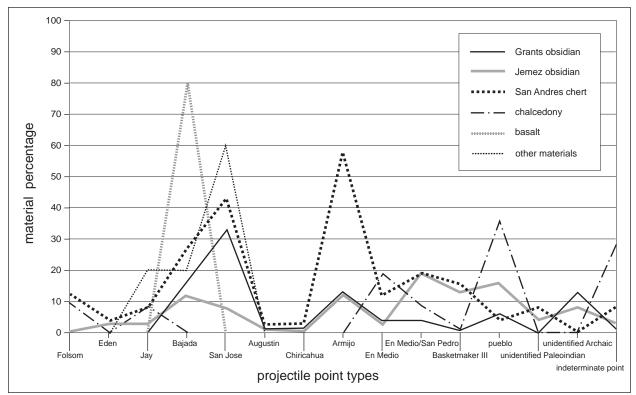


Figure 39. Material types through time for all projectile points from La Vega.

sented were Grants obsidian (n=26, 2.9%) and a single item of Jemez obsidian (see Table 7).

### Artifact Type

The most frequent artifact type recorded in the Speth collection is angular debris (n=766, 85.6%), followed by core flake (n=119, 13.3%), and biface flake (n=9, 1.0%) (see Table 7).

Data from the Speth collection indicate that material selection is mostly confined to local materials. Possible "exotics" include Jemez obsidian and Washington Pass chert, although it has not been concluded whether the Washington Pass chert present at La Vega is readily accessible in the nearby Zuni Mountains, or is of the Washington Pass/Narbona variety, which is at some greater distance. Material or artifact selection may also reflect selective collection practices, although, purported-ly (John Speth, pers. comm., 2001) the site was 100% surface collected. No projectile points were collected.

#### CONCLUSIONS OF THE LITHIC ANALYSIS

Implicit in the lithic analysis is the assumption that material remains on an archaeological site reflect the range of activities on that site. Conversely, it has been convincingly argued that only a partial picture is provided. There is usually an inverse relationship between the importance of an item—as measured by the frequency with which it is carried—and its occurrence as an item remaining on the site (Binford 1983). Due to the absence of good stratigraphic context on the majority of the lithic artifacts recovered during these projects, spatial analysis has been foregone in favor of assemblagebased inferences, and some general trends have been identified. The projectile point, core, and biface flake data rank as the most informative, and it is they that are considered first.

No projectile points were present in Speth's assemblage. The projectile points from the Sullivan, OAS 2000, and Brown collections were compared on the basis of chronology and material type (Sullivan n=23, Brown n=211, OAS n=3, total n=237). Figure 39 illustrates the use of material types through time for all projectile points from La Vega.

For the purposes of this analysis, Grants obsidian is considered a local material, chiefly because Mount Taylor is so clearly visible from the site, although it is still a least a day's walk away. The following patterns in the use of material types through time could be identified.

The highest use of basalt and Grants obsidian is in the Early Archaic, after which the use of both materials declines considerably. The use of basalt spikes dramatically during Bajada times. The highest use of Jemez obsidian and local San Andres chert is during the Late Archaic.

There are two peaks in the use of chalcedony-the Late Archaic (specifically En Medio and San Pedro) and Pueblo times. Most indeterminate points are chalcedony, which may place them in the Late Archaic or Pueblo intervals. There is a modest peak in the use of Jemez obsidian during Pueblo times. Paleoindian points are mostly manufactured from San Andres chert, with some made from Jemez obsidian and chalcedony. There is an increase in the use of Grants obsidian from the Early to Middle Archaic, then a decrease to Late Archaic and a further decrease to BM III. Pueblo use of Grants obsidian is greater than during Basketmaker III, approaching the quantities seen during the Late Archaic. There is a decrease in the use of Jemez obsidian from Early to Middle Archaic and then a steady increase through the Pueblo period.

Local San Andres chert is most common for Late Archaic Basketmaker points, but less so for middle/late Paleoindian and Early/Middle Archaic, and only rarely used for Pueblo points. Chalcedony and chert are almost exclusively used for Pueblo and Late Archaic period points, except for a single Paleoindian point.

From Early Archaic through Basketmaker times, use of Grants obsidian decreases, and use of Jemez obsidian and local San Andres chert increases. Pueblo or Anasazi peoples apparently preferred "exotic" materials for their projectiles. Materials during Paleoindian times resemble those from Basketmaker times in the considerably greater use of local chert and Jemez obsidian.

To conclude, material used during early Paleoindian times seems almost exclusively local San Andres chert. Middle to late Paleoindian raw materials suggest an increased use of Jemez obsidian which is either imported or traded in. The Early Archaic period sees the highest use of basalt, and second highest use of nonlocal "other materials" and chalcedony. The exploitation of Grants obsidian and other nonlocal materials is seen during the Middle Archaic. During this interval, there is an increase in local chert for point manufacture; this period also sees the lowest use of Jemez obsidian for Archaic projectile point production. The Late Archaic appears to be the time of highest resource diversity, with the highest use of local chert and Jemez obsidian, and the second highest use of chalcedony, basalt and Grants obsidian. The dominant material types during Basketmaker III are local chert and Jemez obsidian. Pueblo production seems to favor chalcedony and Jemez obsidian.

Several options are suggested by these data: (1) lower mobility, and higher trade in Paleoindian times;

(2) higher mobility, and decreased trade during the Early Archaic; or (3) lower mobility, and higher trade during the Late Archaic, Basketmaker and Anasazi, with a possible trend towards increasingly lower mobility and higher trade from Late Archaic to Anasazi. Because of sampling error and inadequate chronometric data, it is impossible to confidently select any of these. Some educated guesses are discussed below.

# Discussion

The initial conclusion (bearing in mind the lack of data on intrasite patterning) might be that local materials and evidence of on-site manufacture during Paleoindian times suggest lower mobility and an occupation of some duration during Paleoindian times, particularly Folsom. This conclusion is supported by the presence of manufacturing debris such as channel flakes, fluted points broken in manufacture, and the preponderance of local materials. Evidence of fluting, the penultimate stage of manufacture (Callahan 1979:155), indicates that the full range of manufacturing stages took place. Other Paleoindian cultures apparently frequented the site, probably within a context of higher mobility than Folsom. Projectile points affiliated with other Paleoindian cultures (such as Eden, Midland, and Meserve) are manufactured mostly from exotic materials, which suggests a temporary logistical game strategy at this location. Many of the Archaic points are broken, with the base remaining. Broken points can be viewed as connected to rearmament in a hunting context, where the tips of the points have been broken off, either in misses (dart throwers frequently miss) or embedded in the game. The foreshaft, a prized piece of technology because of the scarcity of straight wood (indispensable to accuracy), is retained with the base still attached. The broken bases are discarded and replaced with new or refurbished points. The Archaic groups may have lingered there a little longer, in view of the higher frequencies at the base camp of tools made from local materials, and of biface flakes and curated points. However, some mobility or trade is indicated by the exotic materials from which their projectiles are manufactured. The Archaic period is characterized as a period of high mobility, so it is probable that La Vega served as a logistical component in an overall system of resource procurement.

Notwithstanding their respective temporal intervals, the data sets reflect only a fragment of the settlement system. For the hunters and gatherers, LA 9075 is only one component of a site system that includes base camps, limited base camps, and logistical sites. Due to the lack of spatial information, the kind of site that it is still remains unclear, although a great preponderance of the evidence suggests, at least during hunting and gathering times, that LA 9075 served repeatedly as a logistical site. Of true value is convincing evidence for in situ Paleoindian projectile point manufacture, particularly during the Folsom period. The fact that Brown inadvertently turned over the artifacts he considered inconsequential was actually fortunate for archaeological research. This tantalizing glimpse into the early processes of fluted point manufacture comes as a welcome surprise.

The original research design (Sullivan 1987:10) called for the use of chronometric dating techniques "in order to establish a chronological sequence of lithic artifact typologies," but the bleak results from the radiocarbon and obsidian samples made this impossible. Alternatively, a chronological sequence can be developed by seriating the temporally diagnostic artifacts recovered form the site, which is what has been undertaken in this section. While the research design initially focused on Paleoindian and Archaic components, artifacts from the Basketmaker and Anasazi components represent equally important adaptations.

Chronologically, the presence of temporally sensitive lithic materials suggests the following occupational sequence of the site.

All groups utilizing the La Vega site location availed themselves of the nearby San Andres chert quarry. The founding population at La Vega was probably the Paleoindian of the Folsom period. Evidence of projectile point manufacture (use of local materials, channel flakes, broken bifaces, broken and discarded projectiles, rejuvenation and biface debitage) is plentiful, suggesting a lengthy period of continued occupation. However, whether this occupation was permanent, intermittent or seasonal may vary in relation to the needs of a specific group. Cody complex, Meserve and Plainview Paleoindian projectile point types were also present, suggesting trade, interaction or occupation by these groups. Transitional diagnostic artifacts include Jay and Bajada projectile points.

The Archaic period enjoyed a long tenure at LA 9075, from early San Jose times through Armijo. Again, as in Paleoindian times, evidence of stone tool manufacture and refurbishing activities is abundant. Several items of ground stone, whose exact temporal interval is unknown, may have been used by Archaic groups for the processing of wild foods. A single Desert culture Chiricahua point of the Chiricahua-Cochise tradition was recorded. Some Basketmaker III and Pueblo I materials were noted. These temporal intervals were followed by a pronounced Pueblo II occupation, characterized by the expedient use of local materials, diagnostic projectile points, bifacial tools, specialized tools and ground stone. After a hiatus during the late prehistoric

and the early historic periods, the site was reoccupied by Euroamerican populations, who may have used stone

tools. These occupations are discussed in greater detail in the concluding section of this report.

# **CHAPTER 9**

# LA VEGA GROUND STONE

DOROTHY A. ZAMORA

#### INTRODUCTION

The ground stone assemblage from LA 9075 (La Vega) is fairly small: 88 artifacts were recovered. Sullivan's excavations in 1986 collected 84 ground stone items; three were collected by Lentz in 2000 during the testing and stabilization of the La Vega site for the Endangered Sites program; and one by Speth during testing in 1976. The three artifacts collected by Lentz and the one collected by Speth were analyzed using a standardized manual produced by the Office of Archaeological Studies (1994a). The Sullivan collection was incorporated into the assemblage data but was not reanalyzed.

Because the botanical and palynological analyses were negative, and no pollen washes were done for any of the ground stone artifacts, it is very difficult to determine what was being processed with the recovered ground stone artifacts.

#### **METHODS**

Several variables were monitored in the analysis; they are listed below.

Field specimen number	Plan view outline form
Material type	Flaked surface or margin present
Material texture	Heat
Preform morphology	Use number
Production input	Portion
Shaping	Function
Length	Ground surface cross section
Width	Ground surface sharpening
Thickness	Primary wear
Weight	Secondary wear
Ground surface measurement	Alterations
Mano cross section	Adhesions
Metate depth	Striations

Although each artifact was measured and weighed, only the ground surfaces of the whole manos were measured—in order to categorize the grinding surfaces of these artifacts and compare them with Hard's agricultural dependency models (Hard 1994; Hard and Nickels 1994). The ground surface measurements were taken using a template in 1-cm increments—by placing it over the ground surface of the artifact and counting each square.

	Material Type							
Artifact	Basalt	Vesicular Basalt	Sandstone	Quartzite	Quartzitic Sandstone	- Count Row Percent		
Indeterminate	-	-	15	-	-	15		
	-	-	100.0% 20.0%	-	-	17.0%		
Indeterminate mano	-	1 12.5%	-	7 87.5%	-	8		
	-	33.3%	-	100.0%	-	9.1%		
One-hand mano	1 10.0%	2 20.0%	5 50.0%	-	2 20.0%	10		
	100.0%	66.7%	6.7%	-	100.0%	11.4%		
Indeterminate metate	-	-	22 100.0%	-	-	22		
	-	-	29.3%	-	-	25.0%		
Trough metate	-	-	1 100.0%	-	-	1		
	-	-	1.3%	-	-	1.1%		
Slab metate	-	-	32	-	-	32		
	-	-	100.0% 42.7%	-	-	36.4%		
Count	1	3	75	7	2	88		

#### Table 17. Ground stone artifacts from La Vega.

#### ARTIFACT DESCRIPTIONS

85.2%

8.0%

2.3%

100.0%

The ground stone assemblage (Table 17) consists of three different categories of items: manos, metates, and indeterminate ground stone. Only one whole trough metate was recovered from the La Vega site during the 1986 excavation; three whole one-hand manos were recovered by Lentz (n=2) and Speth (n=1).

#### Manos

Column percent

1 1%

34%

Of the 18 manos analyzed from all three excavations at the La Vega site, 10 were identified as one-hand types and the others were indeterminate. The definition used in this report for a one-hand mano is a hand stone that is small enough to fit in one hand comfortably. It may exhibit wear on one or both surfaces. Sometimes they are fully shaped, or they can be cobbles in their natural form that are used for grinding or processing food. All but three of the manos were fragmented.

The complete manos are small sandstone and basalt artifacts that have been fully shaped by grind-

ing (both sandstone and vesicular basalt are available from outcrops on the site). The sandstone manos are oval in shape and have wear on opposing surfaces. The striations on both surfaces are width-wise, giving the surfaces a convex shape. A circular wear pattern would be expected for this type of mano, especially because it has been recovered from the Archaic component on site. The vesicular basalt mano has one ground surface, and grinding along the sides from shaping. The surface does not show extensive wear, but has a sheen. One indeterminate mano fragment was recovered that could not be placed into the onehand or two-hand categories.

### Metates

There are several metate fragments and whenever possible the pieces were fitted together and counted as one. After this was done a total of 55 metate artifacts were counted. Only one, a trough metate, was whole—the rest were fragments. Of these 55 items, 32 were slab metate fragments which were distinguishable by their thickness and tabular look; the rest were indeterminate small pieces. All the metate artifacts were collected during the 1986 excavations.

#### Indeterminate Ground Stone

These are very small fragments that have a small ground area making it difficult to determine their function. Sullivan (1987) referred to them as manuports or milling stones, but in reality they are indeterminate ground stone fragments.

#### MANO SIZE AND CORN DEPENDENCY

At La Vega, it may be impossible to utilize this data in the debate over corn dependency and mano size (Lancaster 1984; Hard 1990; Hard and Nickels 1994; Mauldin 1993; Diehl 1996). These authors believe that mano size is a good indicator of corn dependency by prehistoric people. Adams (1999), on the other hand, states that mano size is more relevant to tool configuration and processing strategies.

No pollen washes were taken from the ground surfaces of the artifacts. The pollen (Appendix 3) and flotation (Appendix 1) samples collected were from the features that did not contain any ground stone, and the analytical results were negative with no prehistoric botanical or palynological remains. This makes it virtually impossible to know what food was being processed. Mean mano length was used to see how the whole manos would fit into Hard's (1990) model (if one mano had two use surfaces, both were used in the calculations). Mean mano length is 10.74 cm (n=5) with a standard deviation of 1.99 cm, and mean ground-surface area is 59.0 square centimeters with a standard deviation of 16.96 square centimeters. Both these parameters fall short of Hard's (1996) standard for corn dependency of 15 cm for the mean length, and 152 to 175 square centimeters for the ground-surface area, implying that the site occupants were not using corn. Along with the fact that both the botanical and palynological analyses were negative, it can only be suggested that these manos were used to process wild food resources.

Adams (1999), Wright (1993), and Stone (1994) all argue that ground stone morphology is not a good predictor of subsistence strategies. They believe that processing strategies and differing techniques are the reasons for variation in manos and metates through time. Some utilization of corn by site occupants cannot, therefore, be ruled out.

#### CONCLUSIONS

The ground stone from La Vega is a very small assemblage (n=88), which includes only three whole manos and one whole trough metate. Because La Vega is a multicomponent site ranging from Paleoindian to Pueblo, more variety of ground stone would be expected, especially from the Pueblo period. The small amounts of ground stone in these assemblages could be due to the fact that the Sullivan (1987) and Lentz (2000) excavations were restricted to the highway right-of-way. The 1976 surface collections by Speth near the rock outcrops were too restrictive to recover much ground stone from the site, much less a variety of these artifacts. Most of Sullivan's (1987) ground stone was collected from either the surface (n=39) or just below it in the stripping (n=37); eight ground stone fragments were found in Level 2.

Given the insufficient data and absence of botanical and palynological samples, the question still remains as to what was being processed at La Vega. The one-hand manos suggest wild food resources, whereas the trough metate implies that two-hand manos were also present. This is, however, all hypothetical. According to the approach of Adams (1999), Wright (1993), and Stone (1994), which asserts that morphology is not a reliable predictor of subsistence strategies, the ground stone should show different processing strategies along with differing techniques through time because this is a multicomponent site. There are, however, not enough whole ground stone artifacts in the La Vega collection to test these models.

# **CHAPTER 10**

# TEST RESULTS AND STABILIZATION PROGRAM

On December 1, 1999, Yvonne Oakes (principal investigator) and Stephen Lentz (project director) identified specific areas within the right-of-way in which cultural materials were destabilized through erosion (see Fig. 2). These materials, exposed during highway shoulder improvement, consisted primarily of concentrations of lithic artifacts. All stages of reduction are present, including formal and informal tools, and local and exotic material types. Five specific areas were identified. At the conclusion of the excavation portion of the project, the site was transit mapped.

#### Area 1

Area 1 is within the NMSHTD right-of-way, approximately 10 m south of the southernmost culvert. It consists of an artifact concentration threatened by braided erosion channels washing downslope from the east. It measures 10 m by 12 m (120 square meters, or 1,292 square feet). Area 1 was tested by means of a 1-by-1-m excavation unit (EU-1) and surface stripping.

**Excavation Unit 1.** This 1-by-1-m unit was excavated at 134N/200E parallel to the right-of-way fence, and 1.08 m east. It was placed at the head of an east-

meter 0 .5 99N/10E modern ground surface surface gravels Α Δ arroyo channel 0000 Stratum 1 Stratum 2 rodent burrow Stratum 3 auger test bedrock unexcavated

Figure 40. Profile of Excavation Unit 1.

flowing arroyo (see Fig. 2). EU 1 was excavated in three arbitrary levels. Sterile soil was encountered at 44 cm below ground surface (bgs). Three major strata were defined (Fig. 40). The fill was characterized by 5YR 5/4 reddish-brown clayey loam with small to medium-sized gravels. A small quantity of lithic artifacts was encountered throughout the fill. The base of the pit was augered to a depth of 64 cm bgs before bedrock was encountered.

Surface stripping. Thirteen 2-by-2-m units were used to test the surface for cultural remains. A grid was excavated from 127N 207E to 135N 207E (see Fig. 2). The amount of lithic artifacts recovered ranged from n=0 to n=47 per unit. The soil was 5YR 5/4 reddishbrown sandy clay with gravels. No features or artifact concentrations were encountered.

#### Area 2

Area 2 (see Fig. 2) is 50 m north of the southernmost culvert. There is a lithic artifact concentration in this location that is threatened by a west-flowing erosional channel. This area measures 6 m by 10 m (60 square meters, or 646 square feet). Two 1-by-1-m and one 1-by-2-m excavation units, and a series of 2-by-2-m surface excavations were used to evaluate this area.

**Excavation Unit 2.** This 1-by-1-m unit was placed at 200N/200E in an area of localized erosion (Fig. 41);

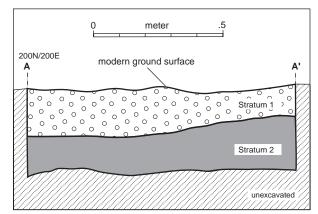


Figure 41. Profile of Excavation Unit 2.

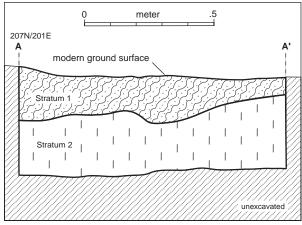


Figure 42. Profile of Excavation Unit 3.

it was 1.6 m east of, and parallel to, the right-of-way fence, and was excavated in three arbitrary levels. Artifacts were only encountered in the first level (n=3). The fill consisted of 5YR 5/4 reddish-brown sandy clayey loam with small to medium-sized gravels. Sterile soil was encountered at 50 cm bgs; the base of the pit was augered to 90 cm bgs.

**Excavation Unit 3.** EU-3 was placed at 208N/203E in an area of sheet wash (Fig. 42); it was 4.0 m east of, and parallel to, the right-of-way fence. This unit was excavated in four arbitrary levels to 60 cm bgs. No cultural materials were encountered.

**Excavation Unit 4.** This 1-by-2-m excavation unit was placed at 218N/203E, at the head of a small arroyo that is beginning to downcut the right-of-way shoulder. It was 2.6 m east of, and parallel to, the right-of-way fence. The unit was excavated in three arbitrary levels to a depth of 50 cm bgs. The fill was composed of compacted sandy loam with clay, increasingly compact

towards the bottom of the pit, where it was characterized by highly compacted pinkish nodules containing less than 1% gravels. Munsell readings for the first two levels were 5YR 5/4 reddish-brown, and 5YR 7/4 hard pink for the third level (Fig. 43). Lithic artifacts increased towards the base of the unit. Eleven artifacts were recovered from Level 1, fourteen artifacts from Level 2, and 23 artifacts from Level 4.

**Surface stripping.** An area measuring 11 m by 11 m, parallel to the fence and extending north from 218N to 209E, was surface stripped to 10 cm bgs (see Fig. 2). The surface stratum was composed of loose topsoil and vegetation overlying compact sandy 5YR 5/4 reddishbrown sandy clay with small to medium-sized gravels. The artifact count was generally low, with a maximum of 34 lithic artifacts recovered from grid 228N/201E. A fragmentary item of ground stone was recovered from 229N/208E. The easternmost grids contained six or fewer artifacts. No features or artifact concentrations were encountered.

# Area 3

Area 3 is 90 m north of the southernmost culvert (see Fig. 2). It consists of a lithic artifact scatter threatened by erosion. The total area of the concentration is approximately 10 m by 14 m (140 square meters, or 1,507 square feet). Data recovery at Area 3 consisted of excavating one 1-by-1-m and one 1-by-2-m excavation units, and surface stripping two areas measuring 9 m by 2 m.

**Excavation Unit 5.** This 1-by-1-m unit was placed at the head of a small drainage at 253N/202E (see Fig. 2). Located 2.6 m east of the right-of-way fence, EU 5 was excavated in three arbitrary levels, ending at 50 cm bgs. The soil was characterized, in the upper two levels,

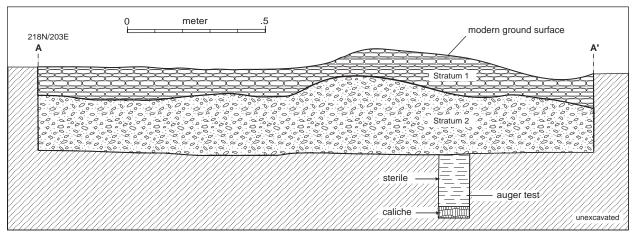


Figure 43. Profile of Excavation Unit 4.

as compact silty sand (5YR 5/4 reddish-brown), ending in a very hard sandy clay with caliche inclusions (5YR 7/4 pink) (Fig. 44). Lithic artifacts were present throughout the unit.

**Excavation Unit 6.** This 1-by-2-m unit was located at the head of a small drainage at 273N/201E (see Fig. 2). Located 1.48 m from the right-of-way fence, EU 6 was excavated in three arbitrary levels to 50 cm bgs (Fig. 45). All three levels were characterized by compact sandy clay (5YR 5/4 reddish-brown) with small to medium-sized gravels. No artifacts were encountered in this unit.

**Surface stripping.** Two areas were surface stripped in Area 3. The southernmost area was excavated in a single horizontal 10-cm level from 234N/202E to 247N/202E (see Fig. 2), and consisted of 18 contiguous 1-by-1-m grids. The soil was characterized by 5YR 5/4 reddish-brown loose topsoil with occasional vegetation. Artifact densities varied from zero to seven. No features or artifact concentrations were encountered.

The north area was excavated in a single horizontal 10-cm level from 262N/202E to 271N/202E and, like the south area, also contained 18 contiguous grid units (see Fig. 2). Reddish-brown 5YR 5/4 soil was encountered with sparse vegetation. Artifact densities were very low (zero to two). No features or artifact concentrations were encountered.

#### Area 4

Area 4 is a short distance to the south of the culvert near the middle of the site; it measures 6 m by 10 m (60 square meters, or 646 square feet), and consists of a con-

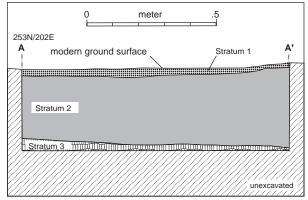


Figure 44. Profile of Excavation Unit 5.

centration of lithic artifacts that are actively eroding within the right-of-way (see Fig. 2). Area 4 was surface collected only. The collected area ranged from 289N/200E to 297N/200E and 296N/205E. Only four grids contained lithic artifacts: 295N/202E had four, and the remainder three.

#### Area 5

In Area 5, although there were only a few artifacts observed within the affected area (500 square meters, or 5382 square feet), the potential erosion is such that it will soon threaten adjacent areas of high artifact concentration (see Fig. 2). Area 5 was tested by means of one 1-by-2-m and one 1-by-1-m excavation units, and by surface stripping.

**Excavation Unit 7.** This 1-by-2-m unit was placed at the head of an arroyo at 345N/197E, parallel to and

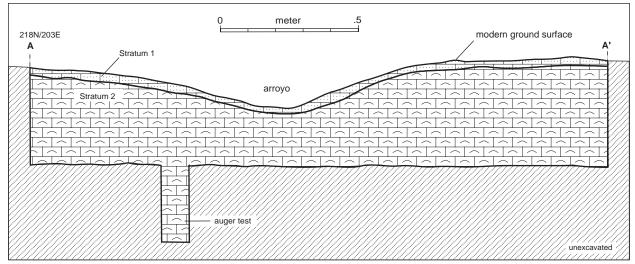


Figure 45. Profile of Excavation Unit 6.

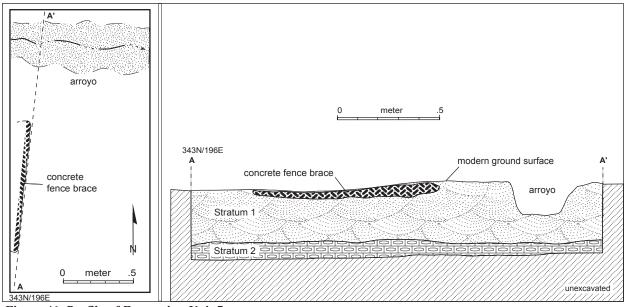


Figure 46. Profile of Excavation Unit 7.

1.3 m east of the right-of-way fence (see Fig. 2). EU 7 was excavated in three arbitrary levels to 45 cm bgs (Fig. 46). Two strata were defined: a sandy loam with clay (5YR 4/6 reddish-brown); and a culturally sterile, highly compacted soil with caliche inclusions (5YR 5/6 brown). Artifacts were relatively abundant throughout all levels (n=43 in Level 1; n=34 in Level 2).

**Excavation Unit 8.** This 1-by-1-m excavation unit was placed across an erosional area at 386N/189E, and was excavated in four arbitrary levels; the base was

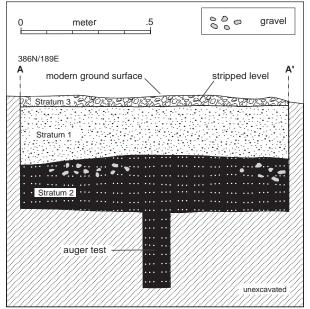


Figure 47. Profile of Excavation Unit 8.

augered to 70 cm bgs (Fig. 47). A total of 45 lithic artifacts were recovered throughout the levels. The fill was composed of sandy clay with loam (5YR 5/4 reddishbrown), ending in sterile compact sandy clay (5YR 6/4 light reddish-brown).

**Surface stripping.** Eight square meters (86 square feet), starting at 342N/199E to 347N/199E and contiguous with EU 7, were surface stripped (see Fig. 2). The first 10 cm of topsoil (5YR 5/4 reddish-brown) was scraped, and 66 lithic artifacts were recovered. A second area, starting at 354N/200E and ending at 359N/199E, was surface stripped. Twenty-eight noncontiguous grids were excavated, and 15 lithic artifacts were recovered. A third area was surface stripped to the north: a 1-by-12-m area starting at 370N/191E and ending at 379N/191E. Nine lithic artifacts were recovered. No features or artifact concentrations were encountered.

### EROSION CONTROL MEASURES

As outlined in the data recovery plan (Lentz 2000), the purpose of the La Vega project was to stabilize specific areas within the right-of-way that were threatening to disturb the archaeological integrity of LA 9075.

As described above, excavation units were purposively placed at the head of, or across, erosional channels, and then backfilled with straw bales. At the request of the environmental section of District 6, Milan, only straw free of noxious weeds was used. The straw-filled pits were then capped with backdirt. The 1-by-12-m trench at 191E/379N was filled with several yards of rock, and a porous wall was constructed to form a check dam against further arroyo downcutting (Fig. 48).

Nonvegetated areas were raked and seeded with a plant prescription recommended by Grady Stem, NMSHTD landscape architect. The seeding consisted of species indigenous to the area, including blue grama, sideoats grama, Indian ricegrass, alkali sacaton, and galleta grasses. The areas were raked, broadcast-seeded by hand, covered with straw (noxious-weed-free) mulch, and watered.



Figure 48. Site stabilization at La Vega.

# **CHAPTER 11**

# SUMMARY AND CONCLUSIONS

Archaeological investigations at LA 9075 (La Vega) produced data pertaining to a large multicomponent site with a lengthy occupational history. Through time, the site has kindled the interest of amateur and professional archaeologists alike. Among these were Victor Brown, a pothunter; John Speth, from the University of Michigan; the Research Section of the Museum of New Mexico; and the Office of Archaeological Studies. Brown made unauthorized collections; Speth, searching for a stratified Paleoindian site, collected and performed limited testing; Sullivan, from the Research Section, recovered data in advance of NMSHTD shoulder improvements; and the OAS listed it as an endangered site and undertook remedial stabilization work.

It is worth reiterating that the intent of the OAS 2000 excavations was not to perform data recovery with the goal of augmenting preexisting data, but to ensure that no cultural remains were further destabilized. This fell under the aegis of the Endangered Sites (ASSAPP) remediation program. Instead of identifying areas that would add to scientific information from previous projects, only eroded areas earmarked for stabilization were excavated. Although both Brown and Speth collected artifacts, and Speth excavated two shallow test pits on either side of the outcrop, all of the Museum's work was confined to the NMSHTD right-of-way, and no artifacts were removed from outside of the highway corridor. Therefore, only limited inferences can be made about the features and, by extension, site function outside of the right-of-way.

#### SUMMARY

Artifacts from all four activities were analyzed and are summarized in this report. A synthesis of the data analysis suggests that:

• Specialized analyses generated little substantive information. Obsidian and X-ray fluorescence analysis (Appendix 2) of the projectile points from both Paleoindian and Archaic periods produced inconclusive results, save for the fact that several

material sources were identified. These included obsidian and tachylite specimens obtained both locally and from as far as Las Cruces and Colorado. The pollen analysis failed to yield evidence of cultivated plants, or to provide objective evidence of prehistoric use of the features involving noncultivated plants. The same is true of the macrobotanical analysis of the floral data, which gave no evidence of prehistoric plant utilization. Radiocarbon data were limited to two highly unreliable dates.

- The largest artifact category on this site was the lithic assemblage, and, therefore, it received the greatest scrutiny. The ceramic analysis revealed a strong Pueblo II component, to which Pueblo Dully, Pueblo Félipé and Pueblo Zamora belong. This was, to an extent, expected, because Pueblo II was a time of general population expansion throughout the Southwest. The faunal analysis showed that most of the bone came from mediumto large-sized mammals. Several items were burned and concentrated in a pit affiliated with the Archaic (San Jose) component of the site. The ground stone analysis was particularly intriguing. Ground stone is presumptively cited as evidence of maize processing. However, Zamora's analysis contradicts this interpretation, and suggests that the morphology of these items is better suited to processing wild foods. The assumption that Pueblo populations were exclusively agriculturalists was again questioned, and raises the possibility that settlement during that period may not have been determined by variables other than suitability for agriculture.
- LA 9075 was reoccupied repeatedly through time for approximately the same two principal reasons: quarrying and hunting. Given this, it could be expected that the different groups occupying the same locale would leave similar archaeological deposits. This is, for the most part, confirmed by the data. The presence of Puebloan and historic groups could also be explained by many of the same fac-

tors. The importance of procuring raw materials from the San Andres chert quarry is demonstrated statistically in the lithic data: all of the expended cores (n=20) are from local San Andres chert.

- The abundance of manufacturing debris, particularly during the hunting and gathering component e.g., broken and discarded bifaces, rejuvenation and biface flakes, and projectiles broken in manufacture—suggests gearing-up activities typically associated with a logistical base.
- The founding population at La Vega was probably the Paleoindian of the Folsom period (9000 to 8000 B.C.). Cody Complex, Plainview and Meserve are also present. Plainview is early in the Paleoindian sequence, whereas Meserve is relatively late. Many view Midland and Meserve points simply as unfluted Folsom points (see Judge 1973 and others). As has been mentioned repeatedly, nearly all of the Paleoindian artifacts were removed from the site by Victor Brown, who later returned the fragmentary artifacts to the Museum of New Mexico. The largest data set containing diagnostic early materials was Brown's. Because they were out of context, interpretation of these artifacts was limited to morphological attributes and speculation with regard to function. However, this narrow range of analysis still proved informative. For example, artifacts from intermediate-stage biface and projectile point production supplied information on manufacturing trajectories. Discarded points, projectiles broken in manufacturing (particularly during the fluting process), and reworked artifacts provide data on this little known aspect of early lithic technology. The quantity of artifacts from this period suggests extended residency time for that group. In this collection, Paleoindian projectile points are manufactured almost exclusively from San Andres chert and local chalcedony, although one Folsom point originated in the Jemez Mountains. Middle to late Paleoindian material types are made from Jemez obsidian and chalcedony.
- The Paleoindian occupation was succeeded by Archaic populations. Transitional projectiles include Jay and Bajada point forms. During the Bajada phase, the projectile points are made primarily from basalt, although one Bajada point was sourced to the Jemez Mountains, one to Cochetopa, Colorado, and another to the Las Cruces area. Artifacts from the San Jose period represent a sizable component at La Vega. This stands to reason because the San Jose period was a time of expo-

nential population growth and expansion-a widely dispersed adaptation stretching from New Mexico to southern Colorado, south to the Mogollon Mountains and as far west as California. This Middle Archaic adaptation is widely distributed, stretching from New Mexico to southern Colorado, south to the Mogollon Mountains, and as far west as California. The material types used to produce San Jose projectile points can be attributed to a wide variety of sources, including the Jemez Mountains and the Las Cruces area. Contemporaneous with San Jose are the San Augustin projectile points, most of which seem locally manufactured from either San Andres chert or Grants obsidian. The Middle Archaic sees the highest use of Grants obsidian and other nonlocal materials. San Andres chert reaches its maximum usage during Armijo times. The Late Archaic appears to be the period of highest lithic resource diversity, with the greatest use of local chert and Jemez obsidian, and the second highest use of chalcedony, basalt and Grants obsidian.

- No projectile points were collected by Speth. His data indicate that material selection is mostly confined to local cherts and igneous types. Possible "exotics" include Jemez obsidian and Washington/Narbona Pass chert. Faunal data associated with putatively Archaic storage pits suggest the hunting of medium and small game (see Chapter 7). Ground stone, some of which is tabular, may indicate the processing of wild plant resources, such as Indian rice grass, or weedy plants from the goosefoot and amaranth families.
- The Archaic occupation at LA 9075 was followed by ephemeral Basketmaker III and Pueblo I occupations. Basketmaker III lithic artifacts consist primarily of three projectile points and Lino Gray sherds. Pueblo I artifacts are confined to pottery (primarily Red Mesa Black-on-white) and several possible arrow points. Pueblo II artifacts include projectile points, associated lithic debitage, and pottery. This small sample of ceramic artifacts was monitored in the field during the Sullivan and the OAS 2000 projects. A strong emphasis on Pueblo II ceramics is present in both data sets. The earliest ceramic type is Basketmaker III period Lino Gray, and the latest are the transitional Pueblo II-III types, such as Socorro Black-on-white and later Gallup Black-on-white. The ceramic artifact data suggest that the site was occupied during Pueblo II/Chaco Canyon times, when a general Pueblo expansion was seen throughout major portions of the

Southwest. The projectile points associated with the Pueblo component are of the typical side-notched variety, which are effective in hunting small- and medium-sized game.

# Settlement Patterns at La Vega: A Good Place to Hunt

### The Hunter and Gatherer Occupation

Location, setting, and functional artifact categories point to a hunting focus for a major component of LA 9075. In fact, the setting is truly optimal for hunting game. A natural corridor is provided by the La Vega floodplain. The Malpais lava flow to the east and the Zuni Mountains to the west form a natural "funnel" for migratory game. The La Vega outcrop extends further into the drainage and is higher than any of the adjacent formations, providing a perfect lookout for hunters seeking to exploit large herd migrations. Several hunting stands or blinds strategically placed within the outcrop testify to the opportunistic use of the natural terrain (see Fig. 25).

Typical hunting blinds and observation stands can consist of natural outcrops, tree platforms, brush, and dry-laid rock walls (Binford 1978; Gould 1968; Gould et al. 1971; Yellen 1976). At least two walls are present at LA 9075 that afford a view of the floodplain to the east; the summit of the outcrop, at Datum A, is one of the highest points in the area (see Figs. 1, 2, and 3). Raptors would frequently perch there, and observe the movements of potential prey. The site appears to have been consistently used as a logistical hunting locus by a number of groups, the earliest being Folsom (9000 to 8000 B.C.) and continuing through historic times. The Folsom component at LA 9075 is reflected in the projectile point assemblage (as adduced by those fragmentary items that were not carried off by Brown), and channel flakes. Folsom points were also being manufactured on-site from local materials (see Fig. 36).

# Man as Predator

With the loss of Pleistocene megafauna during the end of Clovis times, Folsom and later populations increasingly directed themselves to the hunting of migratory game, particularly *Bison antiquus*. With smaller game, traps, snares and poison can be used. However, different strategies must be used to hunt large game. These are numerous, and vary with the environment, type of game, and available technology. For example, in the classic ambush strategy, a hunter lies hidden near a place where game congregates-usually a water source or a trailand bushwhacks his prey. Another tactic has been named encounter/intercept (Binford 1978:169-171). In this hunting technique, a wide area is reconnoitered for herds or individual animals and information is gathered on the best time and location from which to launch an intercept. Other strategies include lighting fires or stampeding herds towards the hunters or off a cliff or steep arroyo (the so-called "bison jumps"). In game drives, hunters surround the herd, which is then funneled into a natural cul-de-sac, game traps, or pounds. This was the case at a Folsom type site (LA 8121) in northeastern New Mexico, where the end of a large arroyo was barricaded with large rocks. A herd of bison was stampeded down the arroyo and, unable to exit, they milled around or were "mired" (Steen 1955). This provided the opportunity for a band of Folsom hunters to kill approximately 32 animals by atlatl darts or thrusting spears (Agogino 1985; Lentz 2002; Meltzer et al. 2002; Steen 1955). This was no minor accomplishment, considering that a mature Bison antiquus weighs 3500 lb and can be 7.5 feet high at the shoulder. Compare this with the modern Plains buffalo (Bison bison) the biggest of which is a foot shorter and a 1000 lb lighter. It is no wonder that Paleoindian hunters, on foot and armed with stone weaponry, resorted to a variety of ruses to ensure success.

In a effort to apply ethnographic analogy to prehistoric big-game hunting, Reher (1977) provides data on buffalo hunting in historic times by Plains Indians groups. He reasons that hunting large herds required a great deal of intragroup cooperation and scheduling. However, several individuals could also kill a buffalo by pursuit on horseback or, if dismounted, by tracking and stalking. Judge (1973:128) reports that many of the settings found suitable for game traps were a function of the volcanic activity found in his research area of the central Rio Grande Valley:

As a result of this activity, there are numerous lava flows which terminate in "tongues", forming small, semi-circular enclosures. Although predating the Paleoindian occupation, these lava flows are not old enough to have eroded significantly, and still exhibit steep sides with prominent lava boulders. It would have been relatively easy to contain animals in any of these numerous enclosures, where they could have been killed from either above or below with minimal effort.

With the Malpais lava flow to the east, Paleoindian hunters at LA 9075 could have employed tactics similar to those described above. Hunters at La Vega are well positioned to have access to herds migrating in both directions (i.e., at the beginning of the migration, and at the return).

Steward (1955) has argued that those who hunt large game in migratory herds consist of composite bands. At the very least, it is a communal effort that involves active cooperation between hunters who must work together and participate in a previously conceived plan. George Frison (1978) has demonstrated that an arroyo bison kill, such as the one at Folsom, minimally requires one set of hunters to round up and drive the animals, and another set to be in position to kill them. This may also be done with some ritual, as evidenced by the red zigzag design painted on a bison skull found at the Folsom period Cooper bison kill site in northwest Oklahoma (Bement et al. 1997). Kill sites, butchering camps, logistical sites, and base camps are commonly associated with these hunting groups. However, lest we think that Paleoindian populations were exclusively organized around meat-eating, it is important to recall the generalized nature of their subsistence strategy, which also included a substantial reliance on foraging and collecting wild plant foods (Binford 1978; Gould 1968; Judge 1978; Stuart and Gauthier 1981; Yellen 1976).

As Speth noted, La Vega was surficial, and many artifacts were systematically removed. As a result, the OAS was left only a limited amount of information on site structure, and was obliged to rely on materials from surface collections. Yet these refractory data are not without explanatory value, and have led to some useful observations. For example, it is likely that the Folsom points broken in manufacture (Fig. 36), channel flakes, and rejuvenation flakes all reflect the activities taking place while the hunters attended their lookouts. As described at Eskimo hunting sites (Binford 1983) and hunting sites in the Jemez Mountains of New Mexico (Lentz et. al. 1986), hunters, during their long vigils, frequently engage in auxiliary activities. Among hunting groups, maintaining weapons and tools is a recurrent undertaking. At LA 9075, manufacturing projectiles, reworking broken points, hafting projectiles, whittling shafts-in short, the full range of repair and maintenance—was apparently thriving. The storage pits (Features 19-31) are most probably Archaic, and no bison bone was found in the small faunal assemblage. Although the Folsom period lithic assemblage and taskspecific features only provide a fragmentary picture of the local adaptation, they nonetheless suggest some of the earlier uses of the La Vega area.

At the end of the Paleoindian period, Archaic populations emerge as groups that manipulated higher life zones, were broad-spectrum, opportunistic hunters and gatherers, and eventually intensified food production. It seems as if Archaic populations developed in situ from the local Paleoindian adaptations, if Jay and Bajada points, which are arguably transitional, are any index. These types are present in the La Vega collection, and the majority are manufactured from local materials.

Demographically, Archaic groups tend to be organized in band populations. Larger macrobands are frequently associated with seasonal or semipermanent base camps, whereas smaller microbands utilized base camps of a more specialized or logistical nature. At La Vega, a probable base camp or special-use/logistical site was recorded, tucked away in flat areas between outcrops (see Fig. 25). Based solely on survey data, it is difficult to determine whether these locales constitute extended base camps, limited base camps, or other site types of the more logistical variety. During data recovery, the OAS study area was limited to the highway right-ofway. However, because the site extended outside of the right-of-way, it became possible to obtain some limited data on intrasite patterning. Among the recorded features were hearth rings, a roasting pit, diagnostic lithic artifacts, and debitage reduction areas, primarily from the San Jose and En Medio periods of the Oshara Tradition-roughly between 5500 B.C. and A.D. 400 (Irwin-Williams 1973). Debitage reduction areas are located on or just above bedrock, with limited depositional potential. Since diagnostic materials were removed postoccupationally, it is possible that some Paleoindian materials are intermingled with artifacts of other periods, forming a palimpsest.

Although significant qualitative differences exist between Paleoindian and Archaic subsistence strategies, analogous activities, particularly with respect to game hunting, were prevalent at this site. Whether earlier blinds or stands were reused or remodeled during the Archaic or later is impossible to determine. These features may in fact have been newly constructed, or extensively remodeled. More to the point, however, are the activities implied by these features. Activity areas were not immediately visible for the Folsom component; however, the distribution of observation loci and processing areas during the Archaic appears more promising. It has been noted (Binford 1978; Gould 1968; Yellen 1976) that butchering and processing of game typically occur away from, or out of sight of the main herd for fear of spooking the other animals. If this is in fact the case, then the relationships at La Vega between the blinds, kill sites, and butchering and processing locations are consistent with this model.

# The La Vega Hunting Model

In formulating a hypothetical model of the structure of a hunting system at LA 9075 (Fig. 49), a six-stage process

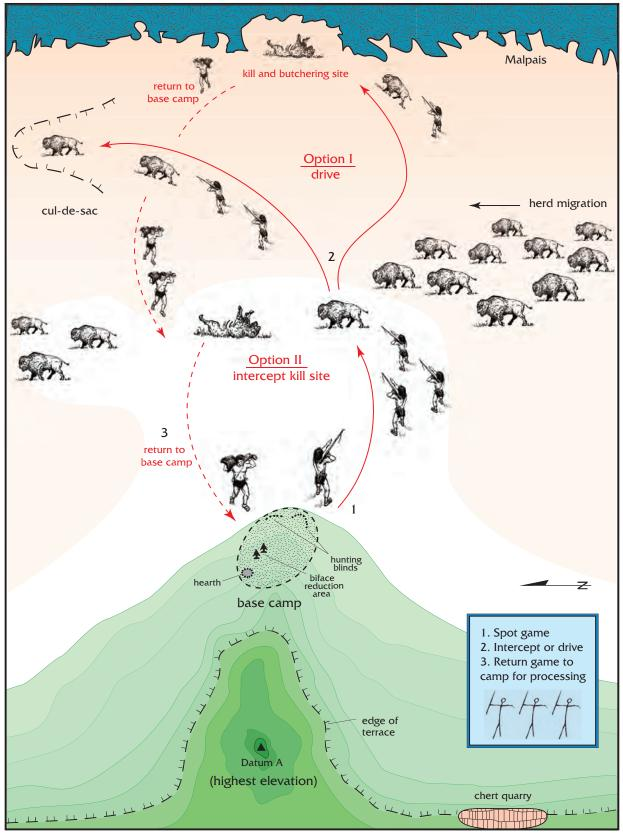


Figure 49. Structure of hunting system at La Vega.

was defined, with several alternative strategies or options:

- (1) locating the best hunting spot,
- preparing and maintaining or curating the necessary weaponry (may include quarrying materials to manufacture new tools),
- (3) detecting game from the observation loci,
- (4) engaging the game,
- (5) butchering the game, and
- (6) processing the game.

In the initial stages (1-2), base camps and lookouts are set up, and weaponry is readied. When game is spotted (3), the hunt begins. Depending on whether a drive or an intercept strategy is used, butchering could take place at the kill location, or game could be partly butchered and processed at a base camp (see Fig. 25). In Option I, used with a drive strategy, the animals are driven onto the lava flow or into a trap, dispatched, then dismembered for transport to the base camp. Option II describes the intercept strategy, in which the target is encountered, felled, and transported (either fully or partly disarticulated) back to the base camp in "meat packages" or "filleted meat masses." During this initial stage of butchering, the animals were cut open, and the favorite pieces removed (tongues, brains, and stomach contents), along with the major meat parts (probably forequarters, hindquarters, and backstraps). At the Folsom site, the butchers were very selective, leaving behind the rib sections, for example, where many projectile points were lodged. As stages 1-3 depict, each involves movement to and from the objective, and calculated logistical displacement. During the final stage (6) the game is processed for consumption and usable elements are extracted from the animal (hides, tendons and ligaments, bones for tools, etc.). The first step is probably to cut apart the animal and separate the major parts. The front and rear legs are separated from the carcass at the joints. It is typical to cut the meat into strips and hang it up to dry. Long bones and the crania are usually smashed for marrow extraction, or to remove the tongue and brains.

During their long tenure at La Vega, Archaic hunters apparently emulated their earlier counterparts in systematic repair and maintenance activities. This is reflected in the lithic assemblage, in which broken projectiles, biface flakes, rejuvenation flakes, and reworked points are prominent. Recycling projectile points seems to be the hallmark of most hunting groups. Reusing a found tool makes intuitive sense—the raw material has already been selected and prepared. Creating "knockoffs" may simply be a matter of skillful flake removal. At LA 9075, other signs of hunting activities include burned bone present in the faunal data, and storage facilities. These pit features could not be directly dated, but are probably Middle Archaic, from the San Jose phase.

Characteristic of mobile groups is the tendency to transport curated lithic raw materials to manufacture tools and projectiles. By implication, mobility can be inferred by the presence of exotic material types in the Paleoindian and Archaic assemblages, and in the Cody Complex materials. This characteristic "mapping onto" the landscape would suggest that the occupants of La Vega tended to schedule their activities to coincide with herd movements. Embedded in this strategy is the incentive of the San Andres chert quarry, an on-site source for restocking lithic materials (Fig. 50; and see Fig. 38). A similar strategy was noted for the Archaic residents of the Otowi site (LA 51912), where part of the seasonal round involved late summer to early fall hunting in the Jemez Mountains, in combination with lithic procurement at the Jemez obsidian quarries (Lentz 1991:65).

Site location and the distribution of features and artifacts at LA 9075 suggest that the site was selected by diverse Paleoindian and Archaic groups to hunt game and to quarry lithic materials. The location of the La Vega outcrop, which juts into the floodplain (and presumably the migration corridor), provides an optimal spot for scouting and hunting medium and large game. The observation features, stands, and blinds recorded at LA 9075, although not prescriptively Paleoindian or Archaic, were most certainly used for this purpose. A number of variables combine to support a hunting focus, including setting and location, and the specialized nature of many of the features and activity areas. By comparing these data to the ethnographic record, it seems that a fairly wide range of hunting activities and tactics are indicated. As described earlier, these may include ambush and encounter, or organized drives onto the Malpais lava flow.

# The Pueblo Component

Prehistoric Pueblo groups are well represented at LA 9075, particularly the Pueblo II period and perhaps early Pueblo III period (A.D. 900 to 1300). Pueblo I sherds are present on the site, but are nonaggregated except for a small concentration north of Casa Estebaño (see Fig. 2). A possible basketmaker component may be present along the eastern site margins, but this has not been verified. However, a hiatus during Basketmaker-Pueblo I times seems to be prevalent on many Anasazi sites with long occupational sequences.

Ceramic artifacts from Pueblo Dully, Pueblo Félipé, and Pueblo Zamora all suggest a mineral paint, middle to late Pueblo II occupation. This would conform with



Figure 50. View from quarry of plain past Datum A, looking northeast to Mt. Taylor.

the settlement system postulated for that period, in which the expansion of San Juan Basin populations was at its height, although the motives for this particular site location are uncertain, and may involve a preference for hunting over farming. It is likely that several of the geometric and anthropomorphic petroglyphs east of Datum A are associated with this occupation (Fig. 51).

The agricultural focus of Pueblo groups is well documented, but it is possible that the Pueblo lifestyle has been over-stereotyped, and that corn-dependency of pueblo dwellers has been emphasized to the exclusion of other pursuits. All other things being equal, there is no compelling evidence to suggest that, at LA 9075, the Anasazi were less mobile than their predecessors, while they practiced limited horticulture or agriculture or both. The evidence includes a possible fieldhouse associated with Pueblo Félipé, and reasonably arable land in the vicinity. For heuristic purposes, however, suppose there was actually no evidence of agriculture in the Anasazi sites at LA 9075. Considering a hypothetical alternative presumes that Pueblo II groups settled at the La Vega location for approximately the same reasons as the preceding Paleoindian and Archaic populations-access to lithic resources and game. This concept is rooted in the ecologically driven assumption that, given identical variables, most populations, whether sedentary or agricultural, will behave similarly. These expectations were tested at sites considered nondiagnostic lithic scatters

along a 216-mile corridor from Bernalillo to Clovis, New Mexico. The assumption tested was that Archaic sites would demonstrate a "curated" or efficient technology and that Pueblo sites would present an "expedient" technology (Bamforth 1986, 1989; Kelly 1988, among others). This hypothesis was shown to be, at least in this study, unreliable. Under similar conditions (in this case the critical variable was mobility) the lithic assemblages of both the hunting and gathering and sedentary study groups were isomorphic (Harlan et al. 1986). In this study, it was inferred that sedentary agriculturalists, placed in a hunter-gatherer context, behave as hunter-gatherers. This is not to suggest that behavior is independent of culture. Behavior, modified by biology (or the other way around), is the primary ingredient of culture. Yet subsistence practices tend to operate outside of the cultural framework, and can therefore be amenable to the types of generalizations preferred by social science. At LA 9075, whether the cultigens were an important part of the Pueblo component or not, it is reasonable to surmise that hunting played an important economic role. Ethnographic studies, artifact assemblages at Pueblo sites, and even petroglyphs, stress the central role of hunting in prehistoric societies. There are significant selective advantages to the sudden infusion of high-biomass protein into a diet dominated by plants. But it is not our intention to debate the relative merits of hunting versus farming. In the La Vega model, the presumptive nature of domesticated crop dependency by Pueblo groups is questioned. This speculation probably overreaches the limits of the data to make a point incomplete excavation data makes it impossible to calculate the extent of their reliance on agriculture. Let us conclude by assuming that hunting played an important role during the Pueblo period at LA 9075, as evidenced by the probable reuse of hunting-oriented features, projectile points, and related lithic technology recovered during the project.

#### The Historic Period

The historic period at LA 9075 dates from sometime before the turn of the century to the present. The most



Figure 51. Petroglyphs associated with Pueblo II occupation of La Vega.

conspicuous historic feature is the foundation of a probable *rancho*, dubbed Casa Estebaño (Figs. 20 and 21). The absence of excavation data makes it impossible to determine whether or not this structure was a remodeled pueblo. Its temporal affiliation is based primarily on room size, the size of the construction elements in the foundation (large), and the placement of a distinctly Hispano-European style corner hearth. Modifications may have been made to the immediate catchment system (the check dam made of boulders), the possible corral at Pueblo Dully, and petroglyphs depicting a traintank hybrid, and letters of the alphabet ("A" and "D") recorded east of Datum A.

Again, it would not come as a great surprise if the Spanish sheepherders or Anglo settlers were shooting game from the shelter of the outcrop—numerous expended rifle cartridges litter the site. Some of the construction elements at the lowermost blind appear to have a historic appearance, and this feature may have doubled as a sheep or lamb pen. No shells were found in the vicinity of these features. Can scatters from the 1950s, and more recent dumping episodes, testify to the ongoing use of this location.

#### CONCLUSIONS

When all the elements from the numerous La Vega projects assembled, a picture emerges that is, in many respects, consistent with many of the earlier evaluations (Stewart Peckham, pers. comm. 1995; Curtis Schaafsma, pers. comm. 1994; John Speth, pers. comm. 1996; Richard Sullivan, pers. comm, 1987). The initial expectation that the site is dominated by quarrying, and that the features would reflect a greater array of activities, is generally borne out by the artifact data.

The original methodological framework proposed by Sullivan (1987)-dividing the site into two large activity areas-could not be implemented in the field and only partly addressed in the findings. Principally, the OAS studies were confined to the right-of-way. Lack of controlled provenience data compelled us to analyze the lithic data as a homogeneous unit, and it was not possible to identify any consistent spatial patterning within a dominant artifact category. Luckily, the data recovery plan, as it was initially conceptualized, conformed surprisingly well to the methodology needed for this assemblage-based analysis. Initially, this perfunctory overview of the site suggested two broad activity areas-one associated with the San Andres chert quarry, the other with the outcrop and related residential and logistical loci. A general trend was identified that suggested three principal activities were occurring repeatedly at this site: quarrying, hunting, and horticulture. Later, during the historic period, activities tended to concentrate around sheepherding and hunting.

The composite record at La Vega shows a pattern of systematic use and abandonment over an extensive period. This lengthy occupational history at La Vega provides a unique opportunity to document diachronic change through time at a specific site location, and the extent to which different cultures manipulated similar environments. The proposed chronological sequence at La Vega mirrors a timeline that is replicated in many other northern Anasazi sites with similarly lengthy occupational sequences. The very early Paleoindian populations, such as Clovis, are rarely visible, leaving Folsom as the first major founding population. Next, a light Cody Complex (primarily Eden) is followed by a strong San Jose and En Medio presence (during this major time of Archaic expansion). There is little Basketmaker III and Pueblo I, but high frequencies of Pueblo II (during this period of Pueblo expansion), and few Pueblo III-V materials. Later, historic sheepherding is seen, spreading from the margins of the Navajo reservation, the Acoma province, and the growing Spanish-American pastoralist community. Finally, there occurs a light veneer of historic and modern materials. Although activities may have shifted through time (hunter and gatherer base camp, Pueblo residential site, and historic rancho), La Vega remained a good place to hunt.

Perhaps the most important contribution of the La Vega data is the information on prehistoric settlement and subsistence patterns, particularly early hunting systems, extractive activities, and data on fluted-base projectile point manufacture. Of equal importance was the opportunity provided to the OAS to recover substantial data from a site that seemed, at first, moribund. Multicomponent sites such as LA 9075 have the potential to provide important insights into the dynamics of prehistoric economic systems as they express themselves through time at a single site location.

Finally, there is a maxim in the profession that holds that archaeology is essentially a destructive process. Certainly, that is the case of irresponsible archaeology. La Vega is a vivid example of the danger of unsystematic artifact removal, by both unauthorized collectors and unconcerned archaeologists. The shopworn term "fragile and irreplaceable resources" is acutely appropriate in this project where, in many instances, critical information was lost. We hope that we have, by combining and reconstructing large portions of the missing data, taken some measures towards reconciling the issue, and that this work will stimulate further research in the field of conservation and stabilization.

# **REFERENCES CITED**

Adams, Jenny L.

1999 Refocusing the Role of Food-Grinding Tools as Correlates for Subsistence Strategies in the U.S. Southwest. *Kiva* 64(3):475-498.

Agogino, George

1985 The Amateur Involvement in the Discovery of the Folsom Type Site. *The Chesopiean* 23:2-4.

Amick, Daniel S.

1997 Folsom Collections from the La Vega Site in West Central New Mexico. *Current Research in the Pleistocene* 14:1-3. Center for the Study of the First Americans, Chicago.

Amsden, Charles W.

1989 Two Parcels in El Malpais National Conservation Area for Albuquerque Bureau of Land Management. Office of Contract Archeology, Report 185-411A. University of New Mexico, Albuquerque.

Bamforth, Douglas B.

- 1986 Technological Efficiency and Tool Curation. *American Antiquity* 51:38-50.
- 1989 Settlement, Raw Material, and Lithic Procurement in the Central Mojave Desert. Journal of Anthropological Archaeology 9:70-104.

# Beal, John D.

1976*Cultural Resource Evaluation in the Malpais Recreation Area*. School of American Research, Report 16. Santa Fe.

Bement, Leland C., Marian Hyman, Michael Zdensky, and Brian J. Carter

1997 A Painted Skull from the Cooper Site: A Folsom Bison Kill in NW Oklahoma. *Current Research in the Pleistocene* 14:6-9.

Binford, Louis R.

1978 *Nunamiut Ethnoarchaeology.* New York, Academic Press.

1983 Dimensional Analysis of Behavior and Structure: Learning from an Eskimo Hunting Stand. In *Working at Archaeology*. New York, Academic Press

Broster, John B.

1982 *Timber Sale and Forest Development Areas on the Pueblo of Acoma.* Bureau of Indian Affairs, Albuquerque.

Brugge, David M.

1983 Navajo Prehistory and History to 1850. In Handbook of North American Indians, vol. 10, edited by A. Ortiz. Smithsonian Institution, Washington D.C.

Callahan, Errett

1979 The Basics of Biface Knapping in the Eastern Fluted Point Tradition: A Manual for Flintknappers and Lithic Analysts. *Archaeology of Eastern North America* 7(1):1-179.

Chapman, Richard C., and Jeanne A. Schutt

1977 Methodology of Lithic Analysis. In Archeological Investigations in Cochiti Reservoir, New Mexico, vol. 2, Excavation and Analysis, 1975 Season, edited by R.C. Chapman and J. V. Biella, pp. 83-96. Office of Contract Archeology, University of New Mexico, Albuquerque.

Chavez, Fray Angelico

1979 Genizaros. In *Handbook of North American Indians*, vol. 9, edited by A. Ortiz, pp. 198-200. Smithsonian Institution, Washington D.C.

Clifton, D.

- Areas A, C, J, and a Stockpile Area, Project SP-3-77 (873) on Acoma Tribal Lands. New Mexico State Highway Department, Santa Fe.
- 1984 An Archaeological Survey along State Road 117 Southeast of Grants, Cibola County, New Mexico. New Mexico State Highway Project

SP-3-77-873. New Mexico State Highway Department, Santa Fe.

Cordell, Linda S.

1984 *Prehistory of the Southwest*. Academic Press, New York.

Diehl, Michael W.

1996 The Intensity of Maize Processing and Production in Upland Mogollon Pithouse Villages, A.D. 200-1000. *American Antiquity* 61(1):102-115.

Dittert, Alfred E., Jr.

1959 Culture Change in the Cebolleta Mesa Region. Central Western New Mexico. Ph.D. dissertation, University of New Mexico.

Dittert, Alfred E., Jr., Jim J. Hester, and Frank W. Eddy

1961 An Archaeological Survey of the Navajo Reservoir District, Northwestern New Mexico. Monograph 23, School of American Research and the Museum of New Mexico, Santa Fe.

Doleman, William H.

 1990 El Malpais National Conservation Area, 1989 Archaeological Survey: Summary Report. Office of Contract Archeology Report 185-407. University of New Mexico, Albuquerque.

Dozier, Edward P.

1970 *The Pueblo Indians of North America*. Holt, Rinehart and Winston, New York.

# Eggan, Fred

 1979 Pueblos: Introduction. In *Handbook of North* American Indians, vol. 9, edited by A. Ortiz, pp. 224-235. Smithsonian Institution, Washington D.C.

Frison, George C.

1978 *Prehistoric Hunters of the High Plains*. Academic Press, London and New York.

### Groody, Kathleen

- 1982 Survey and Testing along NM State Road 117: The York Ranch Project. Laboratory of Anthropology Notes No. 291. Museum of New Mexico, Santa Fe.
- 1987 Investigations of Cultural Sites on Proposed Right-of-way Easement of New Mexico State Road 117. Laboratory of Anthropology Notes No. 361. Museum of New Mexico. Santa Fe.

Gould, Richard A.

1968 Living Archaeology: The Ngatatjara of Western Australia. Southwestern Journal of Anthropology 24(2):101-122.

Gould, Richard A., Dorothy A. Koster, and Anna H.L. Sontz

1971 The Lithic Assemblage of the Western Desert Aborigines of Australia. *American Antiquity* 36(2):149-168.

Hackett, Charles W. (editor)

1942 Revolt of the Pueblo Indians of New Mexico and Otermin's Attempted Reconquest, 1680-1682. Translated by Charmion C. Shelby. University of New Mexico Press, Albuquerque.

Hard, Robert J.

1990 Agricultural Dependence in the Mountain Mogollon. In *Perspectives on Southwestern Prehistory*, edited by P.E. Minnis and C.L. Redman, pp. 135-149. Westview Press, Boulder.

Hard, Robert J.

1994 Agricultural Intensification in the Sacramento Mountain of South Central New Mexico. Paper presented at the 59<sup>th</sup> Annual Meeting of the Society of American Archaeology, Anaheim.

Hard, Robert J. and D. Nickels

1994 The 1993 University of Texas at San Antonio Excavation at LA 89652, The Tortolita Canyon Site. Center for Archaeological Research, University of Texas at San Antonio.

Hard, Robert J., Raymond P. Mauldin, and Gregory R. Raymond

1996 Mano Size, Stable Carbon Isotope Ratios, and Macrobotanical Remains as Multiple Lines of Evidence of Maize Dependence in the American Southwest. *Journal of Archaeological Method and Theory* 3(4):253-318.

Harlan, Mark E., Stephen C. Lent, John C. Acklen, Kurt F. Anschuetz, John B. Broster, James L. Moore, and Bradley J. Vierra

1986 Archeological Investigations for the Eastern Interconnection Project. Public Service Company of New Mexico, Albuquerque.

Hayden, Brian

<sup>1979</sup> Paleolithic Reflections: Lithic Technology and

*Ethnographic Excavations among Australian Aborigines.* Australian Institute of Aboriginal Studies. Humanities Press, New Jersey.

Irwin-Williams, Cynthia

1973 *The Oshara Tradition*. Contributions in Anthropology 5(1). Eastern New Mexico University, Portales.

Irwin-Williams Cynthia, and C. V. Haynes

1970 Climatic Change and Early Population Dynamics in the Southwestern United States. *Quaternary Research* 1:59-71.

Jenkins, Myra E., and Albert H. Schroeder

1974 *A Brief History of New Mexico*. University of New Mexico Press, Albuquerque.

Judge, William J.

- 1973 *The Paleoindian Occupation of the Central Rio Grande Valley, New Mexico.* University of New Mexico Press, Albuquerque.
- 1974 Early Man: Plains and Southwest. In Handbook of North American Indians, vol. 3, edited by W. Sturtevant. Smithsonian Institution, Washington D.C.
- 1979 The Paleoindian and Basketmaker Periods: An Overview and Some Research Problems. In *The San Juan Tomorrow*, edited by F. Plog and W. Wait, pp. 5-58. National Park Service, Southwest Region, Santa Fe, New Mexico.

Kelly, Robert L.

1988 The Three Sides of a Biface. *American Antiquity* 53:717-734.

Kidder, Alfred V.

1927 Southwestern Archaeological Conference. *Science* 66:480-491.

Lancaster, James W.

1984 An Analysis of Manos and Metates from the Mimbres Valley. M.A. thesis, University of New Mexico, Albuquerque.

Lentz, Stephen C.

1991 The Excavation of a Late Archaic Pit Structure (LA 51912), near Otowi, San Ildefonso Pueblo, New Mexico. Archaeology Notes No. 52, Research Section, Laboratory of Anthropology, Museum of New Mexico, Santa Fe.

- 2000 A Data Recovery Plan for LA 9075, Along NM
   53, Cibola County, New Mexico. Archaeology
   Notes 270, Office of Archaeological Studies, Museum of New Mexico, Santa Fe.
- 2002 The Monitoring of the Folsom Type Site (LA 8121) During the Installation of a Game Fence. Report to the State Land Office, Santa Fe, New Mexico.

Lentz, Stephen C., Mark E. Harlan and Gale McPherson

1986 Preliminary Results of an Archaeological Survey in the Jemez Mountains of New Mexico for the Public Service Company of New Mexico's OJO Line Extension Project. Draft copy on file, Public Service Company of New Mexico, Albuquerque.

Mauldin, Raymond

1993 The Relationship between Groundstone and Agricultural Intensification in Western New Mexico. *Kiva* 58(3):317-330.

Maker, H. J., C. W. Keetch, and J. U. Anderson

- 1974 Soil Association and Land Classification for Irrigation, Valencia County. Agricultural Experiment Station Research Report 267. New Mexico State University, Las Cruces.
- Meltzer, David J., Lawrence C. Todd, and Vance T. Holliday 2002 The Folsom (Paleoindian) Type Site: Past
- Investigations, Current Studies. American Antiquity 67(1):5-36.

Nichols, Robert L.

1946 McCarty's Basalt Flow, Valencia County, New Mexico. In *Bulletin of the Geological Society* of America 57:1049-1086.

Office of Archaeological Studies

1994a Standardized Ground Stone Artifact Analysis: A Manual for the Office of Archaeological Studies. Archaeology Notes 24b, Office of Archaeological Studies, Museum of New Mexico, Santa Fe.

Office of Archaeological Studies

1994b Standardized Lithic Artifact Analysis: Attributes and Variable Code Lists. Archaeology Notes 24c, Office of Archaeological Studies, Museum of New Mexico, Santa Fe.

Reher, Charles A.

1977 Adaptive Process on the Shorthair Plains. In

*For Theory Building in Archeology*, pp. 13-40, edited by L.R. Binford. Academic Press, New York.

Ruppé, R. J.

1953 Acoma Archaeology: A Preliminary Report of the Final Field Season in the Cebolleta Mesa Region, New Mexico. *El Palacio* 69(7):259-273.

Schroeder, Albert H.

1979 Pueblos Abandoned in Historic Times. In Handbook of North American Indians, vol. 9, edited by A. Ortiz, pp. 236-254. Smithsonian Institution, Washington D.C.

# Simmons, Marc

1979 History of Spanish Pueblo Relations to 1821.
In *Handbook of North American Indians*, vol. 9, edited by A. Ortiz, pp. 178-193. Smithsonian Institution, Washington D.C.

# Spicer, Edward

1962 *Cycles of Conquest.* University of Arizona Press, Tucson.

# Steward, Julian

1955 Theory of Culture Change: the Methodology of Multilinear Evolution. University of Illinois Press, Urbana.

# Stone, Tammy

1994 The Impact of Raw Material Scarcity on Ground Stone Manufacture and Use: An Example from the Phoenix Basin Hohokam. *American Antiquity* 59(4):680-694.

Stuart, David E., and Rory P. Gauthier

1981 Prehistoric New Mexico. Background for Survey. Edited by T. Merlan. Historic Preservation Bureau, Santa Fe.

Sullivan, Richard B.

1987 A Research Design for the Mitigation of LA 9075, the La Vega Site, along NM 53, Cibola County, New Mexico. Laboratory of Anthropology Notes No. 360, Museum of New Mexico, Santa Fe. n.d. Field notes from LA 9075. On file at Office of Archaeological Studies, Museum of New Mexico, Santa Fe.

# Tainter, Joseph A. and David "A" (sic) Gillio

1980 *Cultural Resources Overview: Mt. Taylor Area, New Mexico.* USDA Forest Service, Southwestern Region, Albuquerque, and U.S. Bureau of Land Management, New Mexico State Office, Santa Fe.

Tuan, Yi Fu, Cyril E. Everard, Jerold G. Widdison, and Iven Bennett

1973 *The Climate of New Mexico.* State Planning Office, Santa Fe.

Vierra, Bradley J.

1980 A Preliminary Ethnographic Model of the Southwestern Archaic Settlement System. In *Human Adaptations in a Marginal Environment: The UII Mitigation Project*, edited by C.A. Reher, pp. 217-278. Office of Contract Archeology, University of New Mexico, Albuquerque.

# Vierra, Bradley J. and Kurt F. Anschuetz

- 1985 Testing Procedures and Research Design for the Coors Road Site, Bernalillo County, New Mexico. Laboratory of Anthropology Notes No. 345, Office of Archaeological Studies, Museum of New Mexico, Santa Fe.
- Wright, Mona
- 1993 Simulated Use of Experimental Maize Grinding Tools from Southwestern Colorado. *Kiva* 58(3):345-355.

Wilmsen, Edwin N.

1968 Functional Analysis of Flaked Stone Artifacts. *American Antiquity* 33:156-161

Yellen, John E.

1976 Settlement Patterns of the !Kung: An Archaeological Perspective. In *Kalahari Hunter-Gatherers: Studies of the !Kung San and Their Neighbors*, edited by Richard B. Lee and Irven DeVore, pp. 47-72. Harvard University Press, Cambridge.

# **APPENDIX 1**

# **FLOTATION ANALYSIS**

FLOTATION FROM LA VEGA (LA 9075), A LARGE MULTICOMPONENT SITE SOUTH OF GRANTS, NEW MEXICO
Submitted to: Jeff Boyer Museum of New Mexico Laboratory of Anthropology Research Section Box 2087 Santa Fe, New Mexico 87504
Submitted by: Mollie S. Toll Castetter Laboratory for Ethnobotanical Studies Department of Biology University of New Mexico Albuquerque, New Mexico 87131
February 15, 1988 CASTETTER LABORATORY FOR ETHNOBOTANICAL STUDIES, TECHNICAL SERIES #220

Excavations in the right-of-way of NM State Highway 53, between San Rafael and Zuni south of Grants, investigated an extensive site with Paleo-Indian, Archaic, Basketmaker, Anasazi, and historic components. Although 56 collection or testing loci were identified, few of these areas contained actual features. Flotation samples were collected from Loci 16, 18, 19, and 31, with the hope of identifying which features were cultural, and what their function may have been. To complicate our ability to answer these questions, we know that the Highway Department practiced burning for weed control along the road margins. Ordinarily, carbonization is one of the few reliable clues as to affiliation of botanical remains with cultural activity, in shallow, disturbed sites.

The 18 soil samples collected during excavation were processed at the Laboratory of Anthropology by the simplified "bucket" version of flotation (see Bohrer and Adams 1977). No record can be located of the volume of soil processed for each sample, but it presumably averaged about one liter. Each sample was immersed in a bucket of water, and a 30-40 second interval allowed for settling out of heavy particles. The solution was then poured through a fine screen (about 0.35 mm mesh) lined with a square of "chiffon" fabric, catching organic materials floating or in suspension. The fabric was lifted out and laid flat on coarse mesh screen trays, until the recovered material had dried. Each sample was sorted using a series of nested geological screens (4.0, 2.0, 1.0, 0.5 mm mesh), and then reviewed under a binocular microscope at 7-45x. Heavy materials that sunk to the bottom of the bucket were dried and saved; these were also examined under the microscope, for each sample.

None of the flotation samples contained sufficient charcoal for

84 LA 9075

1

identification of a 20 piece sample. Five samples of charcoal were collected during excavation for carbon-14 dating; each was first examined as to taxonomic composition, in order to distinguish wood species with C-3 or C-4 metabolic pathways. Each piece was snapped to expose a fresh transverse section, and identified at 45x.

#### RESULTS

The La Vega flotation samples were remarkably unproductive of botanical remains, cultural or otherwise. Locus 16 was the only sampled provenience to produce any floral materials whatever. The area of this rock alignment with postholes harbored both very old and very recent artifacts: an early Archaic projectile point (Jay phase, 5500 - 4800 BC) and part of a pair of Navajo sheep shears. Floral remains in sample #141 included seeds of two species of goosefoot, and seeds and a capsule lid of Russian thistle (Table 1). We know that the burned material at Locus 16 derives from relatively recent activity rather than the Archaic because several of the Russian thistle seeds are completely carbonized, and this plant was not introduced to this part of the Southwest till sometime in the late 19th century. Burning at Locus 16 could result from a Navajo sheepherder (who was fond of old projectile points), or from recent weed clearance. A single piece of charcoal from this provenience was coniferous (Table 2), consistent with the surrounding vegetation.

Locus 18 was a possible fire pit containing no diagnostic artifacts and no charcoal suitable for dating. The two flotation samples (#54, 55) held no seed remains.

2

Table 1. Flotation Results, La Vega (LA 9075).

Sample Cl	henopodium sp.	<u>Chenopodium</u> berlandieri	<u>Salsola kali</u>	TOTAL SEEDS
#141 Locus 16	3	4	5*	12
#54 Locus 18 Burned pit	0	0	0	0
#55 Locus 18 Burned pit	0	0	0	0
#192 Fea. 19a1 Mealing b	in O	0	0	C
#194 Fea. 19a2 Storage bi	in O	0	0	0
#669 Fea. 19a3 Storage bi	in O	0	0	0
#224 Fea. 19b Storage bir	n 0	0	0	0
#230 Fea. 19b Storage bir	n 0	0	0	0
#648 Fea. 19c Storage bir	n 0	0	0	0
#701 Fea. 19d2 Pit	0	0	0	0
#638 Fea. 19e Storage bin	n 0	0	0	0
#692a Fea. 19f Shallow ba	asin O	0	0	0
#692b Fea. 19f Shallow ba	asin O	0	0	0
#692c Fea. 19f Shallow ba	asin O	0	0	0
#719 Fea. 19g Burned pit	0	0	0	0
#720 Fea. 19g Burned pit	0	0	0	0
#754 Fea. 19h Shallow bas	sin O	0	0	0
#726 Fea. 19h Shallow bas	sin 0	0	0	0
#235 Fea. 31 Unburned pit	t O	0	0	0
#159 Fea. 31 Unburned pit	t. O	0	0	0

\* Some seeds burned; unburned capsule lid also present.

		Pinus	edulis	Undeter	mined conifer
FS	Locus	#	%	#	%
<b>#7</b> 0	16			1	100%
<b>#19</b> 5	19a			5	100%
#636	19e	6	29%	15	71%
#216	31	1	11%	8	89%

Table 2. Taxonomic Composition of Charcoal Samples, LA 9075 (La Vega).

Locus 19 contained several features designated as fire or storage pits, as well as an Archaic projectile point dating to the San Jose phase (3200 - 1800 BC). Flotation samples were examined from a mealing bin (#192), storage bins (#194, 669, 224, 230, 648, and 638), a burned pit (#719 and 720), and pits or basins of undetermined function (#701, 692, 754, and 726), but none contained any identifiable floral remains. Charcoal from the mealing bin and one of the storage bins was coniferous (#195), and a second storage bin had coniferous charcoal that included pinyon (#636).

Two flotation samples (#235 and 159) were examined from Locus 31, thought to be a storage pit. No seeds or other floral materials were found in either sample. Charcoal from this provenience (#216) included pinyon and undetermined conifer.

5

### SUMMARY

Flotation remains from this shallow, disturbed roadside site provided no direct evidence of prehistoric plant utilization activities assignable to the Paleo-Indian, Archaic, Basketmaker, or Anasazi components thought to be represented. A single provenience, Locus 16, contained unburned goosefoot and burned Russian thistle remains that may belong to a Navajo occupation, or may be recent contamination (given the practice of weed control by burning). Charcoal collected at this site is all coniferous, including some pinyon, consistent with the arboreal vegetation at this elevation (1972-1975 m).

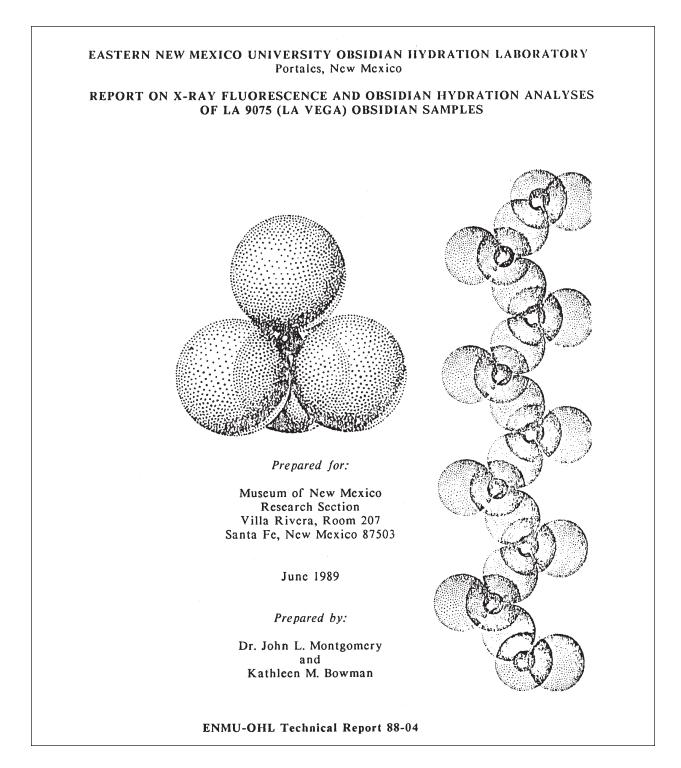
6

# REFERENCES CITED

Bohrer, Vorsila L., and Karen R. Adams. 1977. Ethnobotanical techniques and approaches at the Salmon Ruin, New Mexico. <u>San Juan Valley</u> <u>Archeological Project, Technical Series</u> 2; <u>Eastern New Mexico</u> <u>University Contributions in Anthropology</u> 8(1).

# **APPENDIX 2**

# X-RAY FLUORESCENCE AND OBSIDIAN ANALYSIS



# EASTERN NEW MEXICO UNIVERSITY OBSIDIAN HYDRATION LABORATORY Portales, New Mexico

# REPORT ON X-RAY FLUORESCENCE AND OBSIDIAN HYDRATION ANALYSES OF LA 9075 (LA VEGA) OBSIDIAN SAMPLES

# Prepared for:

Muscum of New Mexico Research Section Villa Rivera, Room 207 Santa Fe, New Mexico 87503

June 1989

Prepared by:

Dr. John L. Montgomery and Kathleen M. Bowman

# ENMU-OHL Technical Report 88-04

### ABSTRACT

The Museum of New Mexico, Research Section (MNM) submitted 125 artifacts to Eastern New Mexico University's Obsidian Hydration Laboratory (ENMU-OIIL) for sourcing and obsidian hydration analysis. Many of these artifacts were projectile points and it was to develop a chronology though the obsidian hydration analysis. During the course of sample preparation, it was observed that most of the artifacts were tachylite, not obsidian. In consultation with the MNM, it was decided to only work with 49 of the samples (34 obsidian and 15 tachylite).

The 49 samples were sent to Mr. Chris Mckee, New Mexico Bureau of Mines and Mineral Resources, for x-ray fluorescence analysis (XRF). The results of the XRF analysis were used to source the samples through the statistical procedure of discriminant function analysis. The discriminant analysis results show that the 49 samples were derived from seven sources: Jemez (New Mexico), Grants Ridge (New Mexico), Rio Grande Pleistocene Terrace Gravels, Cochiti, Las Cruces, and Los Lunas Vicinities (New Mexico), Cochetopa (Colorado), and Beaver Creek (Colorado).

The 49 samples were also prepared for obsidian hydration rim measurements. Due to the optical properties of tachylite (i.e., it is not as translucent as obsidian) rim measurements could not be obtained for the 15 tachylite samples. Of the remaining 34 obsidian samples, rim measurements were obtained for 29. The other 5 were prepared several times each and no measurable hydration rim was observed. No relative age determinations are possible, as most of the artifacts were from unknown time periods and are not associated with other radiometric dates. Obsidian hydration dates could only be determined for the 12 samples deriving from the Jemez source, as this source has a published hydration rate. The calculated dates do not correspond well with published dates for the projectile point types in the sample.

# TABLE OF CONTENTS

ABSTRACTii
LIST OF FIGURESiv
LIST OF TABLES iv
X-RAY FLUORESCENCE ANALYSIS OF LA 9075 (LA VEGA) OBSIDIAN SAMPLES
SAMPLES
Methods
OBSIDIAN HYDRATION ANALYSIS OF LA 9075 (LA VEGA) OBSIDIAN
SAMPLES10
Methods10
SAMPLES
SUMMARY16
REFERENCES CITED

# LIST OF FIGURES

Figurc		Page
1.	Map illustrating sources characterized by ENMU-OHL	2
2.	Graph of rim depth by frequency for the Beaver Creek artifacts	.15
3.	Graph of rim depth by frequency for the Rio Grande Pleistocene Terrace Gravels, Cochiti Vicinity artifacts	17
4.	Graph of rim depth by frequency for the Rio Grande Pleistocene Terrace Gravels, Las Cruces Vicinity artifacts	.18
5.	Graph of rim depth by frequency for the Jemez artifacts	.19

# LIST OF TABLES

Table		Page
1.	X-Ray Fluorescence Data (in ppm)	4
2.	Statistical Classification Results for Known Sources	7
3.	Statistical Classification Results for Archaeological Samples	11
4.	Rim Measurements for Archaeological Samples	14
5.	Obsidian Hydration Dates for Jemez Archaeological Samples	20

# X-RAY FLUORESCENCE ANALYSIS OF LA 9075 (LA VEGA) OBSIDIAN SAMPLES

# Introduction

Geochemical characterization of known and unknown samples was carried out using rapid XRF at the trace elemental level. XRF analysis is a non-destructive, yet powerful and rapid method for determining chemical characterization of materials (Hoffer 1985; Lister 1975). An extensive literature indicates that XRF provides a rapid and economic way of isolating distinct obsidian sources (Jack 1976; Ericson et al. 1976; Stross et al. 1976; Reeves and Ward 1976; Dixon 1976). Rapid XRF can detect the presence of trace elements as infrequent as 10 parts per million. This degree of resolution distinguishes sources that are otherwise similar in major elemental or compound composition. Other investigations of geochemical characterization of obsidians have resulted in similar conclusions (Jack 1976; Ericson et al. 1976; Stross et al. 1976; Reeves and Ward 1976; Dixon 1976; Michels and Tsong 1980). In addition to a fine-grained examination of samples, representative and thorough sampling of source areas is necessary to increase the probability of accurate classification.

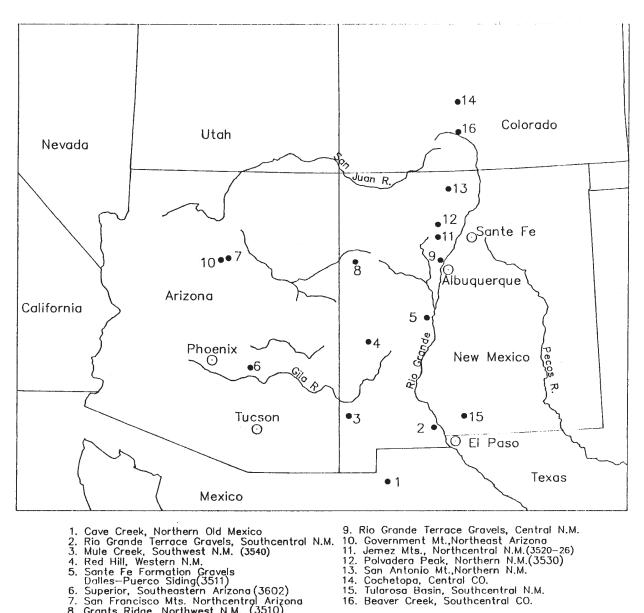
Source areas characterized by ENMU-OHL prior to this project are shown in Figure 1. Many of these samples are subsamples of obsidian used as standards at the Idaho Micro-probe Laboratory (Sappington and Cameron 1981), while others were collected by Dr. Phillip Shelley, Department of Social and Behavioral Sciences, Eastern New Mexico University. In all instances, those samples submitted for XRF characterization were selected because they are considered to be macroscopically representative of a particular geologic deposit or flow. Further, except for the Tularosa Basin source, no source was characterized with fewer than five samples. Many sources were sampled more extensively because of their macroscopic variability and their spatial and/or temporal extent.

Several other investigators have attempted to define obsidian sources in the New Mexico region. Some of these are more successful than others, and some provide data that cannot be easily compared to the results of this report. Most of these research endeavors are programmed along the methodology outline by Ward (1974). But all have flaws that limit their usefulness. For example, the sourcing research reported by Newman and Neilsen (1985) uses only one example from a source and examines the chemical composition of obsidian for 10 elements. They note that two of these elements (Sr and K) are poor contributors to source discrimination. Tripolar graphs, chi-square analysis, and cluster analysis are the analytical techniques used to assign artifacts to particular sources. While useful in several ways, this research is hindered primarily by the fact that the variability within a source is not described.

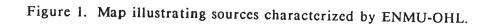
#### **Methods**

All obsidian artifacts submitted by the Museum of New Mexico to ENMU-OHL were subsampled for x-ray fluorescence analysis. Sub-sampling of the samples was accomplished by sawing. After sawing, the samples were cleaned, labeled, and submitted for XRF analysis. In addition, it was noted that many of the samples were not obsidian, but tachylite. Therefore, not all of the samples were submitted for XRF. Only 49 samples were sent, 34 obsidian and 15 tachylite.

All samples were powdered prior to XRF analysis to homogenize them and their concomitant XRF values. In addition, powdering provides a relatively uniform target area for x-rays. Consequently this procedure minimizes any variation caused by



- Cave Creek, Northern Old Mexico
   Rio Grande Terrace Gravels, Southcentral N.M.
   Mule Creek, Southwest N.M. (3540)
   Red Hill, Western N.M.
   Sante Fe Formation Gravels Dalles-Puerco Siding(3511)
   Superior, Southeastern Arizona (3602)
   San Francisco Mts. Northcentral Arizona
   Grants Ridge, Northwest N.M. (3510)



geochemical changes in the hydrated zone and the underlying material, as well as differences in x-ray values caused by subtle variations in the geometry of the target areas. The XRF data generation was carried out by Mr. Chris McKee, of the New Mexico Bureau of Mines and Mineral Resources. The data is presented in Table 1. All data is *ppm*.

# Discriminant Function Analysis

Rather than attempting to compare the geochemistry of known and unknown samples using frequencies of a few "key" elements or a few of the major chemical compounds, comparisons were accomplished using a multivariate statistic, discriminant function analysis. It is capable of classifying unknown observations into known populations considering all known variables and their range of variation within and between groups, in this case, source areas of obsidian. Statistical analyses of XRF data were conducted with an IBM 4331 and SAS DISCRIM programs with the default parameters.

An excellent discussion of the different ways to "fingerprint" obsidian to particular sources is found in Hughes (1986). He notes that ternary diagrams (which depict the relative frequency of three elements of a group of samples) often cannot clearly distinguish sources with overlapping plots. These diagrams also are complicated by "the fact that specimens from the same source will not plot in the same location on the graph if different measurement units are employed" (Hughes 1986:53). Multivariate techniques, specifically discriminant analysis procedures, have long been used to more clearly determine sources for lithic materials (cf. Ericson 1981; Ward 1974; Nelson and Holmes 1979; Luedtke 1979). While also noting in detail the statistical assumptions of discriminant analysis, Hughes summarizes the strengths of using this procedure:

> Discriminant analysis, then, accomplishes two objectives: first, it <u>describes</u> or <u>identifies</u> groups of objects on the basis of distinctive combinations of discriminating variables; and second, it <u>predicts</u> group membership or <u>classifies</u> ungrouped cases into one or another of the groups in the sampling universe on the basis of mathematical equations derived from known groups. Thus, the <u>descriptive</u> aspect of discriminant analysis simply derives allocation rules to characterize the differences between obsidian sources on the basis of major, minor, trace, or rare earth elements. Once this step has been accomplished, discriminant analysis can be employed to <u>classify</u> cases of unknown origin (these are usually obsidian artifacts) on the basis of allocation rules derived from the analysis of known obsidian sources [1986:56-57].

Discriminant function analysis uses either the discriminant variable scores or the canonical discriminant functions to predict the source to which a particular sample most likely belongs. In multivariate space, this procedure compares the unknown sample's position to each source group's centroid to determine the source most similar to the unknown sample. In this case, classification of known sources by discriminant function analysis resulted in a 98.7% correct solution (Table 2). Only one sample was misclassified.

(in ppm).
Data
Flurorescence
X-Ray
Ι.
Table

Sample No. Rb 00-0-101 69 00-0-11 243 00-0-15 111 00-0-15 160 00-0-20 207 00-0-21 118 00-0-21 118 00-0-23 222 00-0-33 222 00-0-33 222 00-0-33 222 00-0-33 222		t					•							8
- N	Rb	Zr	Y	Sr	Ti02	Fe203-T Mg0	MgO	CaO	sio <sub>2</sub>	Al <sub>2</sub> 0 <sub>3</sub>	$Na_2O$	K <sub>2</sub> 0	MnO	P205
							- 							
	69	219	17	53	360	5945	0	858	356703	57683	35092	42091	1007	0
	11	187	37	65	480	8812	0	1358	359975	55566	33163	46491	775	0
	243	194	24	26	480	15806	0	4574	362780	58741	33163	29140	620	0
	160	168	0	18	899	8043	0	3716	378675	59270	24409	27480	465	0
	207	176	0	69	899	14687	0	7004	359508	54508	31308	41510	542	2706
	18	195	6	65	622	11820	0	2501	361845	57154	31605	40016	465	0
	20	171	45	77	1139	26437	0	3216	361378	53978	31457	47321	1007	0
	22	137	0	20	719	10491	0	4217	362313	65092	34424	28725	852	0
	286	226	50	74	420	14827	0	3502	358105	58741	38356	39435	1007	131
	16	150	0	60	629	13498	0	4503	364650	65092	34424	27231	775	0
	27	248	39	62	360	6085	0	1787	366988	59800	34202	38521	620	0
	02	184	0	28	420	10351	0	2930	359508	62446	37446	38770	852	0
	80	159	0	50	240	9512	0	3359	356235	60858	37095	41344	1549	0
	60	237	45	52	240	9372	0	1715	352028	61916	37985	42257	1394	0
	28	144	29	103	480	9652	0	3502	352495	57154	29379	45412	697	393
	78	214	0	86	1139	9931	0	4360	357170	56624	35463	38521	852	0
	81	65	0	26	480	8603	0	1572	356703	52761	36872	46989	775	87
00-0-51 3	323	235	47	103	360	10351	0	2859	357638	59270	37095	34287	852	0
		200	35	107	420	11960	0	4717	372598	62446	29750	23910	775	0
		189	16	46	420	7833	0	4574	358573	52444	30641	41925	697	3055
111	140	126	0	17	629	10281	0	2359	375870	58741	30195	41427	542	0
114 2	04	148	50	90	420	9372	0	4145	365585	56095	35537	36529	852	916
116 1	92	181	9	18	180	7344	0	858	362313	49268	34202	44665	1162	436
119 2	10	184	41	<b>06</b>	899	15946	0	2716	366053	54508	32866	40099	620	0
	01	204	58	63	959	15177	0	7290	370728	52761	27376	28476	542	306
	235	207	0	74	629	6155	0	3359	369793	54508	30195	39351	242	0
11-0-3 2	201	169	0	39	839	13009	0	2359	367455	53449	31605	39850	542	0
11-0-4 2	228	224	17	106	622	14338	0	3216	365118	54508	27228	41012	242	0
11-1-550 2	268	185	26	68	480	11400	0	3073	360910	62446	35018	36280	852	0

Sample No.         Rb         Zr         Y         Sr         TiO2         Fa203-T         M60         GaO         SiO2         M1_2O3         Na_2O         K2O         MnO         P205           124         14         142         23         76         719         9931         0         1429         340500         58212         34427         48733         852         0           126         192         209         8         719         14987         0         31153         31457         41675         620         414           129         192         20         8         1719         14537         0         31153         31457         41675         620         44           192         226         194         709         15531         0         4003         35433         35447         41759         620         44           194-176         155         118         0         719         15533         0         4537         35447         41759         620         42           194-176         155         118         0         713         1425         354633         35447         41795         827         72								Element	L.						
14         14.2         23         76         719         9931         0         14.2         54.27         54.27         587.3         55.350         582.12         364.57         65.7         20           256         184         0         100         899         16506         0         3145         365118         55037         31457         41676         620           256         184         0         100         899         16506         0         3145         365118         57037         31457         41676         620           155         118         0         719         7753         0         35593         354.47         37757         620         620           155         118         0         719         7753         0         45605         55035         346.47         41759         620           155         115         14         779         164.36         0         193359         0         455175         520         620           155         115         16         62         959         16436         0         27153         53043         346.47         41759         620           2710	Sample No.	Rb	Zr	¥	Sr	TiO_2	Fe203-T	MgO	CaO	sio <sub>2</sub>	Al <sub>2</sub> O <sub>3</sub>	Na <sub>2</sub> O	K <sub>2</sub> 0	OuM	P205
192         209         8         1         719         14897         0         4145         553300         58741         33089         46657         620           256         184         0         100         899         16506         0         3145         35378         31457         41676         620           256         184         0         100         899         16506         0         3145         37525         620           221         271         35         142         779         7553         0         4002         370260         54637         37525         620           155         118         0         44         480         10071         0         1930         35443         37547         41759         852           156         145         14         620         10271         0         12379         0         2772         53933         5976         542           210         221         26         12         540         12379         53635         53449         37526         620           210         221         22         26         123389         13216         647         56053 </td <td>124</td> <td>14</td> <td>142</td> <td>23</td> <td>76</td> <td>719</td> <td>9931</td> <td>0</td> <td>1429</td> <td>349690</td> <td>58212</td> <td>36427</td> <td>48733</td> <td>852</td> <td>0</td>	124	14	142	23	76	719	9931	0	1429	349690	58212	36427	48733	852	0
256         184         0         100         899         16506         0         3145         365118         55037         31457         41676         620           19         221         27         0         719         7753         0         3859         377273         53978         30418         37525         620           226         219         35         142         779         7533         0         4002         370260         54508         28637         37757         620           155         148         0         444         480         10071         0         1930         354833         53449         34647         41759         852           156         145         16         62         959         16436         0         27129         157         620           210         2222         26         12         959         14336         0         27135         53716         547         542           2772         123         0         733         37630         52126         28170         541         547         542           2773         12100         0         2714         37233         5	126	192	209	Ø	81	719	14897	0	4145	355300	58741	33089	46657	620	0
19221270716775303859377235397834433755562022621935142779755304002370260545082863739767620155118044480100710193035483353449327333993369715614514629591643604574366053534493227339933697158145146295915379027163590406615033089312166972751230783570106202773376305524733973754754027727828787877535761653736546173597654227728122086480143380277354973547540274277328773376305559745562432773387705422741815395600131490447135609106244635766542275287753669106255563542636767542357005422711815395775364791620775542282876775360910624463516439102775211181	129	256	184	0	100	899	16506	0	3145	365118	55037	31457	41676	620	77
226 $219$ $35$ $142$ $779$ $7533$ $0$ $4002$ $370260$ $54508$ $28637$ $39767$ $620$ $155$ $118$ $0$ $44$ $480$ $10071$ $0$ $1930$ $354833$ $53449$ $34647$ $41759$ $852$ $158$ $145$ $14$ $62$ $959$ $16436$ $0$ $4574$ $366053$ $53449$ $32273$ $39933$ $697$ $210$ $222$ $26$ $12$ $540$ $12379$ $0$ $2716$ $359040$ $66150$ $33089$ $31216$ $697$ $277$ $227$ $20$ $86$ $480$ $14338$ $0$ $2772$ $34492$ $38770$ $542$ $277$ $20$ $86$ $480$ $14338$ $0$ $2772$ $34647$ $41727$ $620$ $277$ $20$ $86$ $480$ $14338$ $0$ $2772$ $34982$ $38770$ $542$ $277$ $20$ $86$ $480$ $14338$ $0$ $2772$ $34492$ $27729$ $775$ $277$ $20$ $86$ $480$ $14338$ $0$ $2772$ $34424$ $29762$ $5426$ $277$ $181$ $53$ $96$ $1379$ $0$ $2712$ $52975$ $34424$ $29766$ $52776$ $277$ $181$ $53355635560965277635462354625474547465766261181538375609752766537474141618-1-76192212707197763038593772735397830418375256200$	18-1-76	19	221	27	0	719	7763	0	3859	377273	53978	30418	37525	620	0
155118044480100710193035483353449 $34647$ $41759$ 8521581451462959164360 $4574$ 366053534493227339933697210222261254012379027165590406615053308931216697274227207895913335902778372130521262819238770542274227208648014338027873753752975344982772977527422720864801433802787375375297534798277297752742272086480143380907357637529753479752077527418153956001314904074357637629753442629306775261181539560013149044313609106244635166293065622652077469683976930421736399560952775429306775261181539560013149044313609106244635166393065422611887383392617102287355663536635306 <t< td=""><td>19-1-79</td><td>226</td><td>219</td><td>35</td><td>142</td><td>611</td><td>7553</td><td>0</td><td>4002</td><td>370260</td><td>54508</td><td>28637</td><td>39767</td><td>620</td><td>0</td></t<>	19-1-79	226	219	35	142	611	7553	0	4002	370260	54508	28637	39767	620	0
15814514629591643604574366053534493227339933697210222261254012379027163590406615033089312166972771230789591335902778372130521262819238770542274227208648014338030733768056297534498277297752742272086480143380307335763762975344266202751982896659121000 $4074$ 357637629753442659306852265207469683976930624463516629306852265207469683976930624463516659306852265207469736339056095277422930685226118961981019115400443136091058741391925422611270821636091058741301953038546526118961981019115400271636091058741301952611270821636091058741301953038544652611280 <td< td=""><td>19-f-80</td><td>155</td><td>118</td><td>0</td><td>77</td><td>480</td><td>10071</td><td>0</td><td>1930</td><td>354833</td><td>53449</td><td>34647</td><td>41759</td><td>852</td><td>742</td></td<>	19-f-80	155	118	0	77	480	10071	0	1930	354833	53449	34647	41759	852	742
210         222         26         12         540         12379         0         2716         55040         66150         33089         31216         697           275         123         0         78         959         13359         0         2787         372130         52126         38170         542           274         227         20         86         480         14338         0         3073         376805         62975         34498         27729         775           274         223         248         0         83         420         5246         0         4074         55624         32273         41427         620           259         198         28         96         659         12100         0         4074         357637         62975         34424         29306         775           259         198         273         95         600         13149         0         4217         35053         44416         1084           2515         2577         283390         56095         55656         35656         3756         542         55766         54426         54426         54446         765         44416	19-f-82	158	145	14	62	959	16436	0	4574	366053	53449	32273	39933	697	873
275 $123$ $0$ $78$ $959$ $13359$ $0$ $27713$ $57126$ $28192$ $38770$ $542$ $274$ $227$ $20$ $86$ $480$ $14338$ $0$ $3073$ $376805$ $62975$ $34498$ $27729$ $775$ $274$ $227$ $20$ $86$ $480$ $14338$ $0$ $3073$ $376805$ $62975$ $34498$ $27729$ $775$ $223$ $248$ $0$ $83$ $420$ $5246$ $0$ $9229$ $353248$ $56624$ $23775$ $41427$ $620$ $259$ $198$ $28$ $96$ $659$ $12100$ $0$ $4074$ $357637$ $62975$ $34424$ $29306$ $775$ $241$ $181$ $53$ $95$ $600$ $13149$ $0$ $4471$ $360910$ $62446$ $35166$ $29306$ $775$ $265$ $2577$ $28$ $73$ $839$ $22171$ $0$ $4217$ $368390$ $56095$ $27754$ $29306$ $752$ $215$ $2577$ $28$ $775$ $83390$ $56095$ $57756$ $33682$ $44416$ $1084$ $101$ $189$ $61$ $98$ $11540$ $0$ $2716$ $350305$ $5426$ $5306$ $465$ $215$ $2877$ $2878$ $56091$ $5756$ $33682$ $44416$ $1084$ $101$ $189$ $61$ $98$ $11540$ $0$ $2716$ $2779$ $2759$ $261$ $1277$ $0$ $8607$ $377$	19-f-83	210	222	26	12	540	12379	0	2716	359040	66150	33089	31216	697	0
274 $227$ $20$ $86$ $480$ $14338$ $0$ $3073$ $376805$ $62975$ $34498$ $27729$ $775$ $223$ $248$ $0$ $83$ $420$ $5246$ $0$ $929$ $563248$ $56624$ $32273$ $41427$ $620$ $259$ $198$ $28$ $96$ $659$ $12100$ $0$ $4074$ $357637$ $62975$ $34424$ $29306$ $775$ $241$ $181$ $53$ $95$ $600$ $13149$ $0$ $4074$ $357637$ $62975$ $24426$ $29306$ $852$ $241$ $181$ $53$ $95$ $600$ $13149$ $0$ $4071$ $357637$ $62975$ $24426$ $29306$ $852$ $241$ $181$ $53$ $95$ $600$ $13149$ $0$ $4217$ $360910$ $62446$ $29306$ $852$ $265$ $207$ $46$ $839$ $7693$ $0$ $22171$ $0$ $22877$ $36932$ $44416$ $1084$ $101$ $189$ $61$ $98$ $1019$ $11540$ $0$ $22716$ $35095$ $33682$ $44616$ $1084$ $261$ $127$ $0$ $86$ $1379$ $15806$ $0$ $2716$ $30195$ $30385$ $465$ $215$ $164$ $45$ $56$ $839$ $12780$ $56095$ $31676$ $30376$ $465$ $101$ $189$ $61$ $98$ $1379$ $5187$ $30786$ $30571$ $465$ $261$ $45$	31-4-44	275	123	0	78	959	13359	0	2787	372130	52126	28192	38770	542	0
223         248         0         83         420         5246         0         929         363248         56624         32273         41427         620           259         198         28         96         659         12100         0         4074         357637         62975         34424         29306         775           241         181         53         95         600         13149         0         4431         360910         62446         35166         29306         852           241         181         53         95         600         13149         0         4431         350910         62446         35166         29306         852           245         297         2839         7693         0         4217         368390         56095         27154         39102         542           215         297         283         7693         0         2716         360910         58741         30192         542           261         127         0         86         1379         15806         0         2716         4505         465           261         127         0         2716         3601910	31-4-45	274	227	20	86	480	14338	0	3073	376805	62975	34498	27729	775	0
259         198         28         96         659         12100         0         4074         357637         62975         34424         29306         775           241         181         53         95         600         13149         0         4431         360910         62446         35166         29306         852           241         181         53         95         600         13149         0         4431         360910         62446         35166         29306         852           265         207         46         96         839         7693         0         4217         368390         56095         27154         39102         542           215         2577         28         73         8339         22171         0         2716         30195         3715         54416         1084           101         189         61         98         1019         11540         0         2716         30195         30385         4455           261         1277         0         86         1379         15806         0         2716         30195         30385         465           261         127	31-4-46	223	248	0	83	420	5246	0	929	363248	56624	32273	41427	620	173
241       181       53       95       600       13149       0       4431       360910       62446       35166       29306       852         265       207       46       96       839       7693       0       4217       368390       56095       27154       39102       542         215       257       28       73       839       22171       0       4217       368390       56095       27154       39102       542         215       257       28       73       839       22171       0       2287       355300       55566       33682       44416       1084         101       189       61       98       1019       11540       0       2716       360910       58741       30195       30385       465         261       127       0       86       1379       15806       0       3716       36751       7655       36571       765         162       164       45       56       8339       15589       362780       56095       37124       42755       620         162       164       45       56       8339       364650       53449       32347       <	31-4-47	259	198	28	96	629	12100	0	4074	357637	62975	34424	29306	775	0
265         207         46         96         839         7693         0         4217         368390         56095         27154         39102         542           215         257         28         73         839         22171         0         2287         355300         55566         33682         44416         1084           101         189         61         98         1019         11540         0         2716         360910         58741         30195         30385         465           261         127         0         86         1379         15806         0         3716         364183         59270         27599         30551         465           261         127         0         86         1379         15806         0         28716         364183         59270         27599         30551         465           162         164         45         56         839         12589         0         282780         50955         3174         42755         620           142         257         354650         53449         32347         43170         697           227         190         73         131 <td>37-0-1</td> <td>241</td> <td>181</td> <td>53</td> <td>95</td> <td>600</td> <td>13149</td> <td>0</td> <td>4431</td> <td>360910</td> <td>62446</td> <td>35166</td> <td>29306</td> <td>852</td> <td>0</td>	37-0-1	241	181	53	95	600	13149	0	4431	360910	62446	35166	29306	852	0
215       257       28       73       839       22171       0       2287       355300       55566       33682       44416       1084         101       189       61       98       1019       11540       0       2716       360910       58741       30195       30385       465         261       127       0       86       1379       15806       0       3716       364183       59270       27599       30551       465         162       164       45       56       839       12589       0       2859       362780       56095       32124       42755       620         142       257       34       62       659       10071       0       1858       364650       53449       32347       43170       697         227       190       73       131       600       9371       0       1787       364183       52655       34795       41427       852	37-0-2	265	207	46	96	839	7693	0	4217	368390	56095	27154	39102	542	44
101         189         61         98         1019         11540         0         2716         360910         58741         30195         30385         465           261         127         0         86         1379         15806         0         3716         364183         59270         27599         30551         465           162         164         45         56         839         12589         0         28559         362780         56095         32124         42755         620           142         257         34         62         659         10071         0         1858         364650         53449         32347         43170         697           227         190         73         131         600         9371         0         1787         364183         52655         34795         41427         852	37-0-3	215	257	28	2	839	22171	0	2287	355300	55566	33682	44416	1084	Ò
261         127         0         86         1379         15806         0         3716         364183         59270         27599         30551         465           162         164         45         56         839         12589         0         2859         362780         56095         32124         42755         620           142         257         34         62         659         10071         0         1858         364650         53449         32347         43170         697           227         190         73         131         600         9371         0         1787         364183         52655         34795         41427         852	37-0-4	101	189	61	98	1019	11540	0	2716	360910	58741	30195	30385	465	0
162         164         45         56         839         12589         0         2859         362780         56095         32124         42755         620           142         257         34         62         659         10071         0         1858         364650         53449         32347         43170         697           227         190         73         131         600         9371         0         1787         364183         52655         34795         41427         852	37-0-5	261	127	0	86	1379	15806	0	3716	364183	59270	27599	30551	, 465	0
i 142 257 34 62 659 10071 0 1858 364650 53449 32347 43170 697 227 190 73 131 600 9371 0 1787 364183 52655 34795 41427 852	37-0-642	162	164	45	56	839	12589	0	2859	362780	56095	32124	42755	620	0
227 190 73 131 600 9371 0 1787 364183 52655 34795 41427 852	39-0-65	142	257	34	62	629	10071	0	1858	364650	53449	32347	43170	697	0
	57-0-1	227	190	С	131	600	9371	0	1787	364183	52655	34795	41427	852	0

..........

Table 1. (Continued).

100 LA 9075

### KEY to Tables 2 and 3

- RG1 Rio Grande Pleistocene Terrace Gravels, Cochiti Vicinity
- C Cochetopa, Colorado
- BB Burns, Oregon
- BC Beaver Creek, Colorado
- GR Grants Ridge (3510)<sup>1</sup>
- J Jemez  $(3520-26)^2$
- RG3 Rio Grande Pleistocene Terrace Gravels, Las Cruces Vicinity
- RG2 Rio Grande Pleistocene Terrace Gravels, Los Lunas Vicinity
- MC Mulc Creek (3540)<sup>1</sup>
- MM Mineral Mountain, Utah
- MO Modena, Utah
- PP Polvadera Pcak (3530)<sup>1</sup>
- RH Red Hill  $(3550)^2$

SA San Antonio/No Agua Mountain Numbers in parentheses are source numbers used by Warren: <sup>1</sup>Warren (1977:26-27) <sup>2</sup>Warren (1979:31)

							,,,,,,,,,,,,,,,,,,,,,,,,,,,,,,,,,,,,,,								
	- lacitizad						Known S	Sources	, , , , , , , , , , , , , , , , , , ,	, , , , , , , , , , , , , , , , , , ,					
Group	Group	RG1	U	88	BC	GR	7	RG3	RG2	MC	WW	<b>O</b> W	dd	RH	SA
RG1	RG1	0.9752	0.000	0.0000	0.000	0.000	0.0247	0.0001	0.0000	0.0000	0.0000	0.0000	0.000	0.0000	0.0000
RG1	<b>R</b> G1	0.9250	0.0000	0.000	0.0000	0.000	0.0749	0.0001	0000.0	0.0000	0.0000	0.000	0.0000	0000-0	0.0000
RG1	RG1	0.9728	0.000	0.0000	0.000	0.000	0.0264	0.0008	0000.0	0,0000	0.0000	0.0000	0.0000	0,0000	0.0000
RG1	RG1	0.9898	0.0000	0.0000	0.000	0.0000	0.0102	0.0000	0.0000	0.0000	0.0000	0.0000	0.0000	0.000	0.0000
RG1	RG1	0.9791	0.0000	0.000	0.000	0.0000	0.0209	0.0001	0.0000	0.0000	0.0000	0.0000	0.0000	0.0000	0,0000
88	88	0.000	0.0000	0.6777	0.0000	0.0000	0.0000	0.0000	0.0000	0.0458	0.0000	0.000.0	0.2765	0.0000	0.0000
88	88	0.000	0.000	1.0000	0.000.0	0.000.0	0.0000	0.0000	0.0000	0.0000	0000.0	0.000	0.0000	0000.0	0.000
88	88	0.000	0.000	1.0000	0.000	0.0000	0.0000	0000.0	0.0000	0.0000	0.0000	0.0000	0.0000	0.0000	0.0000
88	88	0.0000	0000.0	1.0000	0.0000	0.0000	0.0000	0000.0	0.0000	0.0000	0.0000	0.0000	0.0000	0.0000	0,0000
88	88	0.0000	0.0000	1.0000	0.000.0	0.0000	0.0000	0,0000	0000.0	0.0000	0.000	0.0000	0000.0	0.000	0.0000
GR	ß	0.000	0.0000	0.0000	0.000	1.0000	0.0000	0.0000	0000.0	0.0000	0.0000	0.0000	0.0000	0.0000	0.0000
GR	ß	0.0000	0.000	0.0000	0.0000	0.9998	0.0000	0.000	0.0002	0.000	0.0000	0.0000	0000.0	0.0000	0.0000
ଞ 7	GR	0,0000	0,0000	0.0000	0.0000	1.0000	0,0000	0.0000	0.0000	0.0000	0.000	0.000	0.000	0000"0	0.0000
GR	GR	0.000	0.0000	0.0000	0.0030	1.0000	0.0000	0.0000	0.0000	0000.0	0.000	0.0000	0.000	0000 "0	0.0000
GR	GR	0.0000	0.000.0	0.0000	0,0000	1.0000	0.0000	0.0000	0.000	0.000	0.000	0.0000	0.0000	0.000	0,0000
-,	-7	0.0344	0.000.0	0.0000	0.0000	0000.0	0.9656	0.000.0	0.0000	0.000	0.0000	0.0000	0000.0	0.0000	0.0000
7	ŗ	0.1359	0.000	0.000	0.000.0	0.0000	0.8641	0.000	0.000.0	0.0000	0.000.0	0.0000	0.000	0,0000	0.0000
7	7	0.0613	0.0000	0.000	0.0000	0.0000	0.9381	0.0007	0.0000	0.0000	0.0000	0.0000	0.000	0.000	0.0000
<b>,</b>	7	0.0015	0.000	0.0000	0.0000	0.0000	0.9982	0.0003	0.000.0	0.0000	0.0000	0.0000	00000.0	0.0000	0.0000
J	~ <b>.</b> ,	0.0213	0.0000	0.0000	0.000	0.0000	0.9777	0.0010	0.000	0.000	0.0000	0.0000	00000	0.000	0.0000
RG3	RG3	0,0000	0.0000	0.0000	0.0000	0.0000	0.0000	1.0000	0.0000	0.0000	0.0000	0.000	0.000	0.0000	0.0000
RG3	RG3	0.3424	0.0000	0.000	0.0000	0.0000	0.3090	0.3486	0.0000	0.0000	0.0000	0,0000	0,0000	0.0000	0.0000
RG3	RG2	0,0000	0.0000	0.0000	0,0000	0.0000	0.0000	0.1264	0.8736	0.000	0.0000	0.0000	0.0000	0.0000	0.0000
RG3	RG3	0.0390	0.0000	0.0000	0.0000	0.0000	0.0545	0.9065	0.0000	0000.0	0.0000	0.0000	0.0000	0.0000	0.0000
RG3	RG3	0.0000	0.0000	0.0000	0.0000	0.000	0.0003	0.9996	0.0000	0.0000	0.0000	0.0000	0.0000	0.0000	0.0000
RG2	RG2	0.0000	0.000	0.0000	0.000	0.0000	0.0000	0.0000	1.0000	0.000	0.000	0.0000	0.0000	0.0000	0000.0
RG2	RG2	0.0000	0.000	0.0000	0.000	0.000	0.0000	0.0000	1.0000	0.0000	0.000	0,0000	0.000	0.0000	0.0000
RG2	RG2	0.0000	0.0000	0.0000	0.0000	0.0000	0.000	0000.0	1.0000	0.0000	0.0000	0.0000	0.000	0.0000	0.000.0
RG2	RG2	0.0000	0.0000	0.0000	0.000	0.0000	0.0000	0.0000	1.0000	0*0000	0.0000	0.000	0.000	0.0000	0.0000
RG2	RG2	0.0000	0.0000	0.0000	0.0000	0.000	0.0000	0.000	1.0000	0.0000	0.000	0.0000	0.0000	0.0000	0.000

Table 2. Statistical Classification Results for Known Sc

Known         Classified         C         BB           Group         Group         RG1         C         BB           MC         MC         0.0000         0.0000         0.0000         0.0000           MC         MC         0.0000         0.0000         0.0000         0.0000         0.0000           PP         P         0.0000         0.0000         0.0000         0.0000         0.0000           PP         P         0.0000         0.0000         0.0000         0.0000         0.0000           PP         P         0.0000         0.0000         0.0000         0.0000         0.0000           RH         P         0.0000         0.0000         0.0000         0.0000         0.0000           RH         R         0.0000         0.0000         0.0000         0.0000         0.0000           RH         RH								Known S	Sources							
MC         0.0000         0.0000         0.0000         0.0000           MC         0.0000         0.0000         0.0000         0.0000         0.0000           MC         0.0000         0.0000         0.0000         0.0000         0.0000         0.0000         0.0000           MC         0.0000		Classifie Group	1	C	88	BC	GR		RG3	RG2	MC	WW	Ŵ	đđ	RH	SA
MC         0.0000         0.0000         0.0000         0.0000         0.0000           MC         MC         0.0000         0.0000         0.0000         0.0000         0.0000           PP         PP         0.0000         0.0000         0.0000         0.0000         0.0000         0.0000           PP         PP         0.0000         0.0000         0.0000         0.0000         0.0000         0.0000         0.0000           PP         PP         0.0000         0.0000         0.0000         0.0000         0.0000         0.0000           PP         PP         0.0000         0.0000         0.0000         0.0000         0.0000         0.0000           PP         PP         0.0000         0.0000         0.0000         0.0000         0.0000           PP         PP         0.0000         0.0000         0.0000         0.0000         0.0000           RH         RH         0.0000         0.0000         0.0000         0.0000         0.0000           RH         RH         0.0000         0.0000         0.0000         0.0000         0.0000           RH         RH         0.0000         0.00000         0.0000         0.0000	MC	WC	0.000	0.000	0.000	0.000	0.000	0.000	0.0000	0.000	1.0000	0.000	0.000	0.000	0.0000	0.000
MC         MC         0.0000	MC	UW W	0.000	0.0000	0.0000	0.0000	0000-0	0.0000	0.0000	0.000	1.0000	0.0000	0000-0	0.000.0	0.000	0.0000
MC         MC         0.0000         0.0000         0.0000         0.0000           PP         PP         0.0000         0.0000         0.0000         0.0000           RH         RH         0.0000         0.0000         0.0000         0.0000           SA         SA         0.0000         0.0000         0.0000           MM         MM	MC	Ŵ	0.0000	0,0000	0.000.0	0.0000	0.0000	0.000	0.0000	0.000.0	1.0000	0.0000	0.000	0.0000	0.0000	0.000.0
MC         MC         0.0000         0.0000         0.0000         0.0000           PP         P         0.0000         0.0000         0.0000         0.0000           RH         RH         0.0000         0.0000         0.0000         0.0000           SA         SA         SA         0.0000         0.0000         0.0000      MM         MM <th>MC</th> <th>MC</th> <th>0.000</th> <th>0.0000</th> <th>0.000</th> <th>0.0000</th> <th>0.000</th> <th>0.0000</th> <th>0.000</th> <th>0000-0</th> <th>1.0000</th> <th>0.0000</th> <th>0.0000</th> <th>0.0000</th> <th>0.0000</th> <th>0.0000</th>	MC	MC	0.000	0.0000	0.000	0.0000	0.000	0.0000	0.000	0000-0	1.0000	0.0000	0.0000	0.0000	0.0000	0.0000
PP         PP         0.0000         0.0000         0.0000         0.0000           RH         RH         0.0000         0.0000         0.0000         0.0000           RH         RH         0.0000         0.0000         0.0000         0.0000           RH         RH         0.0000         0.0000         0.0000         0.0000           RH         R         0.0000         0.0000         0.0000         0.0000           RH         R         0.0000         0.0000         0.0000         0.0000           SA         SA         0.0000         0.0000         0.0000         0.0000           SA         SA         0.0000         0.0000         0.0000         0.0000           MM         MM         0.0000         0.0000         0.0000         0.0000           MM	MC	MC	0.0000	0.000	0,0000	0.000.0	0.000	0.000	0.0000	0.0000	1.0000	0.0000	0.0000	0000.0	0000.0	0.0000
PP         PP         0.00000         0.0000	РР	Ьb	0.0000	0000.0	0.000	0.000	0.000	0.0000	0.0000	0.0000	0.0000	0.0000	0.000	1.0000	0000.0	0.000.0
PP         D.0000         D.00000         D.00000         D.0000 <th>Ьb</th> <th>Ъ</th> <th>0.0000</th> <th>0.000</th> <th>0.000</th> <th>0.000.0</th> <th>0.000</th> <th>0.000</th> <th>0.0000</th> <th>0000.0</th> <th>0.000</th> <th>0,0000</th> <th>0.0000</th> <th>1.0000</th> <th>0.0000</th> <th>0000-0</th>	Ьb	Ъ	0.0000	0.000	0.000	0.000.0	0.000	0.000	0.0000	0000.0	0.000	0,0000	0.0000	1.0000	0.0000	0000-0
PP         D.0000         D.0000         D.0000         D.0000         D.0000           RH         RH         D.0000         D.0000         D.0000         D.0000           SA         SA         D.0000         D.0000         D.0000         D.0000           SA         SA         D.0000         D.0000         D.0000         D.0000           SA         SA         D.0000         D.0000         D.0000         D.0000           MM         D.0000         D.0000         D.0000         D.0000         D.0000           MM         D.0000         D.0000         D.0000         D.0000         D.0000           MM         MM         D.0000         D.0000         D.0000         D.0000	бd	đđ	0.0000	0.0000	0.0000	0.0000	0.000.0	0.000	0.0000	0.000.0	0.000	0.0000	0.0000	1.0000	0.0000	0,0000
PP         P, 0.0000         0.0000         0.0000         0.0000           RH         RH         0.0000         0.0000         0.0000           SA         SA         0.0000         0.0000         0.0000           MM         0.0000	dd	dd	0.000	0.0000	0.0000	0.000.0	0.000.0	0.0000	0.0000	0.0000	0.0000	0.0000	0.000	1.0000	0.000	0.0000
RH         0.0000         0.0000         0.0000         0.0000           RH         RH         0.0000         0.0000         0.0000         0.0000           RH         RH         0.0000         0.0000         0.0000         0.0000         0.0000           RH         RH         0.0000         0.0000         0.0000         0.0000         0.0000         0.0000           RH         RH         0.0000         0.0000         0.0000         0.0000         0.0000         0.0000           RH         RH         0.0000         0.0000         0.0000         0.0000         0.0000           SA         SA         0.0000         0.0000         0.0000         0.0000         0.0000           SA         SA         0.0000         0.0000         0.0000         0.0000         0.0000           MM         0.0000         0.0000         0.0000         0.0000         0.0000         0.0000           MM         0.0000         0.0000         0.0000         0.0000         0.0000         0.0000           MM         0.0000         0.0000         0.0000         0.0000         0.0000         0.0000           MM         MM         0.0000 <t< th=""><th>ЬР</th><th>ď</th><th>0.0000</th><th>0.0000</th><th>0,0000</th><th>0.0000</th><th>0000.0</th><th>0.000</th><th>0.000</th><th>0000-0</th><th>0.000</th><th>0000.0</th><th>0.000</th><th>1.0000</th><th>0.0000</th><th>0.000.0</th></t<>	ЬР	ď	0.0000	0.0000	0,0000	0.0000	0000.0	0.000	0.000	0000-0	0.000	0000.0	0.000	1.0000	0.0000	0.000.0
RH       0.0000       0.0000       0.0000       0.0000         RH       RH       0.0000       0.0000       0.0000         SA       SA       0.0000       0.0000       0.0000         RM       M       0.0000       0.0000       0.0000         MM       0.0000       0.0000	RH	RH	0.0000	0.0000	0.0000	0.000	0.000.0	0.0000	0.0000	0.0000	0.0000	0.0000	0.000	0.0000	1.0000	0.0000
RH         0.0000         0.0000         0.0000         0.0000         0.0000           RH         RH         0.0000         0.0000         0.0000         0.0000           RH         RH         0.0000         0.0000         0.0000         0.0000           SA         SA         0.0000         0.0000         0.0000         0.0000           MM         0.0000         0.0000         0.0000         0.0000         0.0000           MM         0.0000         0.0000         0.0000         0.0000         0.0000           MM         0.0000         0.0000         0.0000         0.0000         0.0000           MM         MM         0.0000         0.0000         0.00000         0.0000	RH	RH	0.000	0.0000	0.0000	0.000	0.0016	0.000	0.0000	0.000	0.0000	0.0000	0.0000	0,0000	0.9984	0.000.0
RH         0.0000         0.0000         0.0000           RH         0.0000         0.0000         0.0000           SA         0.0000         0.0000         0.0000           MM         0.0000         0.0000         0.0000           MO         0.000	RH	RH	0.000	0.000	0.0000	0000.0	0.000	0.0000	0.0000	0.0000	0.000	0.0000	0.0000	0.000	1.0000	0000.0
RH         0.0000         0.0000         0.0000         0.0000           SA         0.0000         0.0000         0.0000         0.0000         0.0000           SA         0.0000         0.0000         0.0000         0.0000         0.0000         0.0000           SA         0.0000         0.0000         0.0000         0.0000         0.0000         0.0000           SA         0.0000         0.0000         0.0000         0.0000         0.0000         0.0000           MM         0.0000         0.0000         0.0000         0.0000         0.0000           MO         0.0000         0.0000         0.0000         0.0000         0.0000           MO         0.0000         0.0000         0.0000         0.0000         0.0000           MO         0.0000         0.0000         0.0000         0.0000         0.0000	RH	RH	00000	0.000	0.0000	0.000	0.000	0.000	0.0000	0.0000	0.000	0.0000	0000°0	0000.0	1.0000	0.0000
SA         0.0000         0.0000         0.0000         0.0000           SA         0.0000         0.0000         0.0000         0.0000         0.0000           SA         0.0000         0.0000         0.0000         0.0000         0.0000         0.0000           SA         0.0000         0.0000         0.0000         0.0000         0.0000         0.0000           SA         0.0000         0.0000         0.0000         0.0000         0.0000         0.0000           MM         0.0000         0.0000         0.0000         0.0000         0.0000           MO         0.0000         0.0000         0.0000         0.0000         0.0000           MO         0.0000         0.0000         0.0000         0.0000         0.0000           MO         0.0000         0.0000         0.0000         0.0000         0.0000	RH	RH	0.0000	0.000	0.000.0	0,0000	0.000	0,0000	0.0000	0.0000	0.000	0.0000	0.0000	0.0000	1.0000	0.0000
SA         0.0000         0.0000         0.0000         0.0000           MM         0.0000         0.0000         0.0000         0.0000           MO         0.0000         0.0000         0.0000         0.0000	SA	SA	00000	0.0000	0.0000	0.0000	0.0000	0.0000	0.000.0	0.0000	0.000	0000-0	0.0000	0.000	0.000	1.0000
SA         0.0000         0.0000         0.0000         0.0000           MM         0.0000         0.0000         0.0000         0.0000           MO         0.0000         0.0000         0.0000         0.0000	SA	SA	0.000	0.0000	0.0000	0.0000	0000.0	0.000	0.000.0	0.0000	0.0000	0.000	0.0000	0.0000	0.0000	1.0000
SA         0.0000         0.0000         0.0000         0.0000           SA         0.0000         0.0000         0.0000         0.0000           MM         0.0000         0.0000         0.0000         0.0000           MO         0.0000         0.0000         0.0000         0.0000           MO         0.0000         0.0000         0.0000         0.0000           MO         0.0000         0.0000         0.0000         0.0000	SA	SA	0000.0	0.000	0.0000	0.0000	0*0000	0.0000	0.0000	00000	0.000	0.0000	0.0000	0.0000	0.0000	1.0000
SA         0.0000         0.0000         0.0000         0.0000           MM         0.00000         0.0000         0.0000	SA	SA	0.0000	0.000	0.0000	0,0000	0.0000	0.0000	0.0000	0.0000	0,0000	0.0000	0.0000	0.0000	0000.0	1.0000
MM       0.0000       0.0000       0.0000         MM       0.00000       0.00000       0.0000         MM       0.00000       0.00000       0.00000	SA	SA	0.0000	0.0000	0.0000	0,0000	0.000	0.0000	0.0000	0000.0	0000.0	0.0000	0.0000	0.0000	0.000	1.0000
MM       0.0000       0.0000       0.0000         MM       0.00000       0.00000       0.0000         MM       0.00000       0.00000       0.00000         MM       0.00000       0.00000       0.00000       0.00000       0.00000	MM	WW	0.000	0.0000	0.0000	0.0000	0.0000	0000.0	0,0000	0.0000	0.0000	1.0000	0,0000	0.0000	0.000	0.0000
MM       0.0000       0.0000       0.0000	MM	MM	0.000	0.000	0000.0	0.000	0.000	0.0000	0000.0	0.0000	0,0000	1.0000	0.000	0.0000	0000.0	0.000.0
MM       0.0000       0.0000       0.0000	MM	MM	0.000	0.0000	0.0000	0.0000	0.0000	0.0000	0.0000	0.0000	00000"0	1.0000	0.0000	0.0000	0.000	0.000
MM         D.0000         D.0000         D.0000         D.0000           MO         D.0000         D.0000         D.0000         D.0000         D.0000           MO         D.0000         D.0000         D.0000         D.0000         D.0000         D.0000           MO         D.0000         D.00000	WW	WW	0.0000	0.0000	0000.0	0.0000	0.0000	0,0000	0.0000	0.0000	0.0000	1.0000	0,0000	0.0000	0.0000	0.0000
MO     0.0000     0.0000     0.0000       MO     0.0000     0.0000     0.0000       MO     0.0000     0.0000     0.0000       MO     0.0000     0.0000     0.0000	WW	WW	0.000	0.000.0	0.0000	0.0000	0.000	0.0000	0.0000	0.0000	0.000	1.0000	0.0000	0.000	0.000	0.000
MO 0.0000 0.0000 0.0000 MO 0.0000 0.0000 0.0000 MO 0.00000 0.00000 0.00000 MO 0.000000	MO	QW	0.000	0.000	0.0000	0000.0	0.0000	0.0000	0.0000	0.0000	0.0000	0.0000	1.0000	0.000	0.000	0.000
MO 0.0000 0.0000 0.0000 MO 0.0000	QW	Q	0.0000	0.0000	0000.0	0.0000	0.0000	0.0000	0.0000	0.0000	0.000	0.0000	1.0000	0.0000	0.0000	0.0000
MO 0.0000 0.0000 0.0000	QM	O₩	0.0000	0.0000	0.0000	0.0000	0.0000	0000"0	0000.0	0.000	0000.0	0.0000	1.0000	0.0000	0.0000	0.000
	MO	QW	0.0000	0.000	0.000	0.000	0.0000	0.0000	0.0000	0.0000	0.000	0.000	1.0000	0.0000	0.0000	0.000
0.000 0.0000	QW	Q	0.0000	0.000	0.0000	0.0000	0.0000	0.0000	0.000	0.0000	0.0000	0.000	1.0000	0.000	0.000	0.0000

Table 2. (Continued).

							Known	Sources							
Known Group	Classified Group RG1	d	U	88	BC	GR		RG3	RG2	MC	WW	QW	đđ	RH	SA
BC	BC	0.000	0.000	0.000	1.0000	0.0000	0.0000	0.0000	0.000	0.000	0.0000	0.0000	0.0000	0.000	0.000
BC 1	BC	0.0000	0.000	0.000	1.0000	0.0000	0.000	0.000	0.0000	0.000.0	0.0000	0.0000	0.0000	0.000.0	0.000
BC	BC	0.0000	0.0000	0.0000	1.0000	0.0000	0.0000	0.000	0.000	0.000.0	0.0000	0.0000	0.0000	0.000.0	0.0000
BC	BC	0.0000	0.000	0.0000	1.0000	0.000	0.000	0.000	0000-0	0.0000	0.0000	0.0000	0000.0	0000-0	0.000
BC	BC	0.0000	0.000	0.000	1.0000	0.000	0000.0	0.000	0.0000	0.0000	0.0000	0.0000	0.0000	0.0000	0000.0
<b>ט</b> 9	U	0.0000	1.0000	0.0000	0.0000	0.000	0.000	0.0000	0.0000	0.0000	0.0000	0,0000	0.0000	0000.0	0.000
U	U	0.000	1.0000	0.000	0.000	0.000	0.000	0.0000	0.000	0.0000	0.0000	0.0000	0.0000	0.000.0	0.000
U	u	0.000	1.0000	0.0000	0,0000	0.0000	0.000		0.0000	0.000.0	0.0000	0.0000	0.0000	0.0000	0.000
U	U	0,000	1.0000	0.0000	0.0000	0.000	0.000	0	0.0000	0.000.0	0000.0	0.0000	0.000.0	0.0000	0,0000
с U	J	0.000	1.0000	0.000	0.0000	0.000	0.000		0.0000	0.0000	0.0000	0000.0	0.0000	0.0000	0.000
U	U	0.000	1.0000	0.0000	0.0000	0.000	0.0000	0	0.0000	0000.0	0.000.0	0.000	0.0000	0.0000	0.0000
ц С	U U	0.000	1.0000	0.0000	0.0000	0,0000	0.0000	0	0,0000	0000.0	0.0003	0.0000	0.0000	0.0000	0.000
U	U	0.0000	1.0000	0.0000	0.0000	0.0000	0.000	0.000	0.0000	0.0000	0.0000	0.0000	0.000	0.000	0.000
ر	Ľ		1 0000	0,000	0000	0,0000	0000	0,000	0,0000	0.0000	0.0000	0.0000	0.0000	0,0000	0,0000

-----

\*

Table 2. (Continued).

### Sources and Assumptions

Results of the XRF and discriminant function analysis (Table 3) are interpreted as indicating that the 49 obsidian samples were derived from five New Mexico sources: Grants Ridge; Jemez; Rio Grande Pleistocence Terrace Gravels, Cochiti Vicinity; Rio Grande Pleistocene Terrace Gravels, Las Cruces Vicinity; Rio Grande Pleistocene Terrace Gravels, Los Lunas Vicinity; as well as two Colorado sources: Beaver Creek and Cochetopa (Figure 1 illustrates the general locations of these sources).

The obsidian source analysis indicates that obsidian procurement was to the north, south, and east of LA 9075. No apparent patterning of obsidian procurement could be seen through time. Archaic age samples were found in all but two of the sources. However, the actual number of samples associated with chronometric data is small and many of the analyzed samples were associated with unknown time periods. In addition, the number of obsidian artifacts in this sample does not allow one to make absolute statements or interpretations of the data. If anything, the results of this study should be tested as other data are obtained and analyzed.

### **OBSIDIAN HYDRATION ANALYSIS OF LA 9075 (LA VEGA) OBSIDIAN SAMPLES**

### Method s

All samples were prepared using the methods outlined by Michels and Tsong (1980) and Michels and Bebrich (1971). The first step in the procedure was to apply isotropic epoxy to the surface of the obsidian sample. The obsidian was then heated in a kiln at  $140^{\circ}$ F ( $60^{\circ}$ C) for two hours to insure maximum cure. It has been demonstrated that the epoxy protects the hydration surface of the obsidian during sawing (Katsui and Kondo 1976).

Next, a wedge was cut from each sample by making two parallel cuts perpendicular to the edge of the artifact. An oil-cooled Raytech Trimsaw with a 4inch diamond-edged blade was used. The wedge is then removed from the artifact. The wedge was cleaned with soap and ethyl alcohol to remove any remaining traces of oil.

The initial grinding phase was begun by mounting the wedge onto a glass microscope slide. Lakeside thermoplastic (quartz) cement was used as the mounting medium. The catalog number of the sample was etched onto the slide to protect provenience. The wedge was ground to approximately half of its original thickness using a slurry of water and fine-grained (400) corundum grit. All grinding was done by hand on a glass plate using a "Figure-8" motion.

After the wedge was ground halfway, the slide was cleaned to remove traces of grit, a pencil line was drawn on the wedge to mark the hydrated surfaces of the piece, and the wedge was now ground (in the same manner as described above) to an approximate thickness of .003 inch. This maximizes the optical qualities of the obsidian under the microscope.

The final stage of sample preparation was the application of the cover slip. All cover slips were applied using heated Canada Balsam instead of the Lakeside thermoplastic (quartz) cement. The mounting medium was changed at this point simply because it was found that fewer and smaller air bubbles are created using the

Sample N.         Source         Rc1         C         BB         BC         GR         J         Rc3         Rc3         Hc3         Hc3 </th <th></th> <th>Known Sources</th> <th>· · · ·</th> <th></th> <th></th> <th></th> <th></th> <th>Known S</th> <th>Sources</th> <th></th> <th></th> <th></th> <th></th> <th></th> <th></th> <th></th> <th></th>		Known Sources	· · · ·					Known S	Sources								
00-1-101         J         0.0000 <th>š</th> <th>mple No.</th> <th>Classifie Source</th> <th>,</th> <th>C</th> <th>88</th> <th>BC</th> <th>GR</th> <th></th> <th>RG3</th> <th>RG2</th> <th>жс</th> <th>WW</th> <th>MO</th> <th>4 4</th> <th>RH</th> <th>SA</th>	š	mple No.	Classifie Source	,	C	88	BC	GR		RG3	RG2	жс	WW	MO	4 4	RH	SA
00-1-107         J         0.0000 <td></td> <td>10-0-101</td> <td></td> <td>0.0000</td> <td>0.000</td> <td></td> <td>0.000</td> <td>0.000</td> <td>0.9997</td> <td>0.0003</td> <td>0.000</td> <td>0.000</td> <td>0.000</td> <td>0.000</td> <td>0.0000</td> <td>0.000</td> <td>0.000</td>		10-0-101		0.0000	0.000		0.000	0.000	0.9997	0.0003	0.000	0.000	0.000	0.000	0.0000	0.000	0.000
00-0-11         Rc3         0.0000 <td>-</td> <td>10-1-107</td> <td><b>.</b></td> <td>0.000</td> <td>0.0000</td> <td>0.000</td> <td>0.0000</td> <td>0.0000</td> <td>0.9991</td> <td>0.0009</td> <td>0.0000</td> <td>0.0000</td> <td>0.0000</td> <td>0.0000</td> <td>0.0000</td> <td>0.0000</td> <td>0.0000</td>	-	10-1-107	<b>.</b>	0.000	0.0000	0.000	0.0000	0.0000	0.9991	0.0009	0.0000	0.0000	0.0000	0.0000	0.0000	0.0000	0.0000
00-0-15         C         0.0000         0.9947         0.00000         0.0000         0.0000 <td></td> <td>00-0-11</td> <td>RG3</td> <td>0.0000</td> <td>0,0000</td> <td>0,0000</td> <td>0,0000</td> <td>0.000</td> <td>0.0000</td> <td>1.0000</td> <td>0.0000</td> <td>0.0000</td> <td>0.0000</td> <td>0.000</td> <td>0.0000</td> <td>0.0000</td> <td>0.0000</td>		00-0-11	RG3	0.0000	0,0000	0,0000	0,0000	0.000	0.0000	1.0000	0.0000	0.0000	0.0000	0.000	0.0000	0.0000	0.0000
00-0-20         Rci         1.0000         0.0000 <td></td> <td>00-0-15</td> <td>U</td> <td>0.000</td> <td>0.9947</td> <td>0.0000</td> <td>0.0053</td> <td>0.0000</td> <td>0.000</td> <td>0.0000</td> <td>0.0000</td> <td>0.0000</td> <td>0.0000</td> <td>0.0000</td> <td>0.0000</td> <td>0.000</td> <td>0.0000</td>		00-0-15	U	0.000	0.9947	0.0000	0.0053	0.0000	0.000	0.0000	0.0000	0.0000	0.0000	0.0000	0.0000	0.000	0.0000
00-0-21         J         0.00000         0.0000         0.0000 <td></td> <td>00-0-20</td> <td>RG1</td> <td>1.0000</td> <td>0.000</td> <td>0.0000</td> <td>0.000</td> <td>0.0000</td> <td>0,0000</td> <td>0.000</td> <td>0.0000</td> <td>0.0000</td> <td>0.000</td> <td>0.000</td> <td>0.0000</td> <td>0.0000</td> <td>0.0000</td>		00-0-20	RG1	1.0000	0.000	0.0000	0.000	0.0000	0,0000	0.000	0.0000	0.0000	0.000	0.000	0.0000	0.0000	0.0000
00-0-25         Rd3         0.0000 <td></td> <td>00-0-21</td> <td>7</td> <td>0.0000</td> <td>0.000</td> <td>0,000</td> <td>0.0000</td> <td>0.0000</td> <td>0.8187</td> <td>0.1813</td> <td>0.0000</td> <td>0.0000</td> <td>0.0000</td> <td>0.000</td> <td>0.0000</td> <td>0.0000</td> <td>0.000</td>		00-0-21	7	0.0000	0.000	0,000	0.0000	0.0000	0.8187	0.1813	0.0000	0.0000	0.0000	0.000	0.0000	0.0000	0.000
00-0-30         cf         0.0000 <td></td> <td>00-0-25</td> <td>RG3</td> <td>0.0000</td> <td>0.000</td> <td>0.0000</td> <td>0.0000</td> <td>0.0000</td> <td>0.0006</td> <td>0.9994</td> <td>0.0000</td> <td>0.0000</td> <td>0.0000</td> <td>0,0000</td> <td>0.0000</td> <td>0.0000</td> <td>0,0000</td>		00-0-25	RG3	0.0000	0.000	0.0000	0.0000	0.0000	0.0006	0.9994	0.0000	0.0000	0.0000	0,0000	0.0000	0.0000	0,0000
00-0-31         Rd3         0.0000 <td></td> <td>00-0-30</td> <td>g</td> <td>0.000</td> <td>0,0000</td> <td>0.0000</td> <td>0.0000</td> <td>0.9999</td> <td>0.0000</td> <td>0.0000</td> <td>0.000</td> <td>0.0000</td> <td>0.0000</td> <td>0.0000</td> <td>0.000</td> <td>0.0001</td> <td>0.000</td>		00-0-30	g	0.000	0,0000	0.0000	0.0000	0.9999	0.0000	0.0000	0.000	0.0000	0.0000	0.0000	0.000	0.0001	0.000
01-0-12         ck         0.0000 <td></td> <td>00-0-31</td> <td>RG3</td> <td>0.000</td> <td>0.000</td> <td>0000.0</td> <td>0.0000</td> <td>0.0000</td> <td>0.0000</td> <td>1.0000</td> <td>0.000</td> <td>0.0000</td> <td>0.0000</td> <td>0.000</td> <td>0.000</td> <td>0.0000</td> <td>0.000</td>		00-0-31	RG3	0.000	0.000	0000.0	0.0000	0.0000	0.0000	1.0000	0.000	0.0000	0.0000	0.000	0.000	0.0000	0.000
00-0-33         J         0.0000		00-0-32	8	0.000	0.000	0.000	0.0000	0.9895	0.0000	0.0000	0.0105	0.0000	0.000	0.000	0.0000	0.0000	0.0000
00-0-36         Rc3         0.0000 <td></td> <td>00-0-33</td> <td></td> <td>0.000</td> <td>0.000</td> <td>0.000</td> <td>0.0000</td> <td>0.000</td> <td>0.8125</td> <td>0.1875</td> <td>0.0000</td> <td>0.0000</td> <td>0.000</td> <td>0.000</td> <td>0.0000</td> <td>0.0000</td> <td>0.0000</td>		00-0-33		0.000	0.000	0.000	0.0000	0.000	0.8125	0.1875	0.0000	0.0000	0.000	0.000	0.0000	0.0000	0.0000
00-0-37         Rc3         0.0000 <td></td> <td>00-0-36</td> <td>RG3</td> <td>0.000</td> <td>0.000</td> <td>0,0000</td> <td>0,0000</td> <td>0,0000</td> <td>0.0000</td> <td>1.0000</td> <td>0.0000</td> <td>0.0000</td> <td>0.0000</td> <td>0.000</td> <td>0.0000</td> <td>0000.0</td> <td>0.0000</td>		00-0-36	RG3	0.000	0.000	0,0000	0,0000	0,0000	0.0000	1.0000	0.0000	0.0000	0.0000	0.000	0.0000	0000.0	0.0000
00-0-38         RG3         0.0000 <td>1</td> <td>00-0-37</td> <td>RG3</td> <td>0.000</td> <td>0.0000</td> <td>0000"0</td> <td>0.000</td> <td>0.0000</td> <td>0.000</td> <td>1.0000</td> <td>0,0000</td> <td>0.0000</td> <td>0.0000</td> <td>0.0000</td> <td>0.0000</td> <td>0.0000</td> <td>0.000</td>	1	00-0-37	RG3	0.000	0.0000	0000"0	0.000	0.0000	0.000	1.0000	0,0000	0.0000	0.0000	0.0000	0.0000	0.0000	0.000
RG3         0.0000 <td>1</td> <td>00-0-38</td> <td>RG3</td> <td>0.0000</td> <td>0.0000</td> <td>0.0000</td> <td>0,0000</td> <td>0.000</td> <td>0.0004</td> <td>0.9996</td> <td>0.0000</td> <td>0.0000</td> <td>0.0000</td> <td>00000*0</td> <td>0.0000</td> <td>0.0000</td> <td>0.0000</td>	1	00-0-38	RG3	0.0000	0.0000	0.0000	0,0000	0.000	0.0004	0.9996	0.0000	0.0000	0.0000	00000*0	0.0000	0.0000	0.0000
C0.00000.78650.00000.21350.0000 <td></td> <td>27-0-00</td> <td>RG3</td> <td>0.000</td> <td>0.000</td> <td>0.000</td> <td>0.000.0</td> <td>0.000</td> <td>0.0097</td> <td>0.9793</td> <td>0.0000</td> <td>0.0000</td> <td>0.0000</td> <td>0.000</td> <td>0.0000</td> <td>0.0000</td> <td>0.0000</td>		27-0-00	RG3	0.000	0.000	0.000	0.000.0	0.000	0.0097	0.9793	0.0000	0.0000	0.0000	0.000	0.0000	0.0000	0.0000
J0.0000 <td></td> <td>00-0-45</td> <td>U</td> <td>0.0000</td> <td>0.7865</td> <td>0.000</td> <td>0.2135</td> <td>0.000</td> <td>0.0000</td> <td>0.0000</td> <td>0.0000</td> <td>00000"0</td> <td>0,0000</td> <td>0.000</td> <td>0.0000</td> <td>0.000</td> <td>0.000</td>		00-0-45	U	0.0000	0.7865	0.000	0.2135	0.000	0.0000	0.0000	0.0000	00000"0	0,0000	0.000	0.0000	0.000	0.000
Rd30.00000.00000.00000.00000.00000.00000.00000.00000.0000GR0.00000.00000.00000.00000.00000.00000.00000.00000.0000Rd11.00000.00000.00000.00000.00000.00000.00000.00000.0000Rd11.00000.00000.00000.00000.00000.00000.00000.00000.0000Rd11.00000.00000.00000.00000.00000.00000.00000.00000.0000J0.00000.00000.00000.00000.00000.00000.00000.00000.0000J0.00000.00000.00000.00000.00000.00000.00000.00000.0000J0.00000.00000.00000.00000.00000.00000.00000.00000.0000J0.00000.00000.00000.00000.00000.00000.00000.00000.0000J0.00000.00000.00000.00000.00000.00000.00000.0000J0.00000.00000.00000.00000.00000.00000.00000.0000J0.00000.00000.00000.00000.00000.00000.00000.0000J0.00000.00000.00000.00000.00000.00000.00000.0000J0.00000.00000.00000.00000.0000 <td></td> <td>97-0-00</td> <td><b>.</b></td> <td>0.0000</td> <td>0.000</td> <td>0.0000</td> <td>0.000.0</td> <td>0.000</td> <td>1.0000</td> <td>0.0000</td> <td>0.0000</td> <td>0.0000</td> <td>0,0000</td> <td>0.000</td> <td>0.000</td> <td>0.000</td> <td>0,0000</td>		97-0-00	<b>.</b>	0.0000	0.000	0.0000	0.000.0	0.000	1.0000	0.0000	0.0000	0.0000	0,0000	0.000	0.000	0.000	0,0000
GR0.00000.00000.00000.00000.00000.00000.00000.00000.0000RG11.00000.00000.00000.00000.00000.00000.00000.00000.0000RG11.00000.00000.00000.00000.00000.00000.00000.00000.0000RG11.00000.00000.00000.00000.00000.00000.00000.00000.0000J0.00000.00000.00000.00000.00000.00000.00000.00000.0000J0.00000.00000.00000.00000.00000.00000.00000.00000.0000J0.00000.00000.00000.00000.00000.00000.00000.00000.0000J0.00000.00000.00000.00000.00000.00000.00000.00000.0000J0.00000.00000.00000.00000.00000.00000.00000.00000.0000J0.00000.00000.00000.00000.00000.00000.00000.0000J0.00000.00000.00000.00000.00000.00000.00000.0000RG10.00000.00000.00000.00000.00000.00000.00000.0000J0.00000.00000.00000.00000.00000.00000.00000.0000J0.00000.00000.00000.00000.0000 <td></td> <td>00-0-51</td> <td>RG3</td> <td>0.000</td> <td>0.000</td> <td>0.000</td> <td>0.0000</td> <td>0.000</td> <td>0.0669</td> <td>0.9331</td> <td>0.0000</td> <td>0.0000</td> <td>0.0000</td> <td>0.000</td> <td>0.0000</td> <td>0.0000</td> <td>0.0000</td>		00-0-51	RG3	0.000	0.000	0.000	0.0000	0.000	0.0669	0.9331	0.0000	0.0000	0.0000	0.000	0.0000	0.0000	0.0000
RG1         1.0000         0.0000 <td></td> <td>00-0-52</td> <td>5</td> <td>0.0000</td> <td>0.000</td> <td>0.000</td> <td>0.0000</td> <td>1.0000</td> <td>0.0000</td> <td>0,0000</td> <td>0,0000</td> <td>0.0000</td> <td>0.0000</td> <td>0,0000</td> <td>0.0000</td> <td>0.000</td> <td>0.0000</td>		00-0-52	5	0.0000	0.000	0.000	0.0000	1.0000	0.0000	0,0000	0,0000	0.0000	0.0000	0,0000	0.0000	0.000	0.0000
RG3         0.0000 <td></td> <td>109</td> <td>RG1</td> <td>1.0000</td> <td>0.000</td> <td>0.0000</td> <td>0000.0</td> <td>0.000</td> <td>0.0000</td> <td>0.0000</td> <td>0.0000</td> <td>0.0000</td> <td>0.000</td> <td>0.0000</td> <td>0.000</td> <td>0.0000</td> <td>0.0000</td>		109	RG1	1.0000	0.000	0.0000	0000.0	0.000	0.0000	0.0000	0.0000	0.0000	0.000	0.0000	0.000	0.0000	0.0000
RG1         1.0000         0.0000 <td></td> <td>111</td> <td>RG3</td> <td>0.0000</td> <td>0,0000</td> <td>0.0000</td> <td>0.0000</td> <td>0.0000</td> <td>0.1203</td> <td>0.8797</td> <td>0.0000</td> <td>0,0000</td> <td>0.0000</td> <td>0.000</td> <td>0.0000</td> <td>0.0000</td> <td>0.0000</td>		111	RG3	0.0000	0,0000	0.0000	0.0000	0.0000	0.1203	0.8797	0.0000	0,0000	0.0000	0.000	0.0000	0.0000	0.0000
J         0.0000		114	RG1	1.0000	0.0000	0.000	0.0000	0.0000	0.0000	0.000	0.0000	0.0000	0.0000	0.0000	0.0000	0.0000	0.000
J         0.0000		116	-7	0.0000	0.0000		0.0000	0.0000	1.0000	0.0000	0.000.0	0.0000	0.0000	0.000	0.0000	0,0000	0.0000
RG1         0.9032         0.0000 <td></td> <td>119</td> <td>~~&gt;</td> <td>0.0000</td> <td>0.000</td> <td></td> <td>0.000.0</td> <td>0.0000</td> <td>0.9997</td> <td>0.0003</td> <td>0.0000</td> <td>0.0000</td> <td>0.000</td> <td>0,0000</td> <td>0.0000</td> <td>0,0000</td> <td>000010</td>		119	~~>	0.0000	0.000		0.000.0	0.0000	0.9997	0.0003	0.0000	0.0000	0.000	0,0000	0.0000	0,0000	000010
BC         0.0000		11-0-1	RG1	0.9032	0.0000		0.0000	0.0000	0.0968	0.0000	0.0000	0.0000	0.0000	0.000	0.0000	0.0000	0.000
J 0.0000 0.0000 0.0000 0.0000 0.0000 0.9999 0.0001 0.0000 0.0000 0.0000 RG3 0.0000 0.0000 0.0000 0.0000 0.0000 0.1272 0.8728 0.0000 0.0000 0.0000 RG3 0.0000 0.0000 0.0000 0.0000 0.0000 1.0000 0.0000 0.0000 0.0000		11-0-2	BC	0.0000	0.0002		0.9998	0.0000	0.0000	0.000	0.0000	0.0000	0.0000	0.000	0.000	0.000	0.0000
RG3         0.0000 <td></td> <td>11-0-3</td> <td>~,</td> <td>0.0000</td> <td>0.0000</td> <td></td> <td>0.0000</td> <td>0.0000</td> <td>0.9999</td> <td>0.0001</td> <td>0.0000</td> <td>0.0000</td> <td>0.0000</td> <td>0.0000</td> <td>0.0000</td> <td>0.0000</td> <td>0.0000</td>		11-0-3	~,	0.0000	0.0000		0.0000	0.0000	0.9999	0.0001	0.0000	0.0000	0.0000	0.0000	0.0000	0.0000	0.0000
RG3 0.0000 0.0000 0.0000 0.0000 0.0000 0.0000 1.0000 0.0000 0.0000 0.0000 J 0.0000 0.0000 0.0047 0.0000 0.0000 0.9934 0.0018 0.0000 0.0000 0.0000		11-0-4	RG3	0.000	0.0000		0.0000	0,0000	0.1272	0.8728	0,0000	0.0000	0.000	0.000	0.0000	0.0000	0.0000
J 0.0000 0.0000 0.0007 0.0000 0.0000 0.9934 0.0018 0.0000 0.0000 0.0000		11-1-550	RG3	0.0000	0.0000		0.000	0.0000	0.000	1.0000	0.000	0.0000	0*0000	0,0000	0.0000	0.0000	0.000
		124	ŗ	0*0000	0.0000		0.0000	0.0000	0.9934	0.0018	0.0000	0.0000	0.000	0.0000	0,0000	0,0000	0.0000

						Known S	Sources								
Sample No.	Classified Source R	RG1	υ	88	BC	GR GR	, , ,	RG3	RG2	MC	WW	OW	dd	НЯ	SA
126	RG3	0.0000	0.0000	0.0000	0.0000	0,0000	0.0000	1.0000	0.0000	0.0000	0.0000	0.000	0.0000	0.0000	0.0000
129	RG3	0.0000		0.000	0.000	0.000.0	0.0381	0.9619	0.000	0.000	0.0000	0.0000	0.0000	0.000	0.0000
18-1-76	7	0.0000	-	0.000.0	0.0000	0.000	0.9981	0.000	0.000	0.000	0.000	0,0000	0.000	0.000.0	0,0000
19-f-79	3C	0.0000	0.000	0.000	1.0000	0.000	0.000	0.0000	0,0000	0.000	0.000	0,0000	0.0000	0.000	0.000
19-f-80	RG1	1.0000	0.000	0.000	0.000	0.000.0	0.0000	0.000	0.000	0.000	0.0000	0.000	0,0000	0.000	0.000
19-f-82	RG1	1.0000	0.000	0.000	0.000	0.000.0	0.000	0.000	0.000	0.000	0.000	0.000	0.0000	0.000.0	0.0000
19-f-83	RG3	0.000	0.000	0.000	0000"0	0.1449	0.000	0.8398	0.0152	0,0000	0000 0	0.000.0	0,0000	0.000	0.0000
	7	0.000.0	0.000	0.000.0	0.000.0	0.0000	1.0000	0.0000	0.0000	00000-0	0,0000	0.000	0.0000	0.000	0.000
<b>31-7-72</b>	RG2	0.000	0.000	0.000.0	0.000.0	0.0971	0.0000	0.0073	0.8956	0.0000	0.000	0.0000	0.000	0.0000	0.0000
31-4-46	J	0.0000	0.000	0.000	0,0000	0.0000	0.9992	0.0008	0.000	0.0000	0.0000	0.000	0000-0	0.0000	0,0000
31-4-47	GR	0.0000	0.000	0.000.0	0.000.0	0.9753	0.000	0.0245	0.0002	0.000	0.0000	0.000	0.000	0.000	0,000
37-0-1	RG3	0.000	0.000	0.000	0000.0	0.0021	0.0028	0.9086	0.0173	0.000	0.0000	0.0000	0.000.0	0.000	0.0000
37-0-2	BC	0.0000	0.0001	0.000	0.9999	0000.0	0.000	0.000	0.0000	0.0000	0.0000	0.0000	0.000	0.0000	0.000
37-0-3	RG3	0.0000	0.0000	0.0000	0.000	0.0000	0.000	1.0000	0.0000	0,0000	0.0000	0.0000	0.000	0.0000	0.000
37-0-4	-7	0.0011	0.000	0.0000	0.0000	0.000	0.9845	0.0000	0.000	0.0010	0000-0	0.000	0.0135	0.0000	0.000
37-0-5	BC	0.0000	0.0000	0.000	1.0000	0.000	0.000	0.0000	0.0000	0.0000	0.000	0.000	0.0000	0.000.0	0.000
37-0-642	-	0.000	0.000	0.000	0.0000	0.000	0.9999	0.0001	0.0000	0.0000	0.0000	0.000	0.0000	0.000	0000-0
39-0-65	7	0.0000	0.000	0.000	0.000	0.0000	1.0000	0.0000	0.0000	0.0000	0.0000	0.000	0.0000	0.000.0	0.000
57-0-1	-	0.0000	0,000	0,000	0000 0	0,000	1 0000	0000 0	0000	0000 0	0000 0	0000 0	0000 0	0000 0	0000 0

Table 3. (Continued).

ł

i

.......

Canada Balsam during cover slip application. The clarity of the slide was greatly improved using Canada Balsam.

All hydration rims were observed and measured using a Nikon Labophot POL petrographic microscope with a polarized light source (X-Nichols) and a 1/4 wave/red tint plate at 600 diameters. The tint plate creates a dark background upon which the hydration rim appears blue due to the difference in biorefringence. This helps to differentiate the interior of the hydration rim, thus making measurements more accurate.

All measurements were done with a filar eyepiece interfaced with a TI-50 calculator for automatic data recording. At the beginning of each day, the optics of the microscope were calibrated against a standard to compensate for any changes in barometric pressure and temperature. Measurements were taken by two independent observers. Exterior sides of the samples were scanned to find the widest and narrowest portions of the hydration rim. Each observer made five measurements at five different locations. The ten measurements were then averaged and the depth of the hydration rim (in microns) and the standard deviation were calculated. The two observers worked no more than four consecutive hours to reduce the chance of error due to eye strain. In cases where neither observer could identify a rim, a third independent observer was asked to examine the slide. If no rim was found by the third observer, a second slide was prepared and the procedure repeated. If no rim was observed on the second slide, it was assumed there was none present on the sample.

All measurements and calculations were recorded on ENMU-OHL data sheets. Other notable optical observations (i.e., hydration rims along cracks, quality of hydration rim, etc.) also were recorded.

#### Results

Of the 49 samples analyzed through XRF, rim measurements were obtained on only 29. This is because 15 of the items were tachylite and lack the translucency necessary for reading rims. The remaining five were each prepared twice and no measurable hydration rim was obtained for any of them. Table 4 presents the rim measurements obtained for each sample grouped by source. One general statement about the measurements is that there are some very large rim measurements present and in a relative sense this could indicate the presence of an old component at the site. The artifacts are discussed by source below.

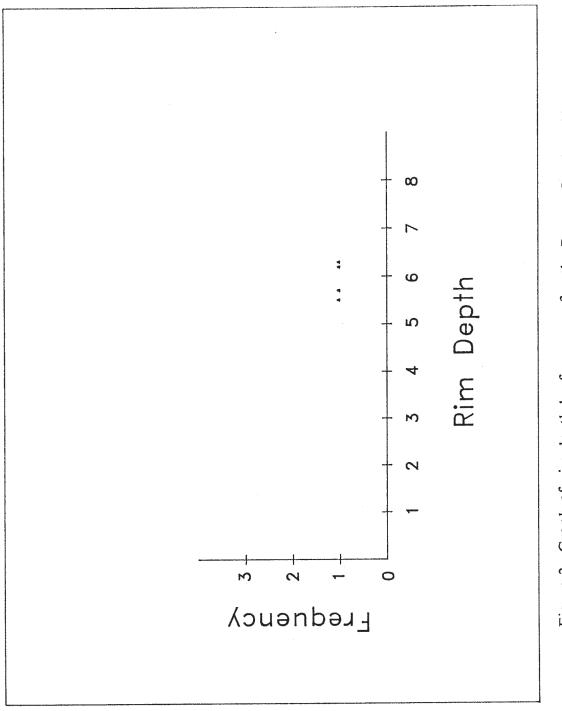
Beaver Creek. Four of the artifacts sourced as Beaver Creek obsidian and have rim measurements ranging from 5.5 to 6.3 microns. This is a relatively tight cluster of larger rim measurements (Figure 2). But, all of these artifacts are from an unknown time period and the hydration rate for this source is not known. Therefore, no definitive interpretations can be offered.

*Cochetopa.* Only one artifact with a rim measurement sourced to Cochetopa. The artifact is a Bajada point fragment and has a rim depth of 7.0 microns. No interpretations can be made on the basis of this one artifact.

*Rio Grande Pleistocene Terrace Gravels, Cochiti Vicinity.* Of the four artifacts with rim measurements sourcing to this group, one has a depth of 3.2 microns and the others 6.1, 7.5, and 8.8 respectively. These artifacts are all from an unknown time period, but there does appear to be a cluster of larger (perhaps indicating greater age)

		Dim Dooth	Standard
Sample No.	Source	Rim Depth (in microns)	
19-f-79	Beaver Creek, CO	5.5	0.5
37-0-2	Beaver Creek, CO	5.8	0.6
11-0-2	Beaver Creek, CO	6.2	0.7
37-0-5	Beaver Creek, CO	6.3	0.5
00-0-15	Cochetopa, CO	7.0	0.6
119	Jemez	3.0	0.2
00-0-101	Jemez	3.3	0.6
18-1-76	Jemez	3.6	0.3
124	Jemez	3.7	0.5
11-0-3	Jemez	4.3	1.0
116	Jemez	4.6	0.5
39-0-65	Jemez	4.6	0.4
57-0-1	Jemez	4.6	0.6
37-0-4	Jemez	5.3	0.3
31-4-46	Jemez	5.4	0.3
00-0-21	Jemez	5.5	0.2
00-0-46	Jemez	5.7	0.6
109	Rio Grande Pleistocene Terrace Gravels, Cochiti Vicinity	3.2	0.4
19-f-80	Rio Grande Pleistocene Terrace Gravels, Cochiti Vicinity	6.1	0.3
00-0-20	Rio Grande Pleistocene Terrace Gravels, Cochiti Vicinity	7.5	0.6
11-0-1	Rio Grande Pleistocene Terrace Gravels, Cochiti Vicinity	8.8	0.5
126	Rio Grande Pleistocene Terrace Gravels, Las Cruces Vicinity	2.1	0.3
111	Rio Grande Pleistocene Terrace Gravels, Las Cruces Vicinity	3.4	0.6
129	Rio Grande Pleistocene Terrace Gravels, Las Cruces Vicinity	4.6	0.4
00-0-42	Rio Grande Pleistocene Terrace Gravels, Las Cruces Vicinity	4.6	0.3
37-0-3	Rio Grande Pleistocene Terrace Gravels, Las Cruces Vicinity	5.8	0.5
00-0-25	Rio Grande Pleistocene Terrace Gravels, Las Cruces Vicinity	6.3	0.6
11-0-4	Rio Grande Pleistocene Terrace Gravels, Las Cruces Vicinity	6.8	0.4
00-0-11	Rio Grande Pleistocene Terrace Gravels, Las Cruces Vicinity	7.3	0.6

Table 4. Rim Measurements for Archaeological Samples.





rim measurements (Figure 3). The hydration rate for this source is not known and so no absolute dates can be determined for these artifacts.

Rio Grande Pleistocene Terrace Gravels, Las Cruces Vicinity. These artifacts have a more general distribution of rim measurements ranging from 3.1 to 7.3 microns (Figure 4). All but two of these artifacts are from an unknown time period. The other two are a San Jose point fragment and a Bajada point fragment. The older Bajada point does have a larger rim depth than the San Jose point which makes sense culturally (cf. Irwin-Williams 1973). The hydration rate for this source is not known and no absolute dates can be determined for these artifacts. Michels (1983, 1984a, 1984b, 1984c, 1984d, 1984e, 1986) has several hydration rates for Rio Grande gravel groups, but it is not possible to be sure which of his groups, if any, are the same as ENMU-OHL gravel groups.

Jemez. Twelve artifacts with rim measurements sourced as Jemez. They have rim depths ranging from 3.0 to 5.7 microns and appear to be somewhat randomly distributed around the median of 4.6 (Figure 5). Four samples are associated with point types and the remaining 8 are from unknown time periods. Sample 39-0-65 is a possible Folsom fragment, 57-0-1 is a possible Eden fragment, 00-0-46 is an Armijo fragment, and 00-0-21 is a Bajada fragment. However, there is no relative pattern to the rim depths for these four points. The Folsom and Eden artifacts have the same rim depth (4.6) which is smaller than either the Armijo (5.7 microns) or Bajada (5.5 microns) artifacts.

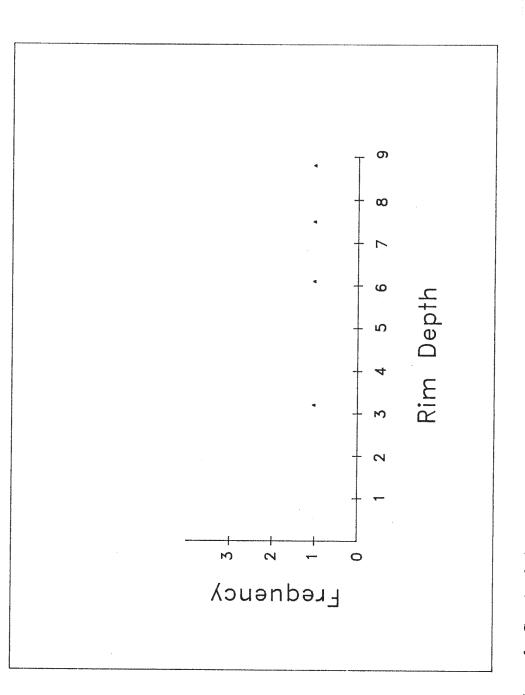
Dates were obtained for these samples using Michels' (1987) Cerro del Medio (Jemez Mtn.) hydration rate. These dates are presented in Table 5. These dates do not associate very well with the known (i.e., published) dates for the point types. This may be due to several reasons. The hydration rims were difficult to measure on many of the samples (as seen by the high standard deviations and possibly due to weathering of the surface artifacts) and could affect accuracy. Also, given the great variability within obsidian flows, it is difficult to base a hydration rate on just a few samples (as Michels' Cerro del Medio rate is). Michels' samples may derive from a different flow than ENMU-OHL's Jemez source and therefore the hydration rate he determined may not.

#### SUMMARY

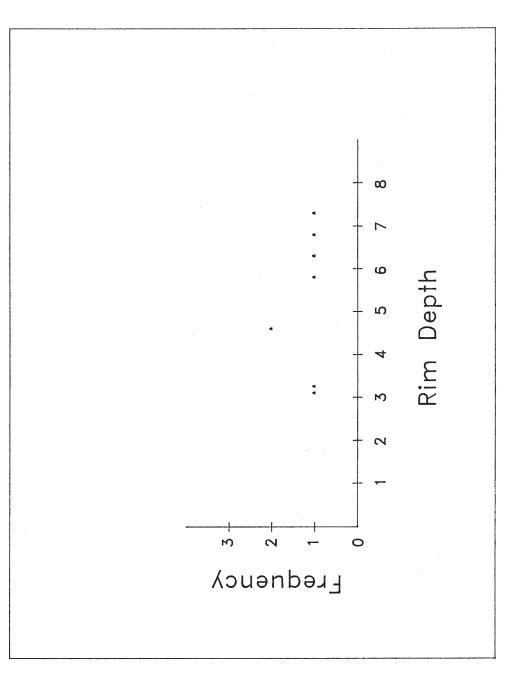
Results of XRF and discriminant analysis of the 49 artifacts indicates that they are derived from several sources. Five of these are New Mexico sources and two are from Colorado obsidian sources. It was not possible to discern obsidian procurement patterns through time based on this sample and the information known about the artifacts. Although many of the original 125 artifacts submitted by MNM were projectile points, only a few of these were actually obsidian and could be used for analysis. As a result many of the sourced artifacts were from unknown time periods.

For various reasons, mentioned previously, rim measurements were obtained for only 29 of the 49 sourced artifacts. There did not appear to be any relative relationship between rim measurements for the most part. Most of the artifacts were flakes and debitage not associated with any specific time period.

Obsidian hydration dates were calculated for the 12 artifacts that sourced as Jemez. These dates did not correlate well with published dates for the known









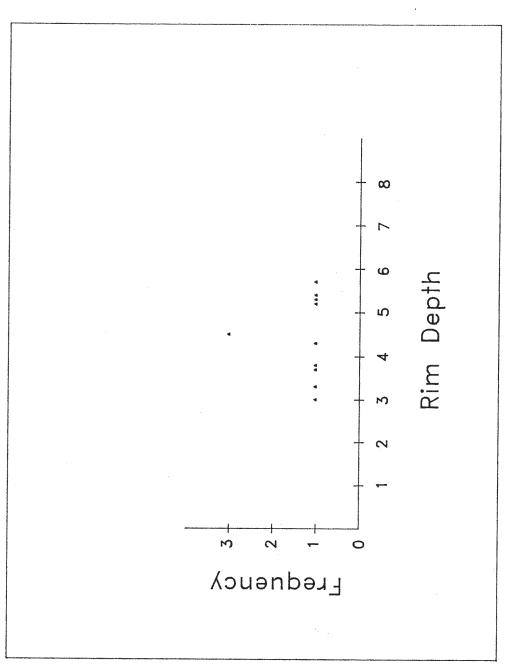


Figure 5. Graph of rim depth by frequency for the Jemez artifacts.

Sample No.	Obsidian Hydration Date
119	2535 B.P. +/- 350
00-0-1-1	3067 B.P. +/- 1218
18-1-76	3651 B.P. +/- 634
124	3856 B.P. +/- 1113
11-0-3	5208 B.P. +/- 2705
116	5961 B.P. +/- 1367
39-0-65	5961 B.P. +/- 1081
57-0-1	5961 B.P. +/- 1656
37-0-4	7912 B.P. +/- 922
31-4-46	8214 B.P. +/- 938
00-0-21	8521 B.P. +/- 631
00-0-46	9152 B.P. +/- 2028

Table 5. Obsidian Hydration Dates for Jemez Archaeological Samples.

projectile point types in the sample. Several factors could account for this discrepancy. On many of the artifacts, hydration rims were very variable and hard to measure (as evidenced by the high standard deviations and possibly due to surface weathering of the samples). An inaccurate rim measurement would affect the obtained date. Another possibility is that the hydration rate established by Michels (1987) for the Cerro del Medio (Jemez Mtn.) source does not apply to ENMU-OHL's Jemez source. There is great geochemical variability in obsidian flows and it is difficult to establish hydration rates based on only a few samples (as Michels does). It is possible that our Jemez source samples are from a different flow and may have a different hydration rate.

In summary, this study has shown that several different obsidian sources were utilized by the occupants of LA 9075. If other chronometric data exists for the site and can be correlated with the obsidian samples, it may be possible for MNM to chart obsidian procurement patterns through time. This would be an excellent way to study prehistoric exchange systems.

### **REFERENCES CITED**

### Dixon, J.E.

1976 Obsidian Characterization Studies in the Mediterranean and the Near East. In Advances in Obsidian Glass Studies: Archaeological and Geochemical Perspectives, edited by R.E. Taylor, pp. 288-333. Noyes Press, New Jersey.

#### Ericson, J.E.

1981 Exchange and Production Systems in California Prehistory: The Results of Hydration Dating and Chemical Characterization of Obsidian Sources. British Archaeological Reports, International Series 110.

### Ericson, J.E., T.A. Hagan, and C.W. Chesterman

1976 Prehistoric Obsidian in California II: Geologic and Geographic Aspects. In Advances in Obsidian Glass Studies: Archaeological and Geochemical Perspectives, edited by R.E. Taylor, pp. 218-239. Noyes Press, New Jersey.

### Hoffer, J.M.

1985 Chemical Analysis of Archaeological Samples by Energy Dispersive X-Ray Fluorescence. Ms. in possess of author.

### Hughes, R.E.

1986 Diachronic Variability in Obsidian Procurement Patterns in Northeastern California and Southcentral Oregon. University of California Publications in Anthropology 17.

### Irwin-Williams, C.

1973 The Oshara Tradition: Origins of Anasazi Culture. Eastern New Mexico University Contributions in Anthropology 5(1). Eastern New Mexico University, Portales.

### Jack, R.N.

1976 Prehistoric Obsidian in California I: Geochemical Aspects. In Advances in Obsidian Glass Studies: Archaeological and Geochemical Perspectives, edited by R.E. Taylor, pp. 183-217. Noyes Press, New Jersey.

### Katsui, Y., and Y. Kondo

1976 Variation in Obsidian Hydration Rates for Hokkaido, Northern Japan. In Advances in Obsidian Glass Studies: Archaeological and Geochemical Perspectives, edited by R.E. Taylor, pp. 120-140. Noyes Press, New Jersey.

### Lister, D.B.

1975 Application of Energy Dispersive X-Ray Fluorescence. Instrument Society of America AID 75437:143-151.

### Lucdtke, B.E.

1979 The Identification of Sources of Chert Artifacts. American Antiquity 44(4):744-757.

Michels, J.W.

- 1983 Hydration Rate Constants for Rio Grande Gravels Group 2, Dona Ana County, New Mexico. Mohlab Tcchnical Report No. 27. Mohlab, State College, Pennsylvania.
- 1984a Hydration Rate Constants for Rio Grande Gravels Group 1, Dona Ana County, New Mexico. Mohlab Tcchnical Report No. 32. Mohlab, State College, Pennsylvania.
- 1984b Hydration Rate Constants for Rio Grande Gravels Group 6, Dona Ana County, New Mexico. Mohlab Technical Report No. 36. Mohlab, State College, Pennsylvania.
- 1984c Hydration Rate Constants for Rio Grande Gravels Group 3, Dona Ana County, New Mexico. Mohlab Technical Report No. 37. Mohlab, State College, Pennsylvania.
- 1984d Hydration Rate Constants for Rio Grande Gravels Group 4, Dona Ana County, New Mexico. Mohlab Technical Report No. 38. Mohlab, State College, Pennsylvania.
- 1984e Hydration Rate Constants for Rio Grande Gravels Group 7. Dona Ana County, New Mexico. Mohlab Tcchnical Report No. 43. Mohlab, State College, Pennsylvania.
- 1986 Hydration Rate Constants for Rio Grande Gravels Group 8, Dona Ana County, New Mexico. Mohlab Technical Report No. 58. Mohlab, State College, Pennsylvania.
- 1987 Hydration Rate Constants for Cerro del Medio (Jemez Mtn.) Obsidian, Sandoval County, New Mexico. Mohlab Technical Report No. 31. Mohlab, State College, Pennsylvania.

Michels, J.W., and C.A. Bebrich

1971 Obsidian Hydration Dating. In Dating Techniques for the Archaeologist, edited by H.N. Michael and E.K. Ralph, pp. 164-221. MIT Press, Cambridge, Massachusetts.

Michels, J.W., and I.S.T. Tsong

1980 Obsidian Hydration Dating: A Coming of Age. In Advances in Archaeological Method and Theory, vol. 3, edited by M.B. Schiffer, pp. 405-444. Academic Press, New York.

Nelson, F.W., and R.D. Holmes

1979 Trace Element Analysis of Obsidian Sources and Artifacts from Western Utah. Antiquities Section Selected Papers 15. Utah State Historical Society, Salt Lake City.

Newman, J.R., and R.L. Neilsen

1985 Initial Notes on the X-Ray Fluorescence Sourcing of Northern New Mexico Obsidians. Journal of Field Archaeology 12(3):377-383.

Reeves, R.D., and G.K. Ward

1976 Characterization Studies of New Zealand Obsidians: Toward a Regional Prehistory. In Advances in Obsidian Glass Studies: Archaeological and Geochemical Perspectives, edited by R.E. Taylor, pp. 259-287. Noyes Press, New Jersey.

Sappington, R.L., and C. Cameron

1981 Obsidian Procurement at Chaco Canyon, New Mexico A.D. 500-1200. Paper Presented at the Forty-Sixth Annual Meeting of the Society for American Archaeology, San Diego.

Stross, F.H., T.R. Hester, R.F. Heizer, and R.N. Jack

1976 Chemical and Archaeological Studies of Mesoamerican Obsidian. In Advances in Obsidian Glass Studies: Archaeological and Geochemical Perspectives, edited by R.E. Taylor, pp. 240-258. Noves Press, New Jersey.

Ward, G.K.

1974 Comparison of Source and Artifact Characterization Data Using a Generalized Distance Measure. American Antiquity 39(3):473-477.

Warren, A.H.

1977 Geology and Prehistoric Mineral Resources: White Rock Canyon, Sandoval County, New Mexico. In Archaeological Investigations in Cochiti Reservoir, New Mexico Volume I: A Survey of Regional Variability, edited by Jan V. Biela and Richard C. Chapman, pp. 15-30. Office of Contract Archaeology, University of New Mexico, Albuquerque.

Warren, A.H. (compiler)

1979 Lithic Identification and Quarry Source Workshop. New Mexico State University, Cultural Resources Management Workshop, February 22-23, 1979, Las Cruces.

### **APPENDIX 3**

# **POLLEN ANALYSIS**



## 2 INTRODUCTION

Archeological excavations were conducted by the Laboratory of Anthropology (LA), Museum of New Mexico, at a large multi-component site in the State Highway 53 right-of-way south of Grants, New Mexico. Diagnostic artifacts indicate Paleo-Indian, Archaic, Basketmaker, and Anasazi components (Jeff Boyer, letter 27 January 1988). Under the general direction of Richard Sullivan, numerous pit features were excavated and sampled for pollen and macrobotanical analyses in March and April of 1987. Eighteen of the pollen samples sent to the Castetter Laboratory of Ethnobotanical Studies (CLES), University of New Mexico, were analyzed and are reported here. Proveniences of the analyzed samples are listed in Table 1. I have not visited the site area.

# TABLE 1: PROVENIENCES OF SAMPLES ANALYZED FOR POLLEN CONTENT,SITE LA 9075, LA VEGA, VALENCIA COUNTY, NEW MEXICO

CLES NO.	LA NO.	PROVENIENCE
Locus 19 f	eatures	
88045	634	Fill at base of F-19a, mealing area?
88044	633	Fill at base of F-19a associated with F-19a1
88056	191	Fill at base of F-19a1, storage bin
88047	190	Clay liner of F-19a1, storage bin
88040	225	Fill 30 cm BS of F-19b, storage bin
88049	231	Fill 67 cm BS of F-19b, storage bin
88048	242	Clay liner at base of F-19b, storage bin
88042	651	Fill at base of F-19d1, pit
88043	650	Clay liner at base of F-19d1, pit
88046	700	Fill at inferred base of F-19d2, pit
88053	681	Fill of W 1/2 of F-19f, shallow basin
88041	678	Fill at base of F-19f, shallow basin
88055	717	Darkest fill of F-19g, burned pit
88054	755	Darkest fill of F-19h, shallow basin
88052	725	Fill at base of F-19h, shallow basin
Other feat	ures	
88057	53	Fill at base of F-18, burned pit
88050	146	Fill (Level 2) of F-31, unburned pit
88051	236	Fill at base of F-31, unburned pit
88058	705	Modern surface pollen sample taken 22 April 1987

Results of the pollen analysis will be presented by groups of features, following a discussion of laboratory techniques and pertinent analytical considerations.

# Laboratory Techniques: Pollen Samples

Chemical extractions of the pollen samples were performed by CLES personnel using a procedure designed for arid Southwest sediments. This process involves chemical dissolution of carbonates and silicates, chemical acetolysis of organics and cellulose, and mechanical removal of fine charcoal by centrifuge-assisted washes with dilute methanol. The process is described in detail as follows:

1) Each sample was passed through a tea strainer (mesh openings of about 2 mm) into a beaker to a total screened weight of 25 grams. The sediments were dry. Each screened sample was "spiked" with three tablets of pressed Lycopodium (clubmoss) spores (batch 201890, Dept. Quat. Geol., Lund, Sweden), for a total addition of 33,900 +/- 400 marker grains.

2) Concentrated hydrochloric acid (38%) was added to remove carbonates, and the samples were allowed to sit overnight.

3) Distilled water was added to the samples, and the acid and dissolved carbonates washed out by repeated centrifugation at 2,000 RPM in tapered 50 ml tubes. The concentrated residues were transferred back into numbered beakers and more distilled water was added. The water-sediment mixture was swirled, allowed to sit 10 seconds, and the fines decanted off of the settled heavy residue into another beaker. This process, essentially similar to bulk soil flotation, differentially floated off light materials, including pollen grains, from heavier non-palynological matter. The fine "floated" fractions were concentrated by centrifugation at 2,000 RPM; the heavy fraction remaining in the beakers was discarded.

4) The fine fractions were transferred back into numbered plastic beakers and mixed with 48% hydrofluoric acid to remove smaller silicates. This mixture was stirred occasionally and allowed to sit overnight.

5) Distilled water was added to dilute the acid-residue mixture, which was transferred to the 50-ml centrifuge tubes again. Centrifugation and washing of the compacted residue with distilled water was repeated as above to remove acid and dissolved siliceous compounds. 6) Trisodium phosphate (5% solution), a wetting agent, was mixed with the residue and centrifuged. Repeated centrifuge-assisted rinses with distilled water subsequently removed much fine charcoal and small organic matter. Remaining residues were washed with glacial acetic acid to remove remaining water in preparation for acetolysis.

7) Acetolysis mixture (9 parts acetic acid anhydride to 1 part concentrated sulfuric acid) was added to the residues in the plastic centrifuge tubes to destroy small organic particles. The tubes were heated in a boiling water bath for 5 minutes, followed by cooling in another water bath for about 5 minutes. The residues were compacted by centrifugation and the acetolysis mixture poured off. Multiple centrifuge-assisted washes with distilled water followed to remove remaining traces of acid and dissolved organic compounds. Total exposure of the residues to acetolysis mixture was about 15 minutes.

8) The samples were washed in warm dilute methanol, and small silicates, organic material, and charcoal were differentially floated off of the palyniferous residues by centrifugation at 2,000 RPM for time periods varying from 60 to 90 seconds. Remaining residues were stained with Saffranin 0, mixed with liquid glycerol, and stored in 3-dram stoppered vials.

Microscope slides were made using liquid glycerol as the mounting medium under 22 x 22 mm cover slips sealed with fingernail polish. The liquid mounting medium allowed the grains to be turned over during microscopy, facilitating identifications. The slides were counted using a Nikon Alphaphot microscope at a magnification of 400X. Identifications were made to the family or genus level, as possible. Grains which could not be identified despite well-preserved morphological details were tallied as "Unknowns." Pollen grains too degraded (corroded or crumpled) to identify further were tallied as "Unidentifiable." Grains which occurred as clumps were counted as a single occurrence (one grain), and notes were made of the number of grains visible in each clump.

The artificial category of juniper/cottonwood (<u>Juniperus/Populus</u>) reflects uncertainties in the identification of individual grains due to similarities of size and surface details. A flattened spherical grain with faint speckles on its surfaces could be either a degraded cottonwood or juniper grain, or even a spore. The presence of spores in all of the pollen samples prompted caution in identifications of questionable grains, and the combination of juniper and cottonwood pollen grains in this analysis was thought to be a more useful compromise than counting the ambiguous grains among the Unidentifiables.

The degree of preservation of the spines present on grains from the Compositae is also crucial to their identification. Grains bearing spines  $2.5\mu$  or lower are classed as Low-Spine Composites, with the working assumption that these were produced by the primarily wind-pollinated genera of the family. Grains bearing spines longer than  $2.5\mu$  are classed as High-Spine Composites, with the working assumption that these were produced by the primarily insect-pollinated genera of the family. Problems enter when the spines are normally  $2.5\mu$  long, as for primarily insect-pollinated snakeweed (Xanthocephalum/Gutierrezia). In the present study, grains of snakeweed are probably included with the Low-Spine Composites because of the shortness of the spines.

Only nineteen pollen types were recognized from the modern and archeological pollen samples, as listed in Table 2. Preservation of the pollen grains was generally fair to poor, with from 3% to a high of 40% of the total count in the pollen-sufficient archeological samples being unidentifiable due to severe degradation.

Five of the 18 archeological samples contained pollen grains too poorly preserved to warrant extensive counting, either because of low numbers of pollen grains (samples 190, 650, 651, and 700), or a very high percentage of Unidentifiable grains (14 out of 31 pollen grains, sample 236). The slides of all 18 archeological samples were completely scanned at 200X, following the regular count, in search of the larger pollen grains of cultivated plants. None was seen in any of the slides.

# Limitations of Pollen Data

Two related but separate statistical considerations should be considered in order to evaluate the pollen data reported here. The first consideration is the "200-grain count" derived from the work of Barkley (1934), and expanded by Martin (1963: 30-31). Counting pollen grains to a total of 200 per sample allows the microscopist to produce results with a 0.90 coefficient of reliability. Taxa occurring in numbers too low to be seen at this level of accuracy are considered too minor to affect the analytical utility of the count. Counting more than 200 grains would increase the accuracy or "statistical validity" of the analysis, but at the expense of greatly increased time at the microscope. Fewer grains than 200 can

## 6

# TABLE 2: POLLEN TYPES IDENTIFIED IN SAMPLES FROMSITE LA 9075, LA VEGA, VALENCIA COUNTY, NEW MEXICO

TAXON	COMMON NAME
Pinaceae	saccate genera of the Pine family
<u>Picea</u>	Spruce
<u>Pinus</u>	Pine
Juniperus/Populus	Juniper ( <u>Juniperus</u> ) and Cottonwood ( <u>Populus</u> )
	types, combined here due to uncertain
0	identification of individual grains
Quercus	Oak
<u>Ulmus</u>	Elm Alder
Alnus	Aldel
Cheno/Am	genera of the Goosefoot family (Chenopodiaceae)
	and species of the genus <u>Amaranthus</u> (pigweed)
<u>Sarcobatus</u>	Greasewood
<u>Ephedra</u>	Mormon Tea
Gramineae	genera of the Grass family
<u>Typha</u>	Cattail, here seen as single grains as well as in groups of 2, 3, and 4 grains
Low-Spine Compositae	wind-pollinated genera of the Sunflower family
Artemisia	Sagebrush
High-Spine Compositae	insect-pollinated genera of the Sunflower family
Cichorieae	insect-pollinated genera of the Chicory tribe of
	the Sunflower family
<u>Sphaeralcea</u>	Globemallow
<u>Eriogonum</u>	Wild Buckwheat
Onagraceae	genera of the Evening Primrose family

certainly be counted, but with a sharp decline in accuracy in terms of the kinds of pollen present in the sample.

The second consideration is the "1000-grain-per-gram" rule summarized by Hall (1981: 202) and used as an indicator of the degree of pollen destruction in sediment samples from rockshelter contexts. An estimate of the number of pollen grains present in a gram of sample is determined by the addition of known numbers of marker grains ("spike") to the sample at the beginning of the processing procedure (Benninghoff 1962; Maher 1981). Separate tallies are then kept of the spike grains and pollen grains counted under the microscope, allowing the proportion of available pollen grains actually seen to be estimated by means of a mathematical equation. Pollen grains can be recovered in the tens of thousands per gram in well-preserved sediments; amounts fewer than 1000 per gram are a signal to the analyst that the forces of degradation have been at work, or that the potential natural pollen rain has been restricted in some way.

A further refinement of this observation is a categorization of the degree of degradation seen in the pollen grains which do remain for analysis in a sample. It is known that the pollen grains from different taxa do not degrade at the same rate, rather that degradation is differential (Holloway 1981, and references cited therein). Some pollen taxa are relatively resistant to destruction, remaining part of the pollen record long after other types have disappeared altogether. Many pollen types readily degrade beyond recognition, while others are so distinct in shape that they remain recognizable even when degraded to optically clear "ghost grains" lacking sufficient structure to take up stain. Thus, differential degradation is compounded by differential recognition. Cushing (1967) devised a six-step scale for preservation/degradation observations; Hall (1981) refined this to a four-step scale. The utility of such scales is that they provide quantifiable evidence of degradation independent of the goals of 200-grain counts or 1000 grains per gram. The amounts and degrees of degradation have direct implications for the representativeness of the pollen counted by the analyst.

Since "perfect" pollen grains are rarely seen in archeological samples, degrees of degradation in this analysis have been largely ignored in favor of a single category, the Unidentifiables. These grains are included in the 200grain count. If a pollen grain is well enough preserved to identify to genus or family, that identification is made without special notes being taken of its condition. If, however, a pollen grain is too degraded to assign positively even to family, it is classed as an Unidentifiable with notes as to its condition (degraded or crumpled). Grains which are too degraded to distinguish confidently as a pollen grain or as a spore are not counted at all.

In sum, three considerations must be weighed simultaneously for each pollen spectrum in the following report: statistical validity (200-grain count), relative abundance (1000 grains per gram, "rule of thumb"), and representativeness (degree of degradation). It is possible to have less than 1000 grains of pollen per gram of sample (as from an archeological context which biased the pollen rain, such as an enclosed room), which laboratory procedures could concentrate sufficiently to yield a 200-grain count. Use of such a count from a sample which <u>also</u> contained large numbers of degraded

grains could lead to grossly erroneous conclusions on all fronts, since differential degradation of all taxa originally present in the sediment would result in altered proportions of those still present or in (differentially) recognizable condition. The absence of archeological evidence for structures around the pit features analyzed here, and the frequent presence of fungal hyphae in the samples, suggest that active physical degradation of the deposited pollen spectra is ongoing at La Vega.

## Implications of Sampling Loci

Practically speaking, greater or lesser numbers of pollen grains are recoverable from probably any archeological context. Given this, it follows that the archeological implications of the sampled context become paramount for the interpretation of the recovered pollen spectrum. Just as one example, a pollen sample from pit fill provides pollen information on the fill of the pit. If research questions are directed at events connected with the filling of the pit, the recovered pollen spectrum probably will be appropriate. If, however, research questions are directed at the original function(s) of the pit before it filled, then the recovered pollen spectrum from this sample will probably not be appropriate.

Another example is a pollen sample from a burned feature such as a hearth. Since pollen grains are destroyed by heat (Ruhl 1986) as well as by exposure to fire, it is likely that few, if any, of the pollen grains recovered from such a burned context relate to the use of the feature per se. Rather, it is highly likely that the recovered pollen grains post-date the active (burning) use of the feature, and indeed were preserved by the very absence of burning. However, since hearths are likely depositories for floor sweepings, questions aimed at identifying the plants which were present in the structure (or in the area if the hearth is not inside a structure) are reasonable and could justify the pollen analysis of hearthfill. Finely-tuned research questions are required. In all instances, pollen data should be integrated with flotation data, since each data set is usually preserved by different conditions.

Location-specific archeological considerations usually dictate where pollen samples will be taken. For example, the lack of preserved floor surfaces may require pollen samples to be taken from burned contexts or feature fill. Research questions formulated by the archeologist must be "field tested" to take into account the anticipated recovery of pollen grains from a sampling locus, and the implications of those recovered grains for site formation processes. In sampling situations where feature preservation is good, the decision as to where to sample is easier in one sense, but still requires forethought on the implications of the pollen grains expected to be recovered.

### **RESULTS OF ANALYSIS**

Table 3 presents the pollen spectrum from modern surface sample 705. Its estimated content of over 61,000 grains per gram of sample reflects the pollen contributions of the surrounding vegetation to the exposed sampling location, particularly the combined category of juniper/cottonwood. This category would probably have been much larger if the sample had been taken during peak pollination season for one or the other of the two taxa. Pollen of the combined Cheno/Am type, however, still clearly dominates the spectrum, followed by the contributions of windborne pine family (Pinaceae, pine, and spruce) and sunflower family pollen (Low-Spine Compositae and sagebrush). This general pattern of Cheno/Am dominance followed by Low-Spine Compositae is repeated throughout the archeological samples, with a few exceptions.

Table 3 also presents the pollen spectra of three samples from two archeological pit features. The fill sample from the base of Feature 18, a burned pit or possible fire pit, yielded a pollen spectrum essentially the same as the surface sample except for 6% wind-borne cattail (Typha) pollen. Cattails were not noted as present in the current environment of the site (Jeff Boyer, personal communication 1988), and the pollen type is absent from the surface sample. As commonly seen in this and other samples from La Vega, cattail pollen usually occurs as from two to four grains joined together and shed as a unit. Data on the maximum distance to which the compound grains can be carried are lacking, but Hyde and Adams (1958) illustrated cattail tetrads as forming part of the atmospheric pollen trapped at one or more of 15 collecting stations in England over a 13-year period. Wodehouse (1965: 127-128) similarly reported the presence of single-grained cattail pollen blown from the New Jersey meadows to his Yonkers, New York collecting station atop a building five stories high. Cattail pollen, then, can be expected to be carried some distance from the parent stands by wind currents.

The pollen spectrum from the corresponding sample near the base of Feature 31, an unburned pit, was too altered by degradation to warrant extensive counting (14 out of 31 grains were Unidentifiable, sample 236). Sample 146 from Level 2 of the Feature 31 fill, however, not only generally resembles the surface sample in content, but also contains nearly three

# TABLE 3: POLLEN CONTENT OF THE SURFACE SAMPLE, AND SAMPLES FROM FEATURES 18 AND 31, SITE LA 9075, LA VEGA, VALENCIA COUNTY, NEW MEXICO expressed as percentages \* one or more clumps of 3 or more grains seen during count ( ) number of grains counted in pollen-deficient sample

SAMPLE NO.	modern surface 705	F-18, burned pit, fill at base 53	F-31, unburned pit, Level 2 fill 146	F-31, unburned pit, fill at base <u>236</u>
Pinaceae	4	-	2	-
<u>Picea</u>	0.5	-	0.5	-
Pinus	6	-	2	-
<u>Juniperus/Populus</u>	15*	-	5	-
Quercus	1	-	-	-
Ulmus			-	-
Alnus	-	-	0.5	-
Cheno/Am	65 <del>*</del>	78 <del>×</del>	81*	(13)
<u>Sarcobatus</u>	-	-	-	-
<u>Ephedra</u>	-	-	-	-
Gramineae	1	3	-	(1)
<u>Typha</u>	-	6	2 3	-
Low-Spine Compositae	3	1	3	(2)
<u>Artemisia</u>	3 2 2	0.5	-	. –
High-Spine Compositae	2	-	0.5	-
Cichorieae	-	1	0.5	(1)
<u>Sphaeralcea</u>	0.5	-		-
Eriogonum	-	-	-	-
Onagraceae	-	-	-	-
Unknown	1	0	0.5	0
Unidentifiable	1	10	3	(14 <del>×</del> )
Total Pollen Counted	271	214	262	31
No. Spike Counted	6	17	2	36
No. Grains/g (est.)	<sup>.</sup> 61,246	17,070	177,636	1,168

times the estimated number of pollen grains. The dominant Cheno/Am pollen type was noted during the count as comprising mostly new-looking grains, and the other pollen grains were generally in very good condition. Only 3% of the total pollen grains were unidentifiable as the result of degradation. It is highly likely that the severely degraded pollen spectrum from the lower sample represents the remnants of the in-situ pollen rain, while the aberrant Level 2 spectrum results from modern pollen contamination, possibly as the result of road maintenance activities.

Locus 19 comprised numerous pit features, several of which appeared as clay-lined pits. Three of these (Features 19a1, 19a2, and 19a3) were bell-shaped storage bins associated with a possible mealing area (Feature 19a). Toll (1988) did not find any macrobotanical remains in the flotation samples from these features. Two samples each from one of the storage bins and the possible mealing area were analyzed for pollen content, and the results are presented in Table 4.

Neither sample 634 nor sample 633 from the F-19a possible mealing area yielded pollen from cultivated plants such as corn. Both samples did yield 2% grass pollen, conceivably the result of prehistoric processing of gathered grass seeds, but this low amount is little different from the 1% grass pollen present in the modern surface sample. Both samples evidence lowered percentages of Cheno/Am pollen types, the result of elevated Low-Spine Compositae percentages. However, the prolific production of windborne Low-Spine Compositae pollen types makes these frequencies of 7% and 9% too low to propose as representing exclusively human activities. The relatively high numbers of Unidentifiable grains (25% or 26%) suggests degraded in-situ pollen spectra relatively uncontaminated by modern pollen rain.

Two samples from the Feature 19a1 clay-lined storage bin were analyzed for pollen content. As shown in Table 4, sample 190 from the clay lining itself contained less than 700 pollen grains per gram, a situation repeated for other samples from clay linings in this study, and a situation not uncommon for clay samples in general. Sample 191 from the pit fill near the base contained some 1,700 grains per gram, 36% of which were too degraded to identify. The remaining pollen spectrum is dominated by an even lower percentage of Cheno/Am pollen types (26%) than the possible mealing area samples, and about twice the amount of Low-Spine Compositae (15%) as seen in those samples. As mentioned above, the prolific production of wind-borne Low-Spine Compositae pollen types prompts caution in the reading of this percentage in the storage bin sample as the result of human activities.

# TABLE 4: POLLEN CONTENT OF SAMPLES FROM FEATURE-19A, SITE LA 9075, LA VEGA, VALENCIA COUNTY, NEW MEXICO

expressed as percentages \* one or more clumps of 3 or more grains seen during count () number of grains counted in pollen-deficient sample

SAMPLE NO.	F-19a, mealing area? fill near F-19a2 634	F-19a, mealing area? fill near F-19a1 633	F-19a1, storage bin, fill at base 191	F-19a1, storage bin, clay liner <u>190</u>
Pinaceae	6	-	4	-
<u>Picea</u>	0.5	-	-	
Pinus	3	1	1	_
Juniperus/Populus	7	2	1	(1)
Quercus	1	-		-
<u>Ulmus</u>	-	-	-	-
Alnus	-	0.5	-	-
Cheno/Am	44 <del>×</del>	54 <del>*</del>	26*	(3)
Sarcobatus	_	0.5	_	-
Ephedra	_	0.5	-	_
Gramineae	2	2	5	
Typha	-	-	_	-
Low-Spine Composi	itae 7	9 <del>×</del>	15	(2)
<u>Artemisia</u>	0.5	2	1*	-
High-Spine Compos		2 3 2	-	-
Cichorieae	2	2	7	-
Sphaeralcea	-	0.5	0.5	-
<u>Eríogonum</u>	-	-	-	-
Onagraceae	-	-	0.5	-
Unknown	0	0	2	0
Unidentifiable	26	25 <del>*</del>	36	(4)
	20	20	00	
Total Pollen Counte	d 215	204	210	10
No. Spike Counted	67	104	167	20
No. Grains/g (est.)	4,351	2,660	1,705	678

The 7% Cichorieae pollen, on the other hand, requires some consideration. This is an insect-carried pollen type produced in low numbers by members of the chicory tribe of the sunflower family (Kapp 1969: 164). Although many of the genera in this tribe occur naturally in North America, many others are introduced from Europe and Eurasia (Correll and Johnston 1979: 1534-1535, 1722-1736). Notable among the introduced genera are dandelion (Taraxacum), chicory (Cichoria), and goatsbeard (Tragopogon), which the Cichorieae pollen grains from the La Vega samples most closely resemble (Wodehouse 1965: 462). The grains are generally well-preserved, contrasting with the high degree of pollen degradation in the sample (36% Unidentifiable). The flattened condition of the Cichorieae grains, however, prevents precise characterization of morphological details and a better identification. The pollen grains of dandelion in particular can be carried some distance by wind currents (Hyde and Adams 1958: 25). Were the Cichorieae pollen grains to originate from introduced taxa, their presence in the La Vega archeological samples would constitute evidence of at least minor modern contamination of the sediments rather than evidence of prehistoric use of native members of the chicory tribe.

Table 5 presents the pollen spectra of three more of the pit features which were found in Locus 19. The first of these, Feature 19b, is another clay-lined pit whose clay lining (sample 242) evidenced severe alteration of its original pollen spectrum (40% Unidentifiable). Pollen of cultivated plants was lacking, and the spectrum in general closely resembles that of sample 191 from the base of the fill of storage bin F-19a1 just discussed (sample 191, Table 4). The fill of Feature 19b (samples 225 and 231) generally resembles the surface sample except for the additional presence of cattail pollen. The unusually low degree of degradation in sample 231 from the fill of the feature (6%) may reflect the introduction of more recent pollen into the sediments as a result of the heavy rodent and insect disturbances noted during excavation (Richard Sullivan, field notes 19 March 1987). No macrobotanical remains were found by Toll (1988) in the flotation samples from Feature 19b.

Pit features 19d1 and 19d2 failed to produce pollen spectra well enough preserved to warrant counting. Their failure to yield macrobotanical remains (Toll 1988) effectively curtails exploration of their prehistoric use(s) from these angles.

Table 6 presents the results of the pollen analysis of samples from three remaining pit features from Locus 19. As shown there, none yielded pollen from cultivated plants, and all closely resemble the surface sample in the dominance of wind-borne Cheno/Am and Low-Spine Compositae pollen

# TABLE 5: POLLEN CONTENT OF SAMPLES FROM FEATURES 19b, 19d1, AND 19d2, SITE LA 9075, LA VEGA, VALENCIA COUNTY, NEW MEXICO

expressed as percentages \* one or more clumps of 3 or more grains seen during count () number of grains counted in pollen-deficient samples

SAMPLE NO.	F-19b, storage bin fill 30cm BS 225	F-19b, storage bin fill 67cm BS 231	F-19b, storage bin, clay liner at base 242	F-19d1, unid.pit, fill at base 651	F-19d1, unid.pit, clay liner at base 650	F-19d2, unid.pit, inferred base 700
Pinaceae	-	2	3	_	(1)	(1)
Picea	-	-	-	-	-	
Pinus	0.5	1	0.5	_	-	
Juniperus/Populus	0.5	2	0.5	(1)	-	_
Quercus	-	_	-	-	-	
<u>Ulmus</u>	-	-	-	-	-	
Alnus	-	***	-	-	-	-
Cheno/Am	64 <del>*</del>	73 <del>*</del>	29*	(1*)	-	(1)
<u>Sarcobatus</u>	-	-	-	-		-
<u>Ephedra</u>	-	-		-		-
Gramineae	2	3	3	-		
<u>Typha</u>	0.5	5	3	-	-	-
Low-Spine Composi	tae 6	3	14	-	-	-
<u>Artemisia</u>	-	-	0.5	-	-	- `
High-Spine Composi	tae 4	0.5	2	-	-	-
Cichorieae	2	-	6	-	-	-
<u>Sphaeralcea</u>	-	5	1			-
Eriogonum	0.5	***	-	-	-	-
Onagraceae	-	-		-	-	-
Unknown	0	0	0	0	0	0
Unidentifiable	22	6	40	(3)	0	(1)
Total Pollen Counte	d 228	268	204	5	1	3
No. Spike Counted	60	18	101	16	22	20
No. Grains/g (est.)	5,153	20,189	2,739	424	62	203

# TABLE 6: POLLEN CONTENT OF SAMPLES FROM FEATURES 19f, 19g, AND 19h, SITE LA 9075, LA VEGA, VALENCIA COUNTY, NEW MEXICO expressed as percentages \* one or more clumps of 3 or more grains seen during count

SAMPLE NO.	F-19f, basin, W1/2,fill 681	F-19f, basin, fill at base 678	F-19g, burned pit, darkest fill 717	F-19h, basin, darkest fill 755	F-19h, basin, fill at base 725
	¥¥1			X X	
Pinaceae	0.5	-	1	0.5	3
<u>Picea</u>	-	-	_	_	1
Pinus		-	4	1	5
Juniperus/Populus	-	0.5	1	0.5	5 5
Quercus		-			1
<u>Ulmus</u>	-	-	0.5	-	1
Alnus	-	-	-	-	-
Chanallan	COX	708		704	40.4
Cheno/Am	68 <b>*</b>	72*	76 <del>*</del>	79 <del>*</del>	49 <del>*</del>
<u>Sarcobatus</u>		-	I		0.5
Ephedra Constants	-	-	-	-	0.5
Gramineae	1	0.5	0.5	2	4
Typha	5	2	2 2 3	1	0.5
Low-Spine Composit		4	2	4	9 <del>×</del>
Artemisia	0.5	-	3	0.5	-
High-Spine Composit	ae 1	2	1	0.5	2
Cichorieae	1	3	1	0.5	0.5
<u>Sphaeralcea</u>		-	-	0.5	-
<u>Eriogonum</u>	-	-	-	-	0.5
Onagraceae	-	-	-	-	-
Unknown	0	0	0	0	0
Unidentifiable	21*	17*	12	g <del>×</del>	19
onnuentinable	217	17.5	12	9	19
Total Pollen Counted	227	207	238	214	236
No. Spike Counted	14	31	44	21	43
No. Grains/g (est.)	21,987	9,055	7,335	13,818	7,442

types. Wind-borne cattail pollen grains are also present in all of these samples, as are primarily insect-borne Cichorieae grains. Degradation is relatively low (9% to 21% Unidentifiables) which, when compared with the degradation seen in clay linings of storage pits, suggests that the fill of these features is either more recent or more disturbed by insect and rodent activity. No macrobotanical remains were found by Toll (1988) from any of these features, effectively curtailing exploration of their prehistoric use(s) from these angles.

### SUMMARY

The pollen analysis of these 18 archeological samples from various La Vega pit features failed to yield pollen evidence of cultivated plants, or to provide objective evidence for prehistoric use(s) of the features involving non-cultivated plants. Instead, most features of the archeological pollen spectra resemble those of the modern surface sample. Active biological degradation of pollen grains is responsible for the up to 40% Unidentifiables, and the lack of preserved pollen spectra mirrors the failure of the flotation samples to yield charred seeds other than those of Russian thistle (<u>Salsola kali</u>), a 19th Century introduction (Toll 1988).

# REFERENCES CITED

Barkley, Fred A.

1934 The Statistical Theory of Pollen Analysis. Ecology (13) 3: 283-289.

Benninghoff, W.S.

1962 Calculation of Pollen and Spore Density in Sediments by Addition of Exotic Pollen in Known Quantities. <u>Pollen et Spores</u> (4): 332–333.

Correll, D.S. and M.C. Johnston

1979 <u>Manual of the Vascular Plants of Texas</u>. The University of Texas at Dallas.

Cushing, Edward J.

1967 Evidence for Differential Pollen Preservation in Late Quaternary Sediments in Minnesota. <u>Review of Palaeobotany and Palynology</u> (4): . 87-101.

Hall, Stephen A.

1981 Deteriorated Pollen Grains and the Interpretation of Quaternary Pollen Diagrams. <u>Review of Palaeobotany and Palynology</u> (32): 193– 206.

Holloway, Richard G.

1981 Preservation and Experimental Diagenesis of the Pollen Exine. Unpublished PhD dissertation, Texas A&M University. College Station.

Hyde, H.A. and K.F. Adams

1958 An Atlas of Airborne Pollen Grains. MacMillan and Co., Ltd.

Kapp, Ronald O.

1969 How to Know Pollen and Spores. Wm. C. Brown Co.

Maher, Louis J., Jr.

1981 Statistics for Microfossil Concentration Measurements Employing Samples Spiked with Marker Grains. <u>Review of Palaeobotany and</u> <u>Palynology</u> (32): 153–191.

Martín, Paul S.

1963 The Last 10,000 Years. University of Arizona Press. Tucson.

Ruhl, Donna L.

1986 Extraction and Thermal Alteration of Pollen Embedded in Clay. <u>Ceramic Notes</u> No. 3 (Prudence M. Rice, ed.). Ceramic Technology Laboratory, Florida State Museum. Gainesville.

Toll, Mollie S.


1988 Flotation from La Vega (LA 9075), a Large Multicomponent Site South of Grants, New Mexico. Castetter Laboratory for Ethnobotanical Studies <u>Technical Series</u> No. 220. University of New Mexico. Albuquerque.


Wodehouse, R.P.

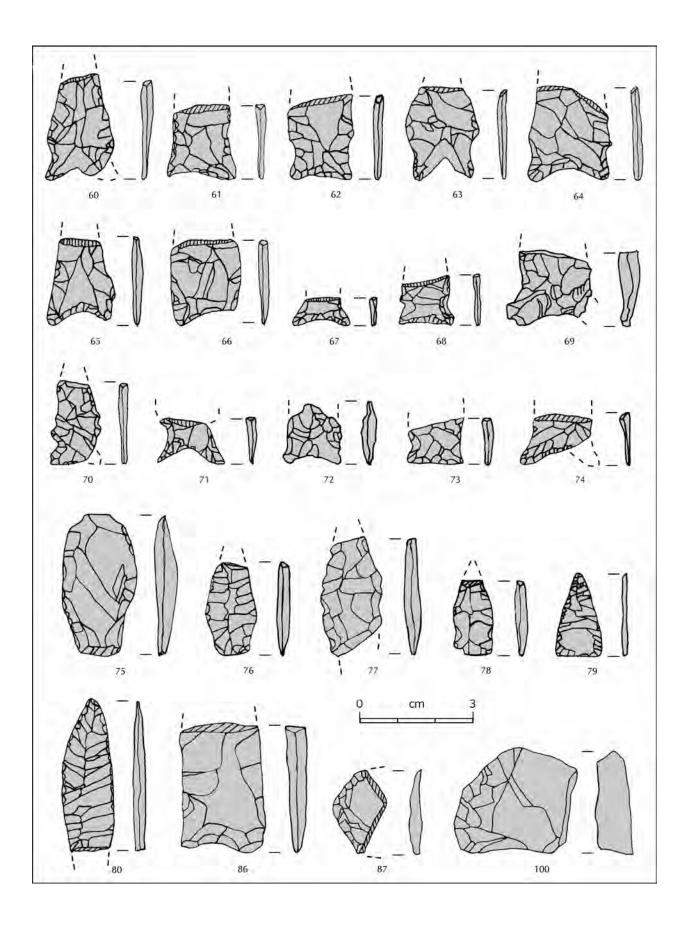
1965 <u>Pollen Grains: Their Structure, Identification and Significance in</u> <u>Science and Medicine</u>. Facsimile of the edition of 1935. Hafner Publishing Company.

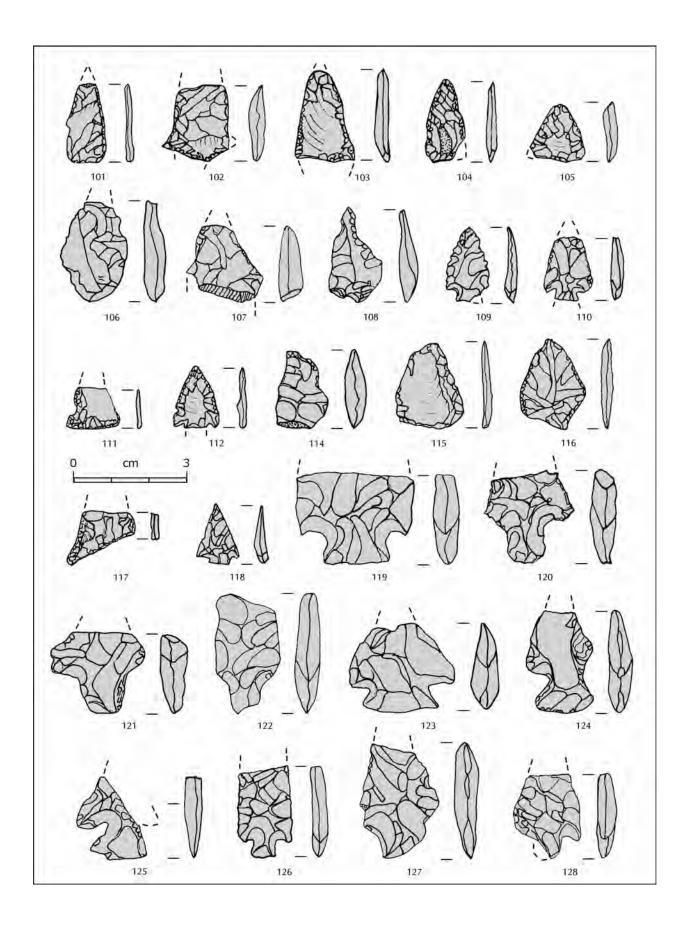
### **APPENDIX 4**

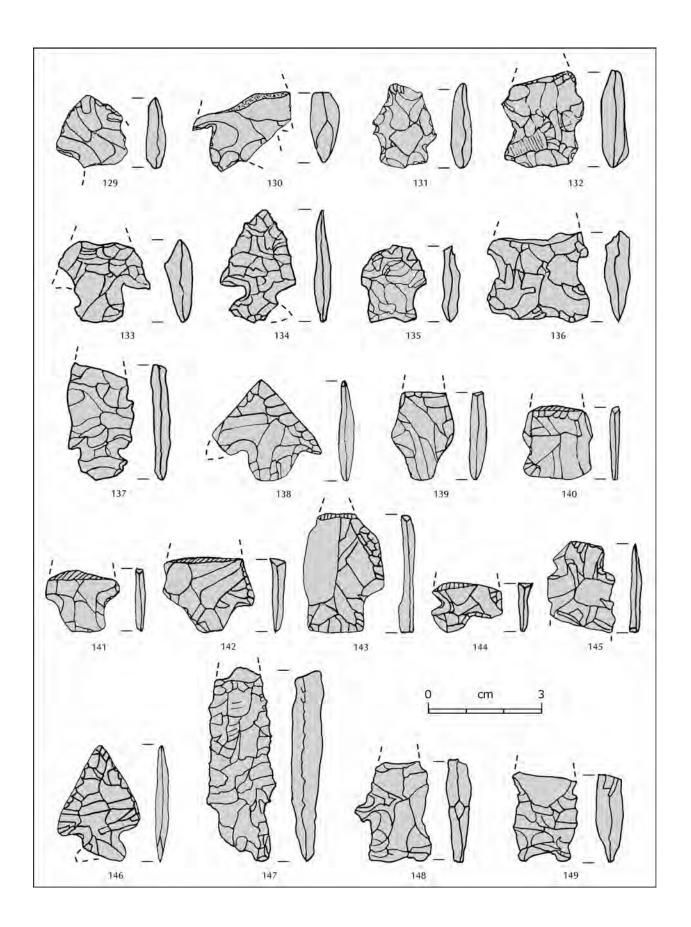
# ARTIFACT ILLUSTRATIONS

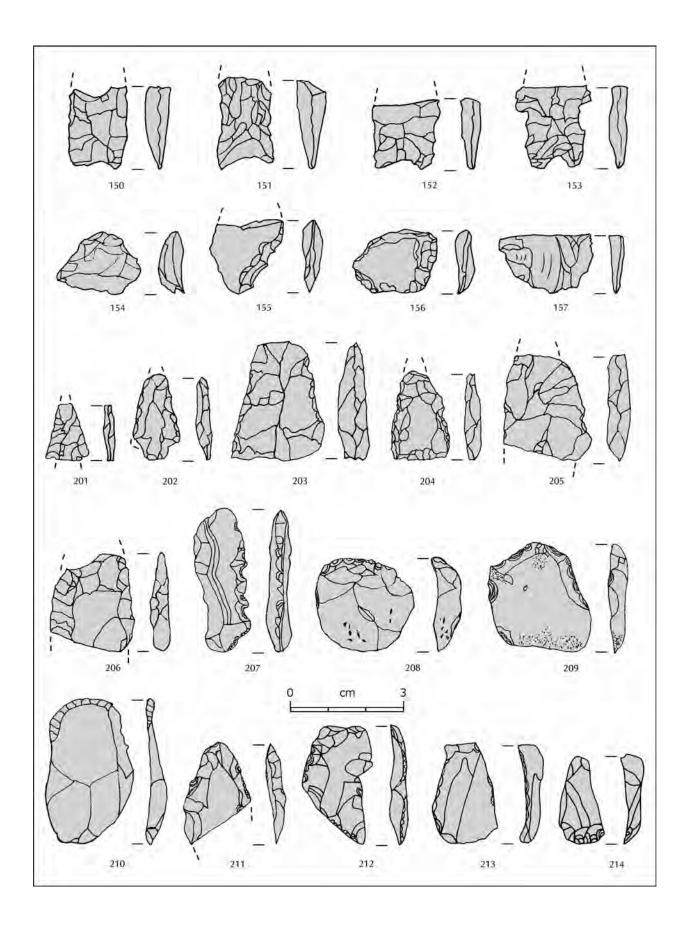


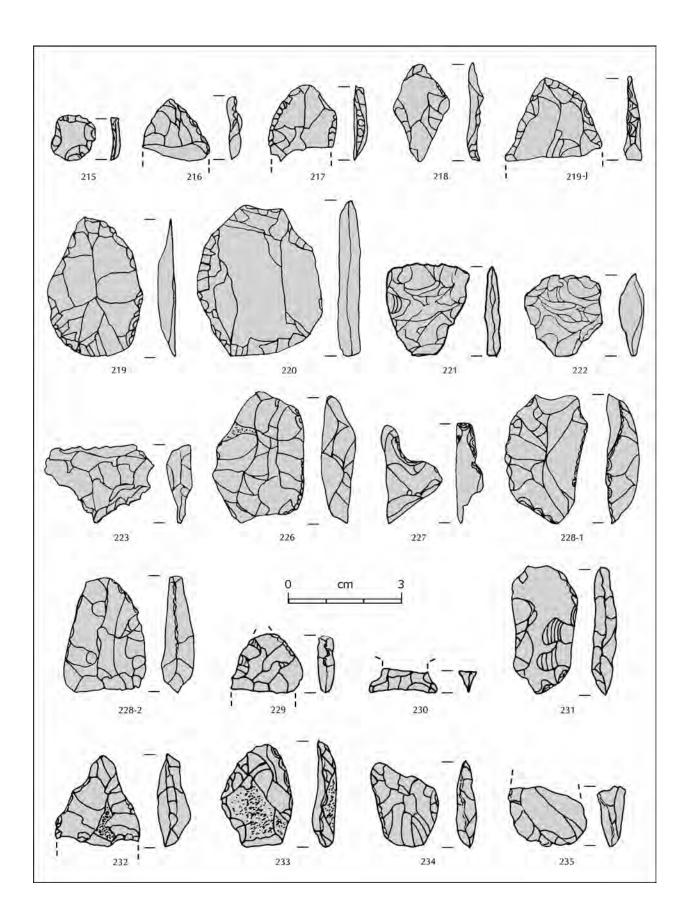


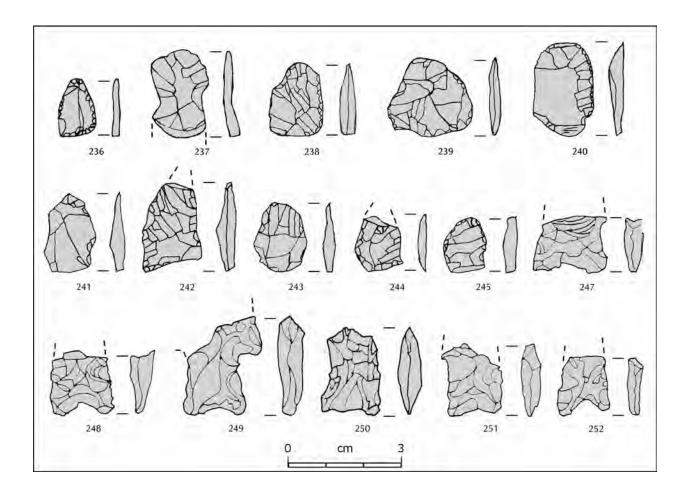












### **APPENDIX 5**

## **RADIOCARBON DATES**

The University of Arizona College of Arts & Sciences Faculty of Science Department of Physics Buildina #81 Tucson, Arizona 85721 (602) 621-6820 April 6, 1989 Dr. Jeffrey L. Boyer, Museum of New Mexico, Laboratory of Anthropology, P 0 Box 2087, Santa Fe, NM 87504-2087 Dear Dr. Boyer, Results on C-14 dating of your samples by accelerator mass spectrometry are given below: Date no. <u>Sample</u> Fraction of C-14 age, BP modern C-14 760<u>+</u>50\ M 0.9097+0.0058 AA-3631 FS-13-14 AA-3632 FS-55 0.9105+0.0056 753+50) 8,830±70 6880 BC F 31 0.3332+0.0030 AA-3633 FS-216 Fra 1914 - AA-3634 FS-195 0.4390+0.0033 6,615+60 4665 BC 142 The first two samples can be calibrated using the tree-ring L I not fide calibration to give an absolute age. The values calculated are: hij at -700 - 1400 BC AA-3631 1228-1277 AD (1σ) FS13-14 1170-1290 AD (2s) 1236-1278 AD (1s) AA-3632 FS55 1189-1289 AD (2m) The intervals quoted are 1 $\sigma$  (68%) and 2 $\sigma$  (95%) confidence intervals. I enclose an invoice for \$1,600 for these measurements. If you have any questions, please call (602) 621-6816. Yours sincerely hmstly 9 Dr. A. D. Jull